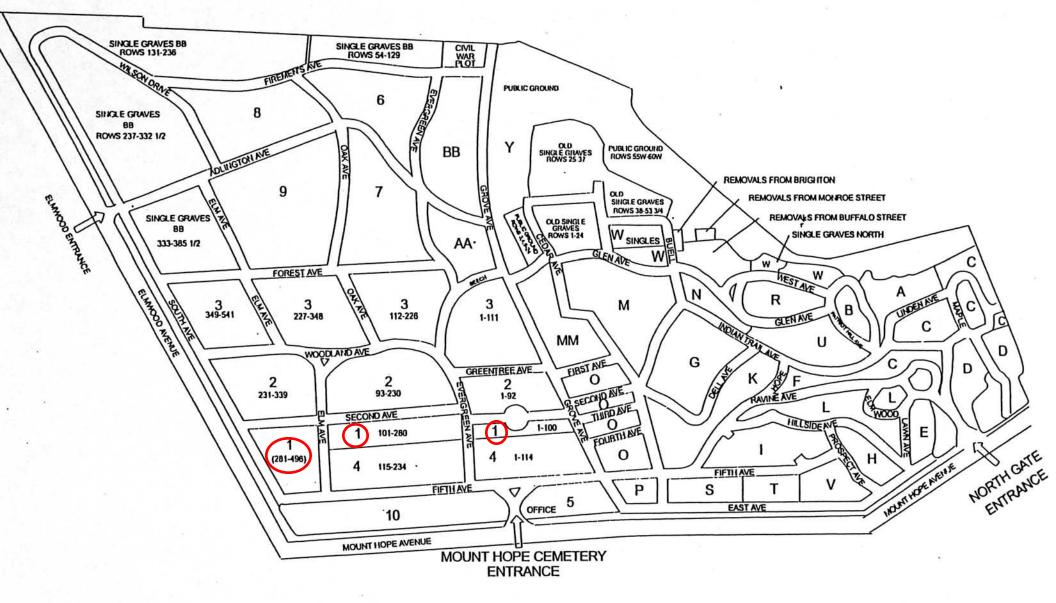

MOUNT HOPE CEMETERY 1133 Mount Hope Avenue Rochester, New York 14620



The Friends of Mount Hope Cemelery Frank Gillespie, September 1999



© 2009 Mount Hope Cemetery. Published with permission.

Range 1

Mount Hope Cemetery

Lots 1-100

SECOND AVENUE 38 31 100 93 60 55 37 32 98 95 66 63 59 56 36 33 90 87 82 79 74 71 52 49 35 34 GROVE AVENUE **EVERGREEN AVENUE** (RANCE A) : **FIFTH AVENUE** RANGE 1

© 2009 Mount Hope Cemetery. Published with permission.

Frank Gillesple August 1999 The Friends of Mount Hope Cemetery

RANGE 1

Lots 1-100

SECOND AVENUE SIDE

Stones beginning at Second Avenue and Grove going North on Second

LOT	PART	SURNAME
100	All	Stewart Monument
93	S 1/2	Howard Monument
93	N 1/2	Janes Monument
92	SW 1/4	Hopper
92	N 1/2	Bee
85	All	Straub Monument
84	W 1/2	Gucker Monument
77	All	Post Monument
76	S 1/2	Newman
76	N 1/2	Cline
69	N 1/2	Kedzie
68	All	Levet
62	W pt	Tefft Monument
60	All	Green
55	All	Burger
54	All	Meyers Monument
47	All	Phelan Monument
46	All	Schuyler
39	All	Leavenworth
38	All	Donaldson Monument
31	All	Dawson
30	All	Chapman
22	All	Church
15	All ,	Tomlin
14	W 1/2	Gordiner
7	All	Hale Monument
5 & 6	All	Corning Monument

Frank Gillespie rev June 2002 The Friends of Mount Hope Cemetery

EVERGREEN AVENUE SIDE

Beginning at Second Avenue going east on Evergreen

LOT PART SURNAME

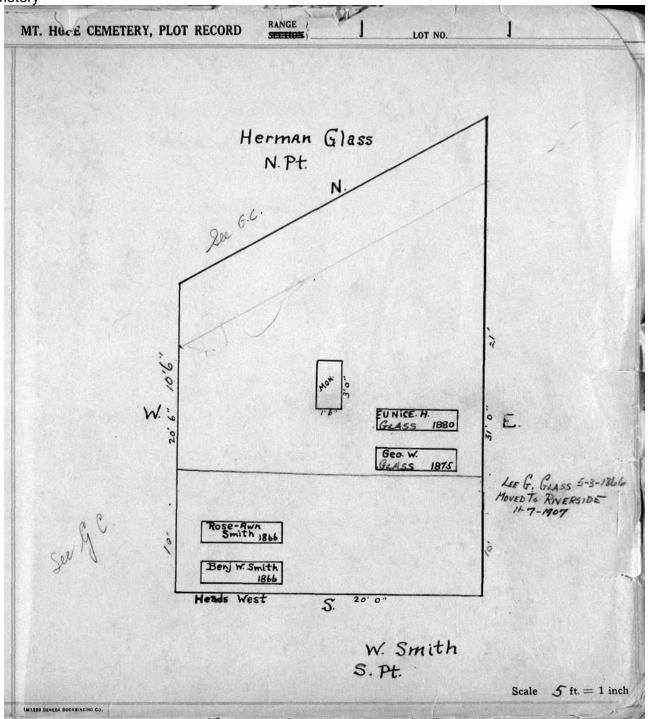
- 100 All S. Stewart monument
- 99 S 1/2 B. Sames monument
- 98 S 1/2 Wimble
- 97 S 1/2 Brininstool (1/4 marker divides the two sections)

GROVE AVENUE SIDE

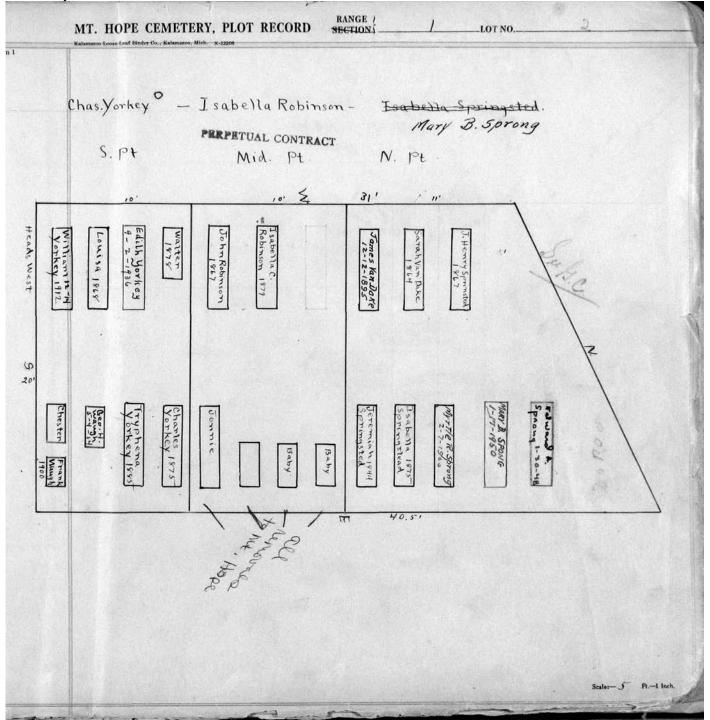
Begin	ining at	Second Avenue
going	east	
LOT	PART	SURNAME
5&6	All	Corning monument

		••••••••••••••••••••••••••••••••••••••
1	N pt	Glass monument
0	NI	I On demonstrand

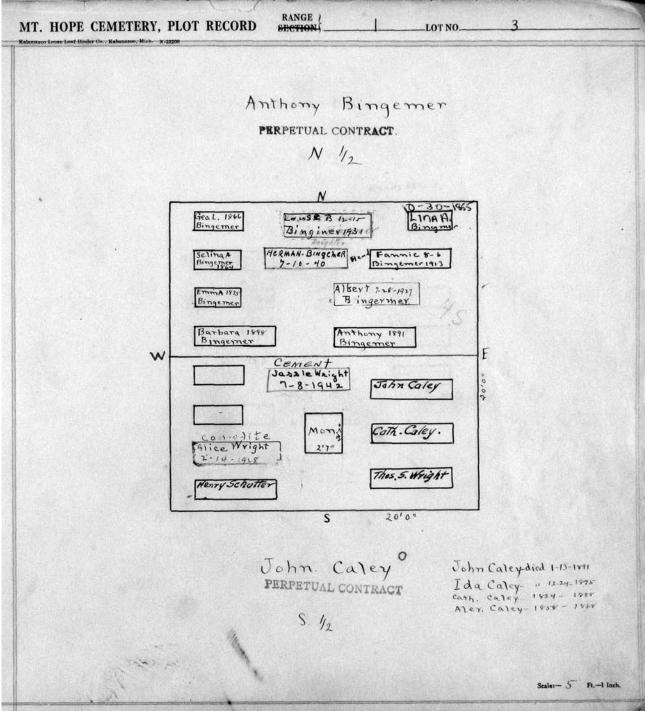
2 N pt J. Springstead (4/1 post marker)



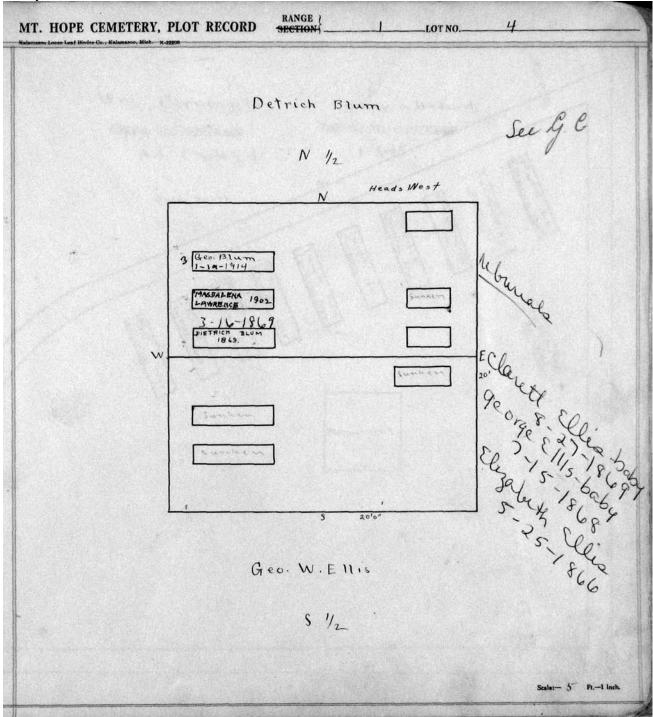
© 2009 Mount Hope Cemetery. Published with permission.



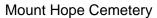
© 2009 Mount Hope Cemetery. Published with permission.

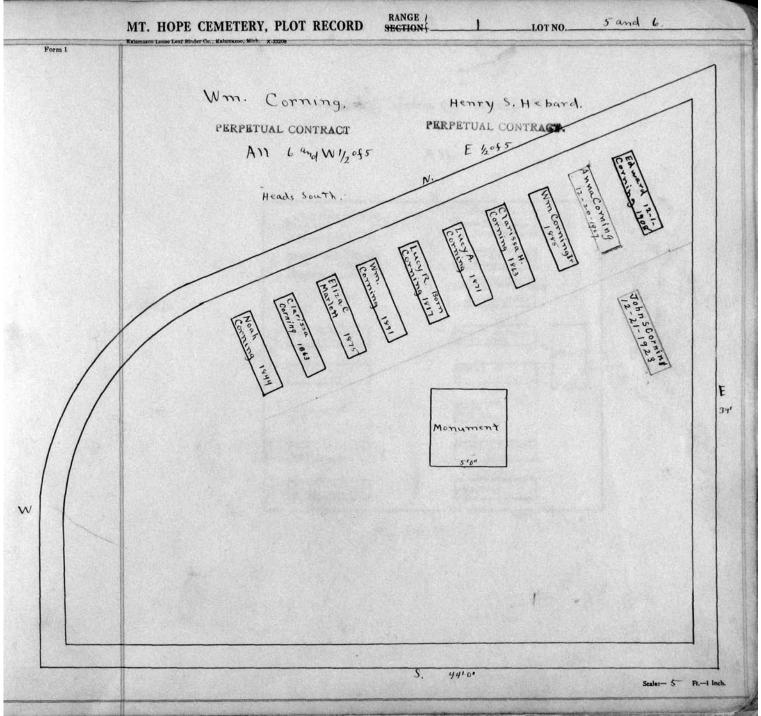


© 2009 Mount Hope Cemetery. Published with permission.

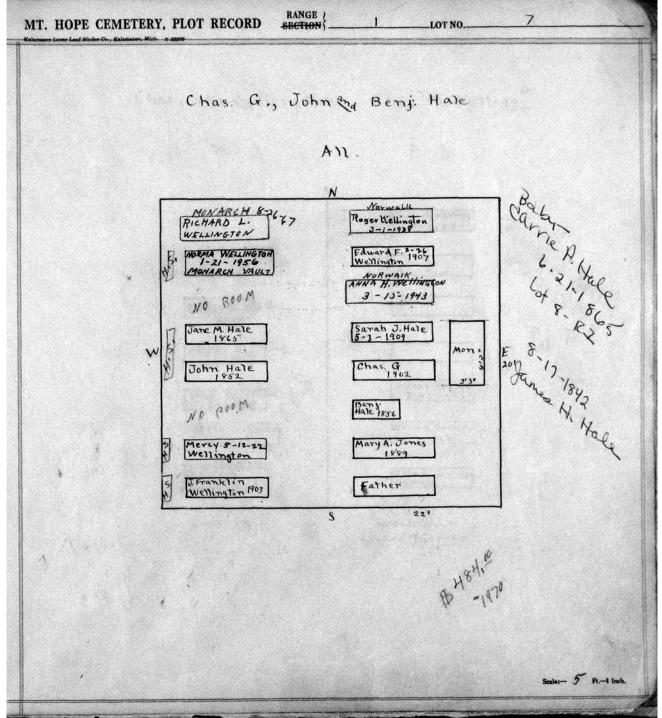


© 2009 Mount Hope Cemetery. Published with permission.

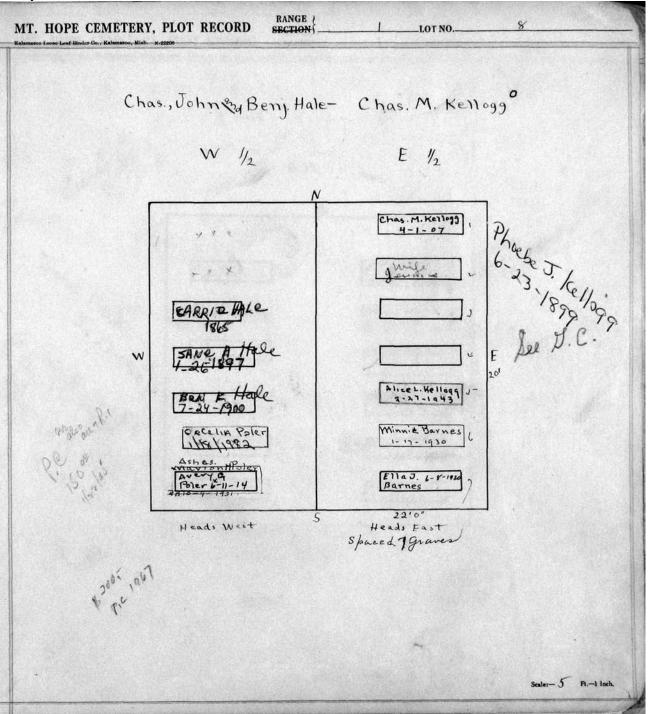




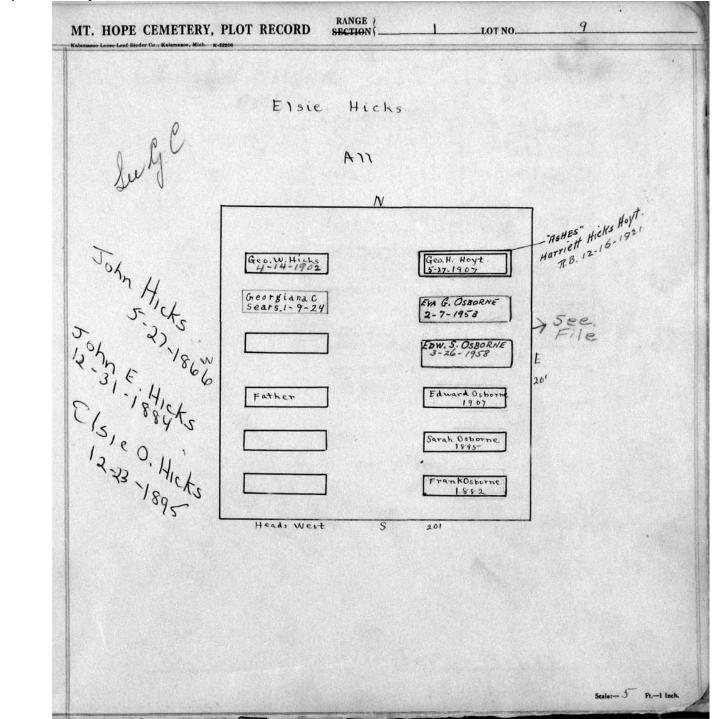
© 2009 Mount Hope Cemetery. Published with permission.



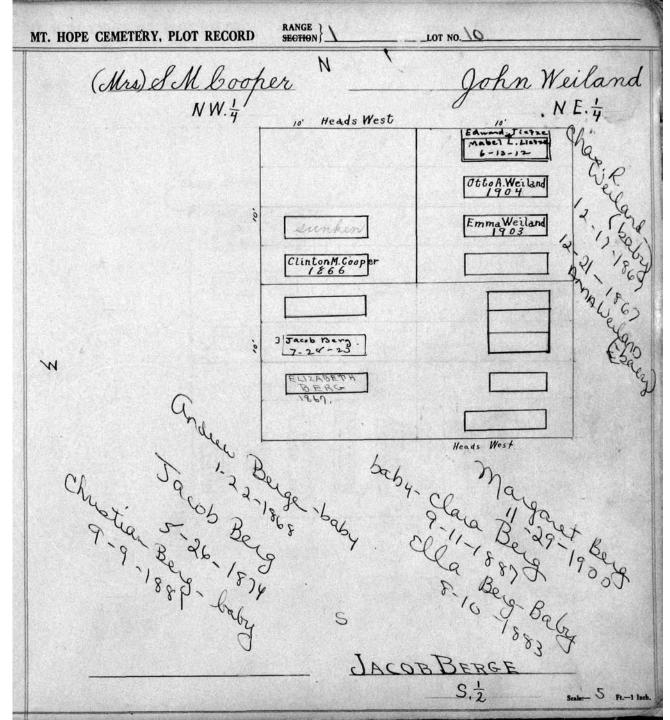
© 2009 Mount Hope Cemetery. Published with permission.



© 2009 Mount Hope Cemetery. Published with permission.

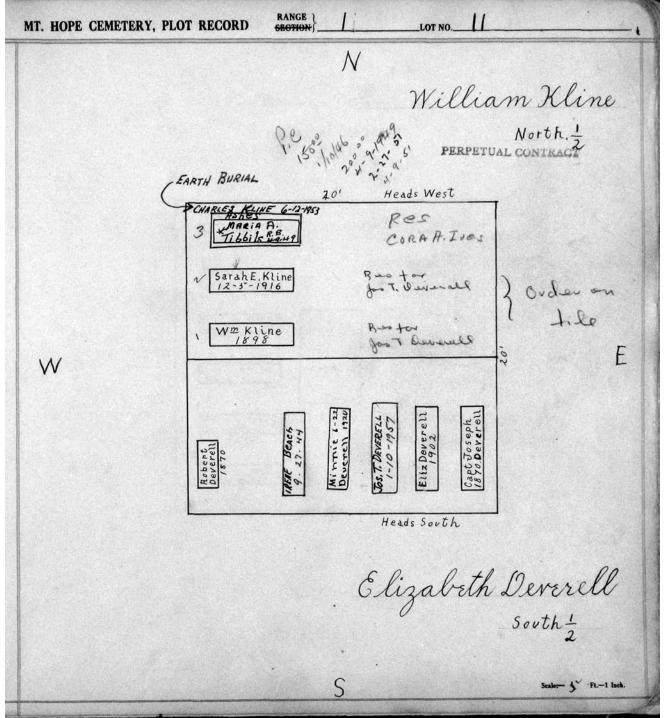


© 2009 Mount Hope Cemetery. Published with permission.

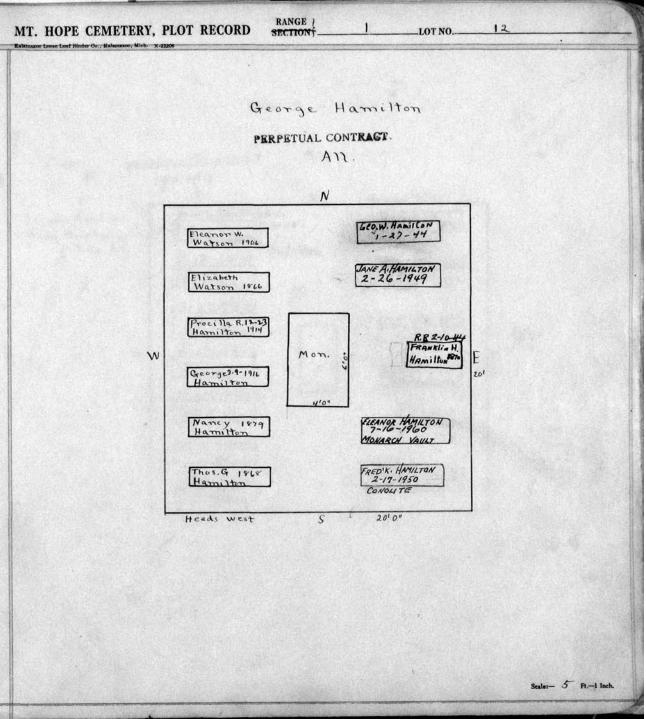


© 2009 Mount Hope Cemetery. Published with permission.

Mount Hope Cemetery

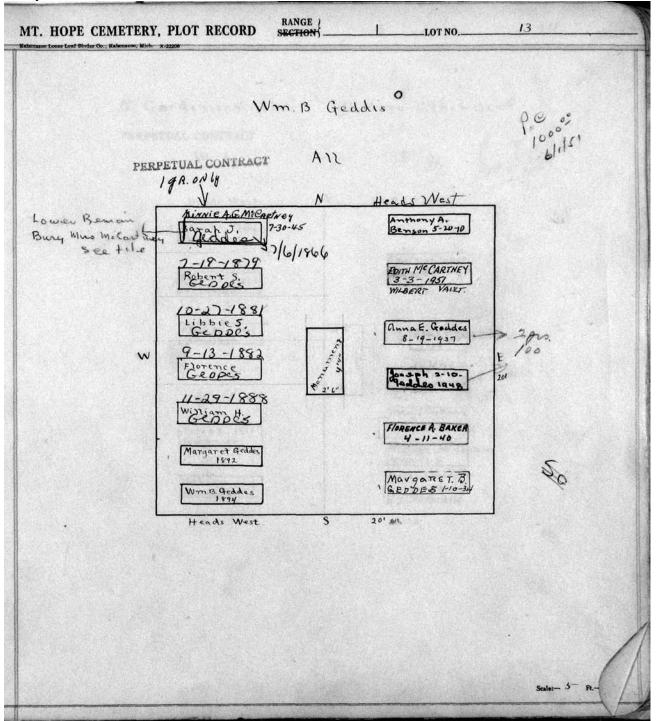


© 2009 Mount Hope Cemetery. Published with permission.

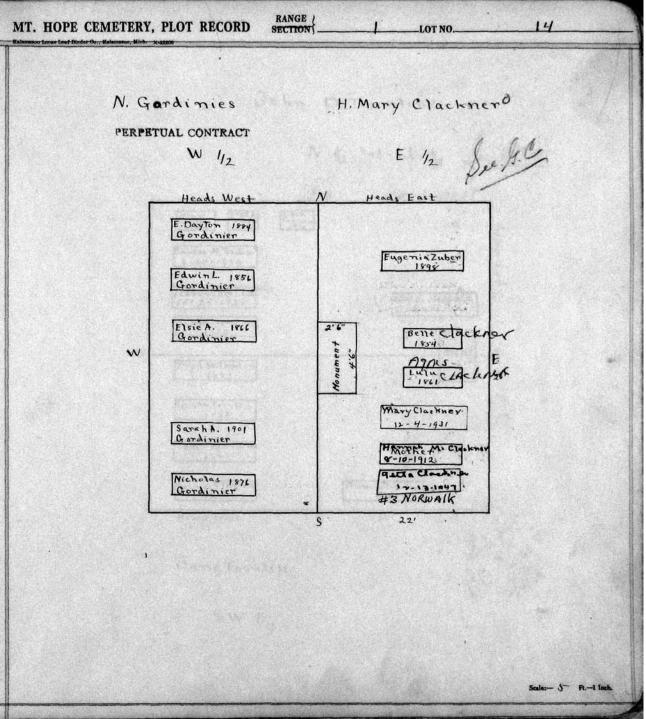


© 2009 Mount Hope Cemetery. Published with permission.

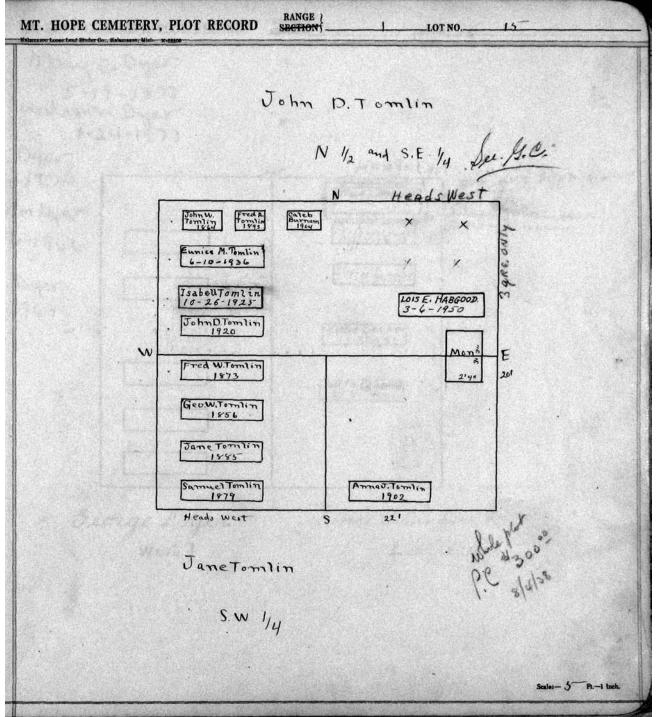
```
Range 1
```



© 2009 Mount Hope Cemetery. Published with permission.



© 2009 Mount Hope Cemetery. Published with permission.



© 2009 Mount Hope Cemetery. Published with permission.

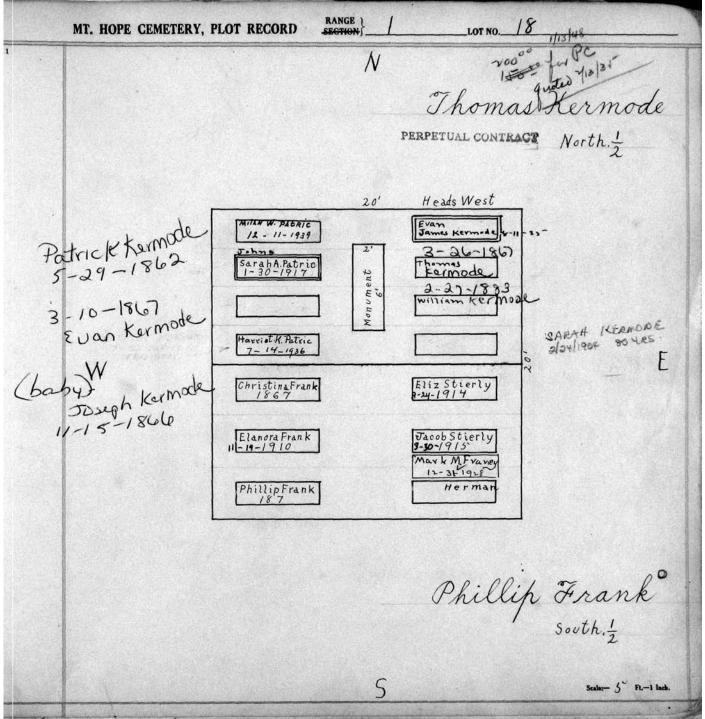
RANGE] 10T NO. 16 MT. HOPE CEMETERY, PLOT RECORD Form 1 Mary E. Dyer 5-19-1873 Unknown Dyer 1-24-1879 1 N 9eorge Dyer 3-28-1870 J.Franklin Dyer 7-16-1866 9eorge E. Dyer 9-3-1904 Hends East DUG XXX DEEP 2-28-55 STELLA CAMBURN Elmer J. Camb TRB 5-22-18 Mer W Camburn 3 E HATTIC CAN BORN 1-27-42 4 W Jose Ph CAMBUAN 2 - 2 - 42 George Dyer 5 West. 1/2 Elmer J. Camburn E1/2-16-R-1 · 10-15 Scale- 5 Ft.-1 Inch.

© 2009 Mount Hope Cemetery. Published with permission.

Mount Hope Cemetery

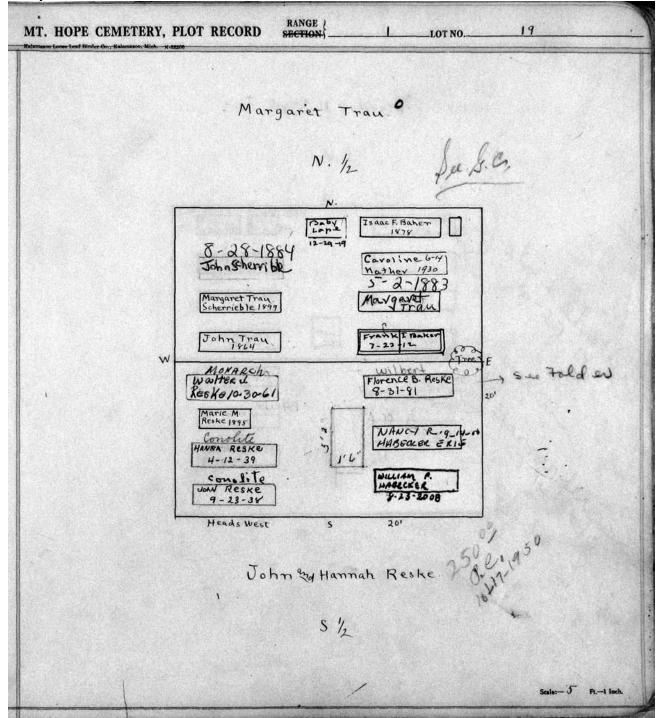
RANGE) LOT NO._ 17 MT. HOPE CEMETERY, PLOT RECORD N George R Griffin North. 1/2 Charles Suffin 9-26-1896 Marin Griffin 8-19-1866 Heads West 20' MaryA Griffing Chas Benton Walter Griffin A/THA-M- BENTON 5-31-40 7-14-1866 (Daby) JaskGriffing Stearno Mary E Griffing W.111e Townsend 4-20-1872 E Gilbert. 1866 Townsend 878 ert G John Townsend 1869 Rachel.1878 Townsend Gilbert G. Townsend South.1/2 S Scale:- 5 Ft.-1 Inch.

© 2009 Mount Hope Cemetery. Published with permission.

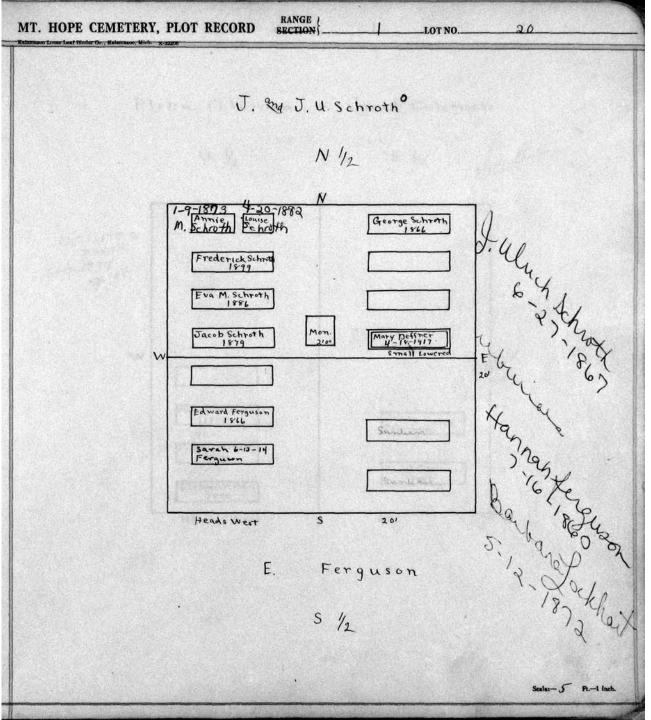


© 2009 Mount Hope Cemetery. Published with permission.

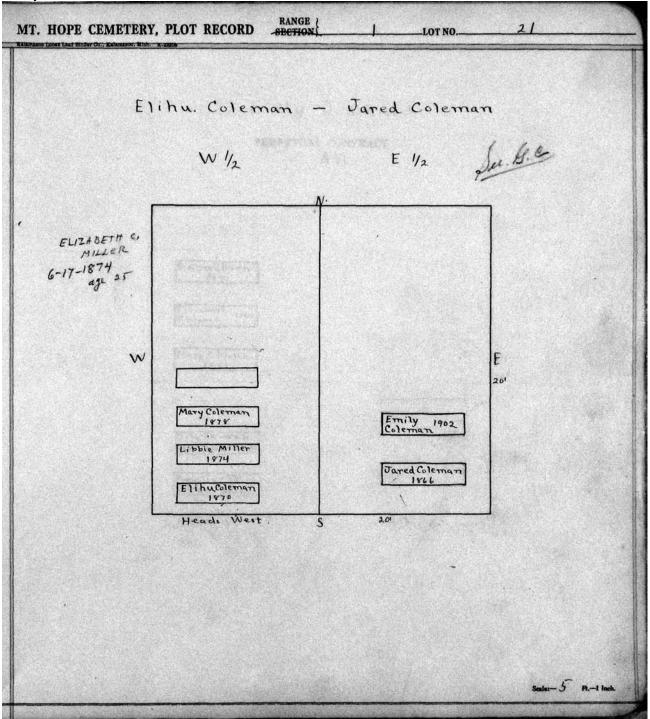
Mount Hope Cemetery



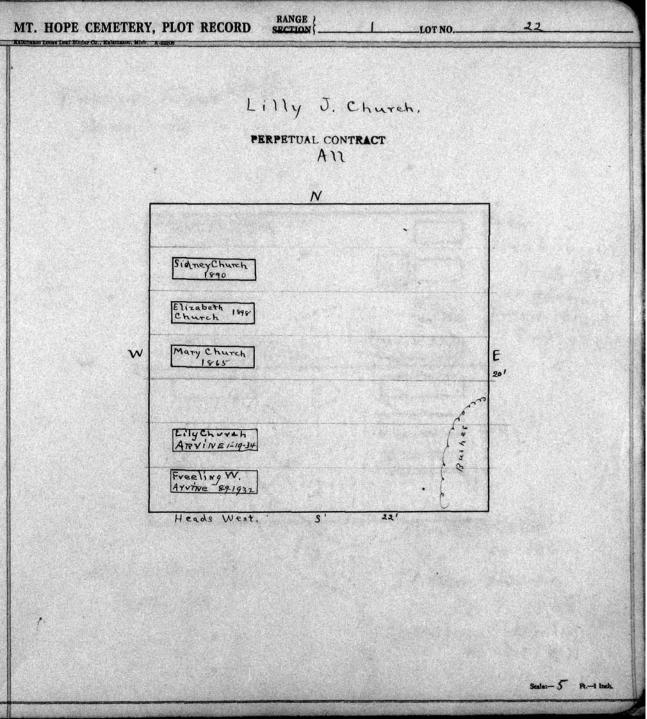
© 2009 Mount Hope Cemetery. Published with permission.



© 2009 Mount Hope Cemetery. Published with permission.

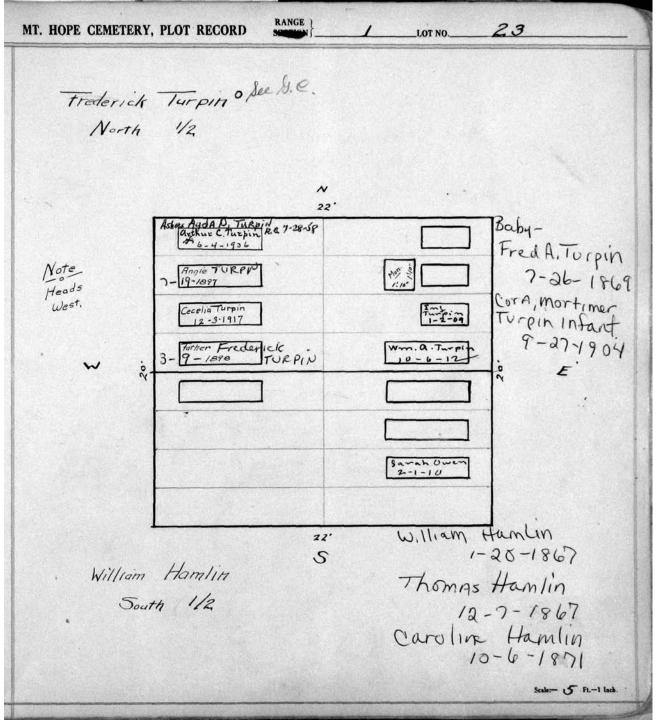


© 2009 Mount Hope Cemetery. Published with permission.



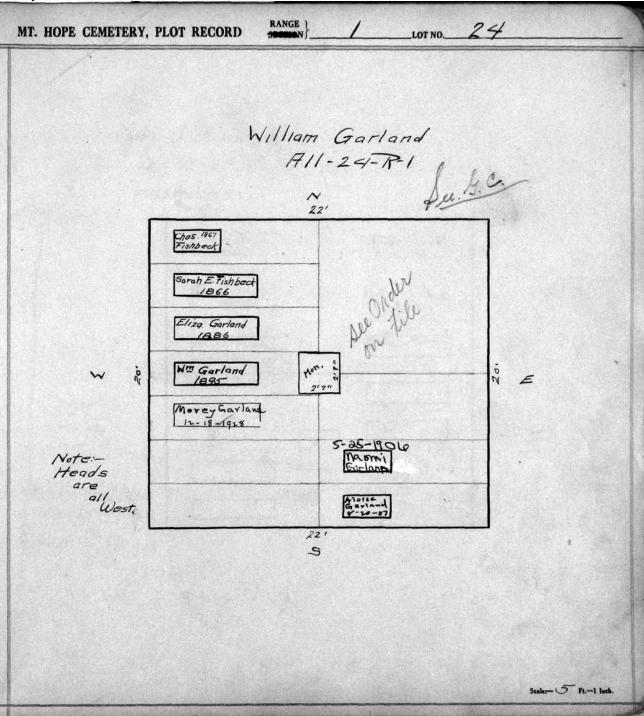
© 2009 Mount Hope Cemetery. Published with permission.

Range 1



© 2009 Mount Hope Cemetery. Published with permission.

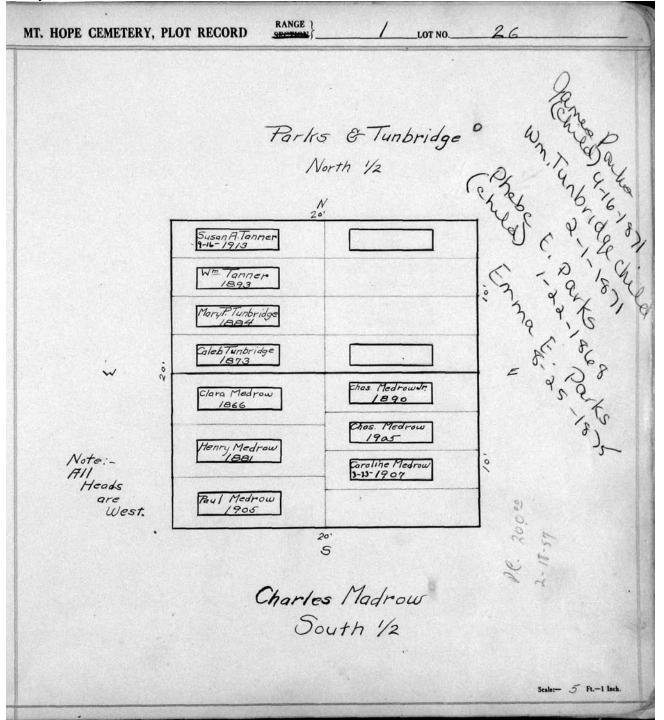
Mount Hope Cemetery



© 2009 Mount Hope Cemetery. Published with permission.

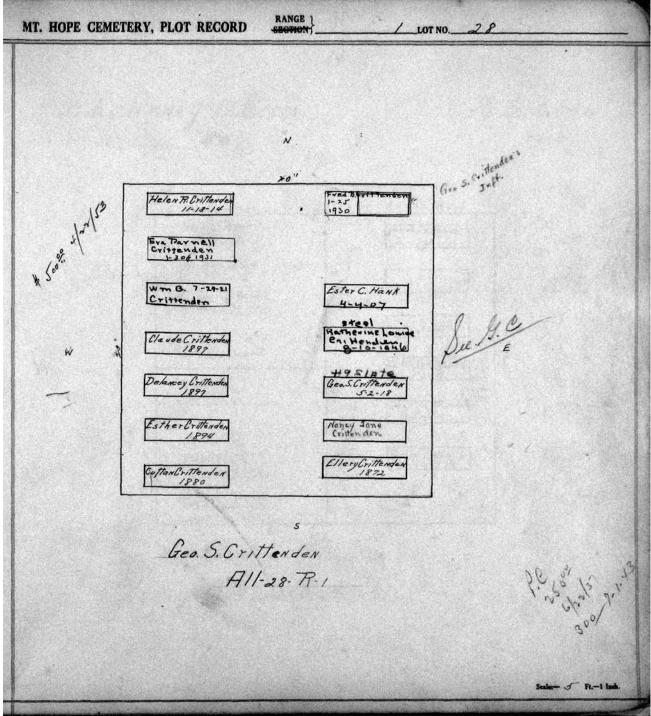
RANGE | LOT NO. 25 MT. HOPE CEMETERY, PLOT RECORD Mary J Bundy Art avit & Gillia N. 1/2-25-R-1 PERPETUAL CONTRACT N 20' S. Jennie Bundy 1-29-1919 Addie Bundy 6-15-1926 Marry J. Bundy 1886 HartwellEBundy 0 7-11-1927 Betsey Hodges Barna B. Bundy 1866 E W 20 Note George P.Hess Heads are West. 105: 10 The S.E. 0 Phoebe A. Hess 10-15-1902 Erra P. Hess 1-28-1906 William H. Hess child 20' Ezro P. Hess D 5.1/2-25R-1 7-7-1890 Scale:- 5 Ft.-1 Inch.

© 2009 Mount Hope Cemetery. Published with permission.



© 2009 Mount Hope Cemetery. Published with permission.

© 2009 Mount Hope Cemetery. Published with permission.

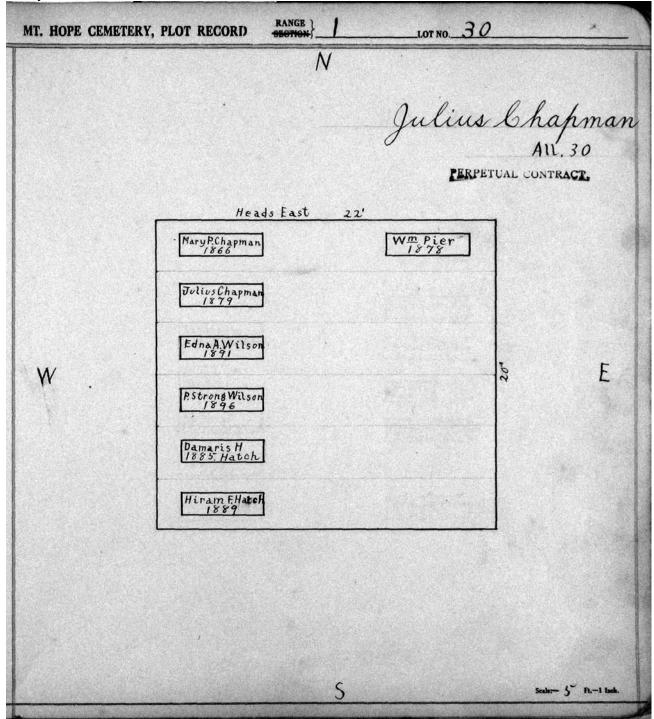


© 2009 Mount Hope Cemetery. Published with permission.

Mount Hope Cemetery

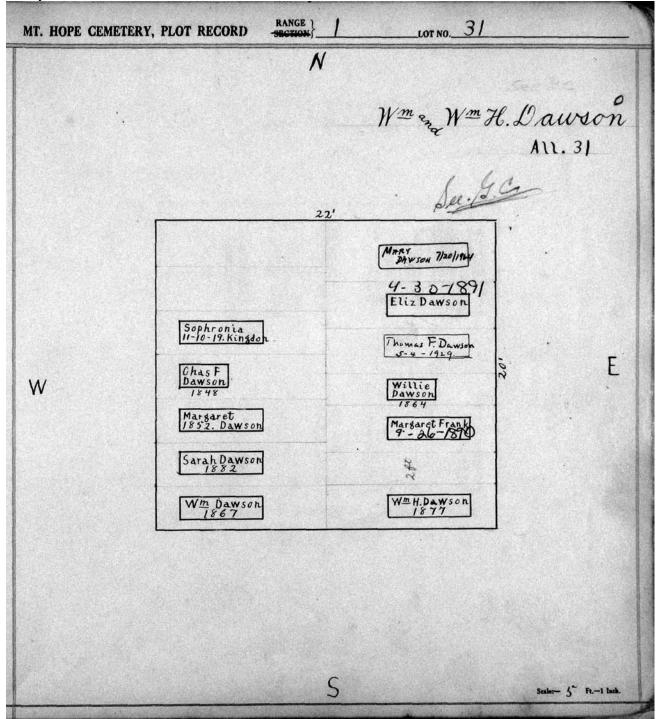
RANGE) LOT NO. 29 MT. HOPE CEMETERY, PLOT RECORD N Chauncey D. Cover H.C. Rose East 1/2 1 ES X 12 1 Poso Heads West Heads west . 22' Velda Cover 1887 Movace Rose -14-11 Gorden Over SophroniaG Cover 18-1930 2 Chas E. Rose Channecy D Cover 2-19-23 E W N.Adrien Wood 1906 ROBERTA MORSE 11-19-1963 Nellie R.wood 3-9-13 Sula John Z. Wood 11-7-1919 Cornelia R Ganiard 5-10-10 GeoIGaniard 10-16-1930 George 9. Ganiard sw 4 5 Scale:- 5 FL-1 Inch.

© 2009 Mount Hope Cemetery. Published with permission.

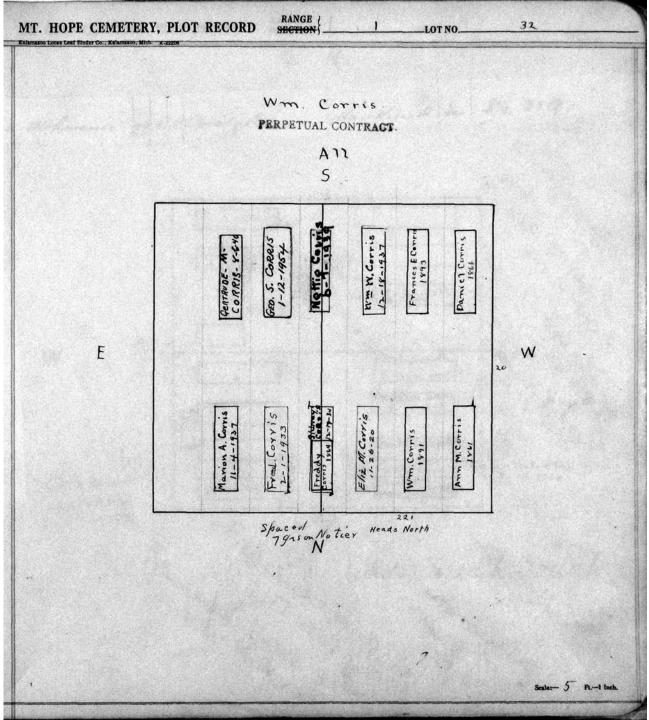


© 2009 Mount Hope Cemetery. Published with permission.

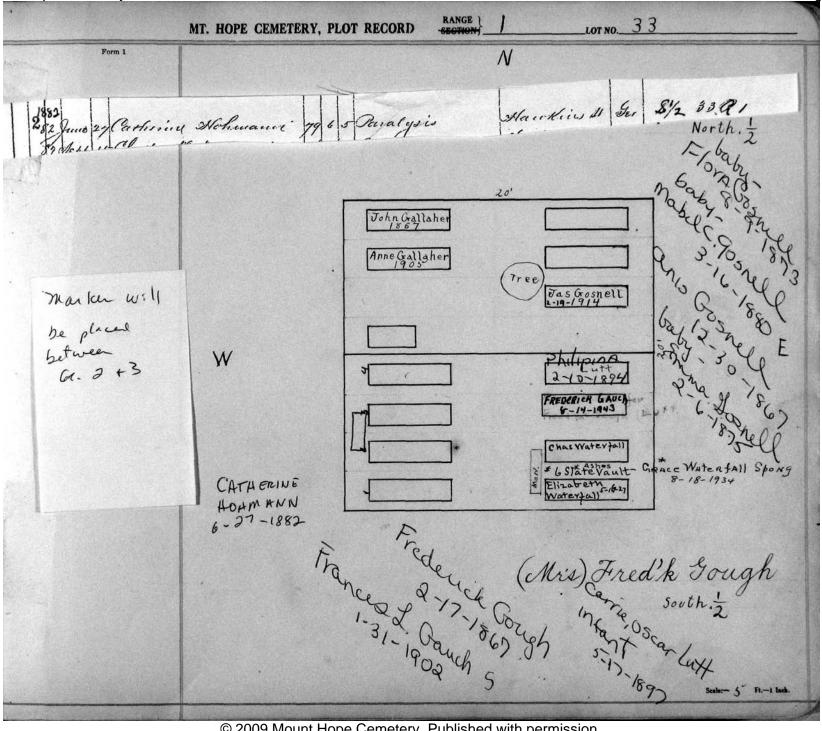
Mount Hope Cemetery




© 2009 Mount Hope Cemetery. Published with permission.



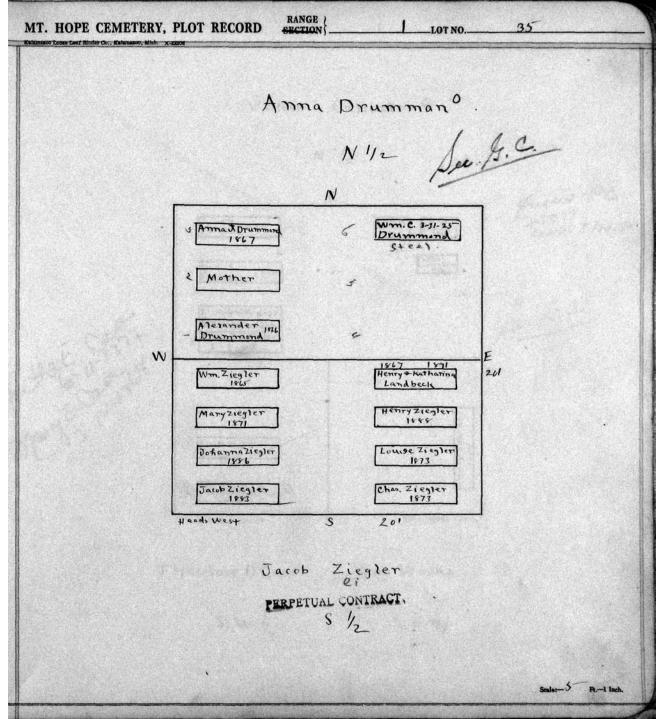
© 2009 Mount Hope Cemetery. Published with permission.



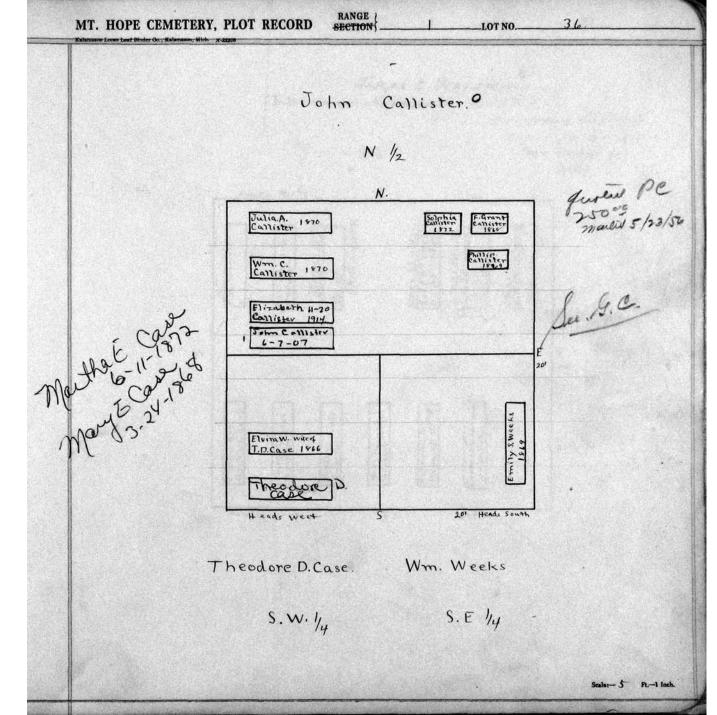
© 2009 Mount Hope Cemetery. Published with permission.



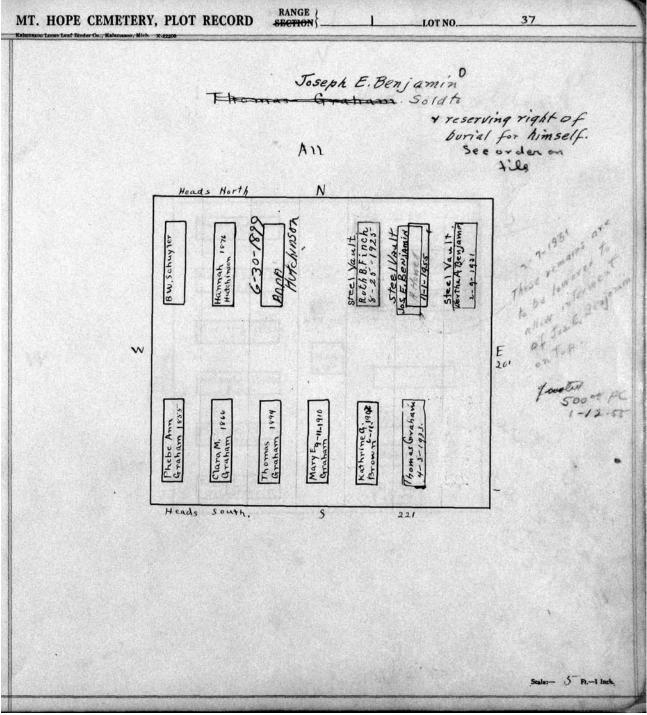
© 2009 Mount Hope Cemetery. Published with permission.



© 2009 Mount Hope Cemetery. Published with permission.

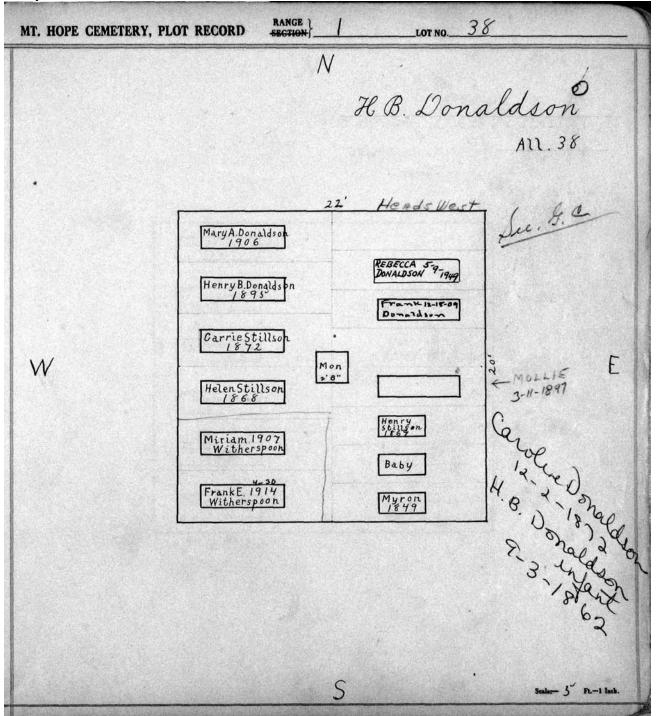


© 2009 Mount Hope Cemetery. Published with permission.



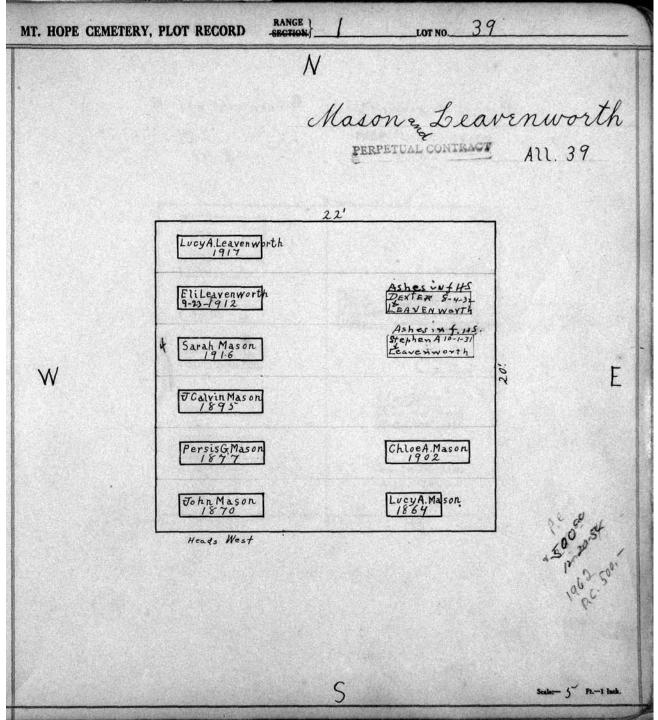
© 2009 Mount Hope Cemetery. Published with permission.

Mount Hope Cemetery

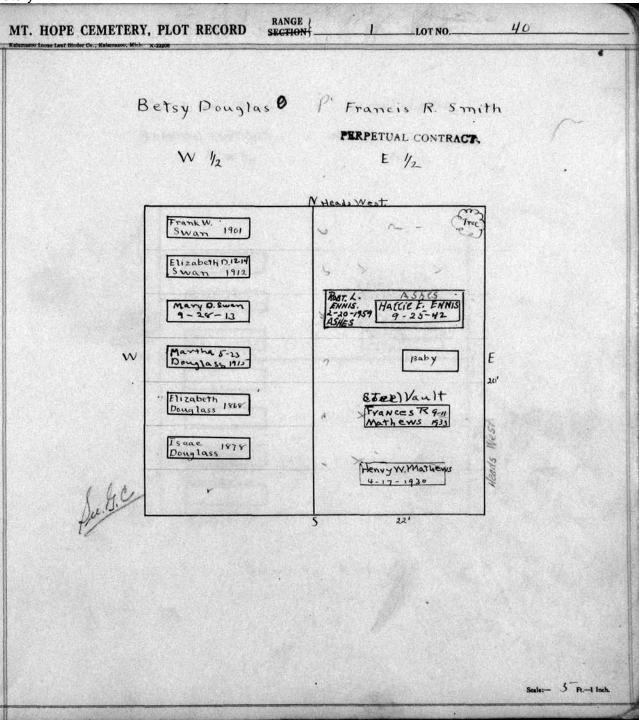


© 2009 Mount Hope Cemetery. Published with permission.

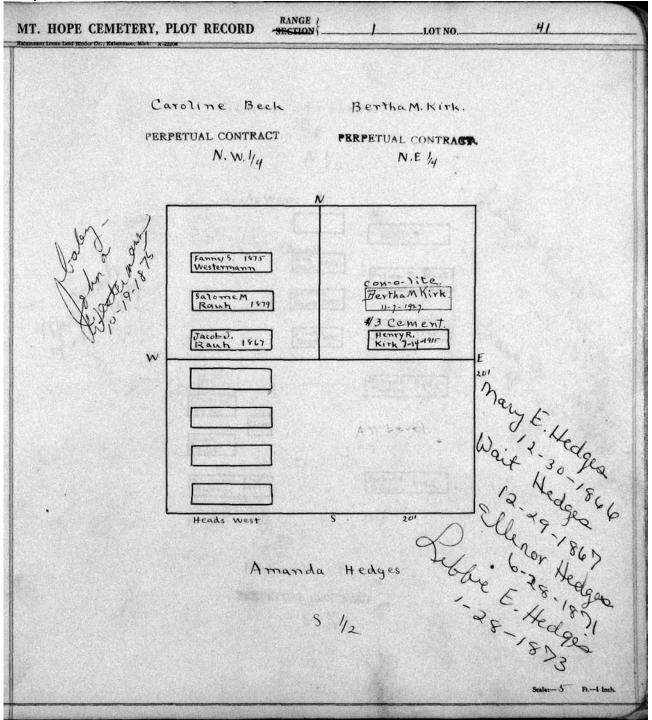
Mount Hope Cemetery



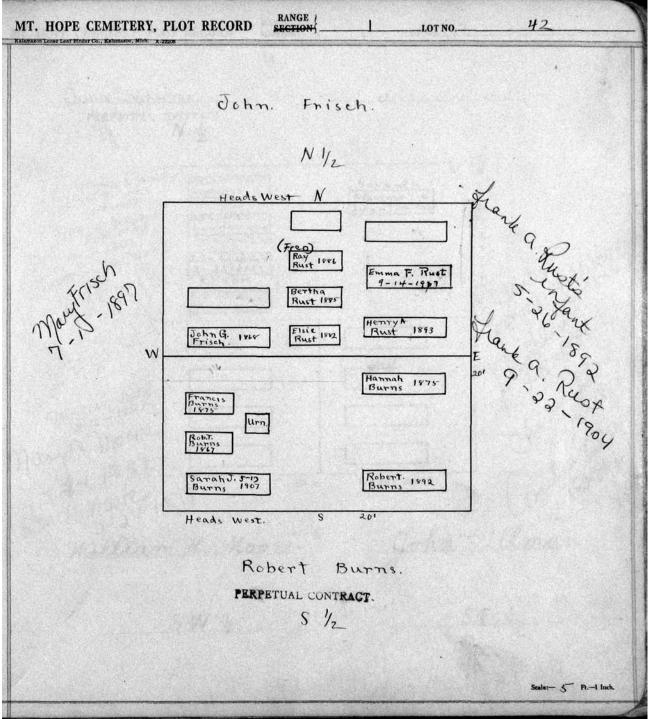
© 2009 Mount Hope Cemetery. Published with permission.



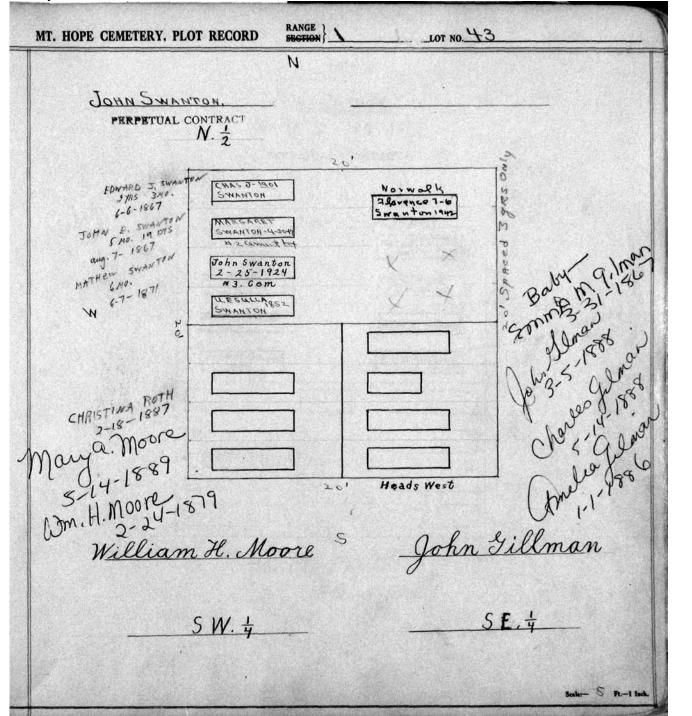
© 2009 Mount Hope Cemetery. Published with permission.



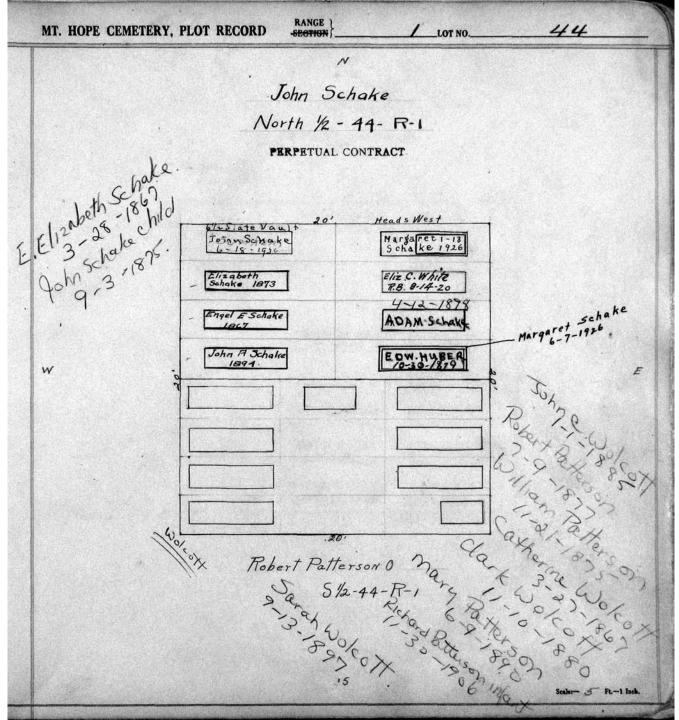
© 2009 Mount Hope Cemetery. Published with permission.



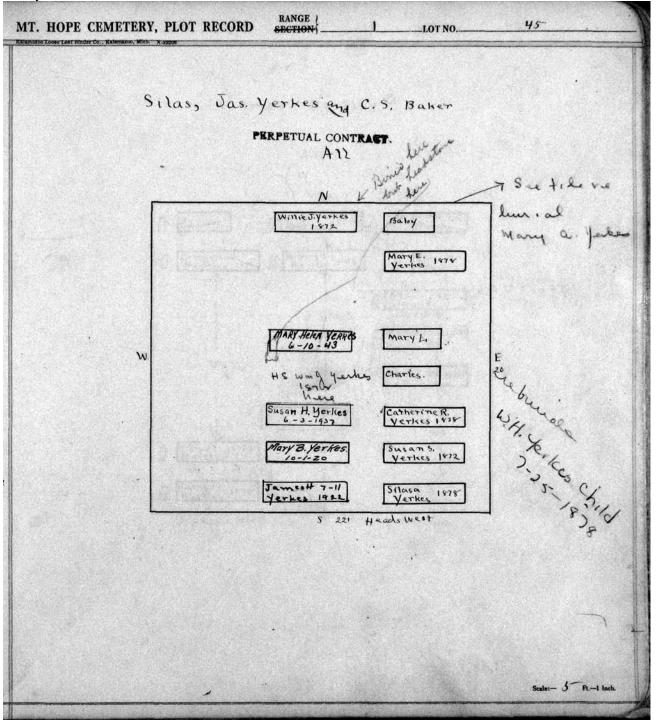
© 2009 Mount Hope Cemetery. Published with permission.



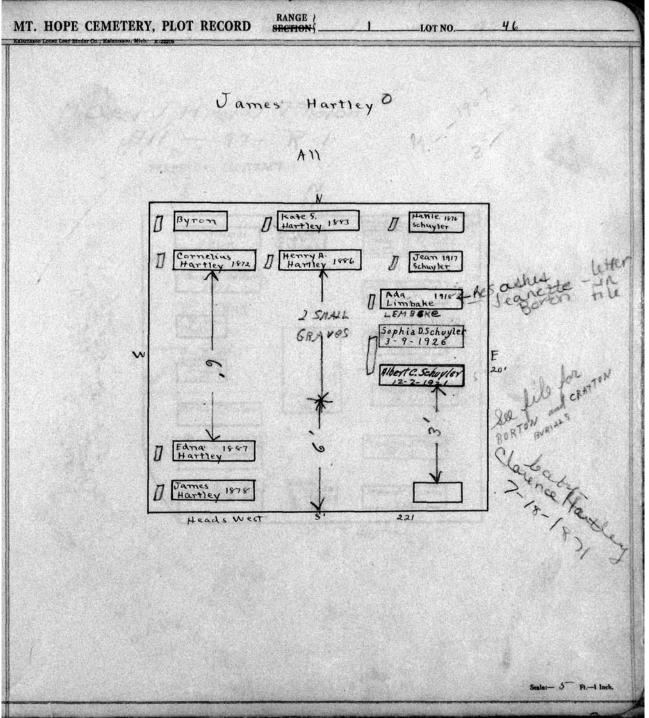
© 2009 Mount Hope Cemetery. Published with permission.



© 2009 Mount Hope Cemetery. Published with permission.

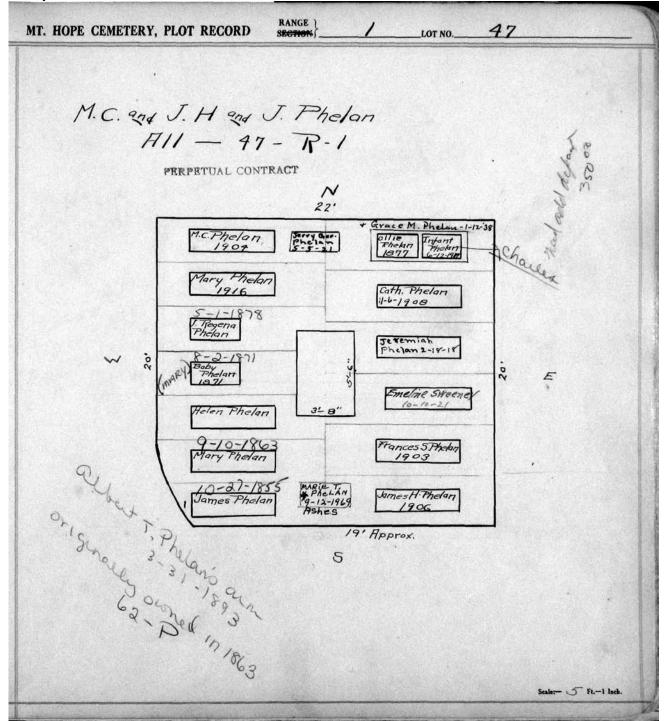


© 2009 Mount Hope Cemetery. Published with permission.



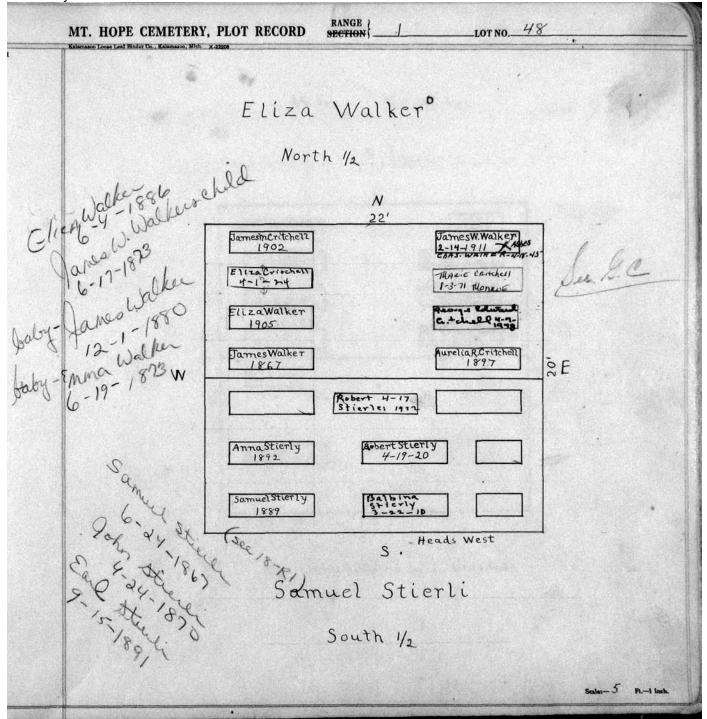
© 2009 Mount Hope Cemetery. Published with permission.

Mount Hope Cemetery

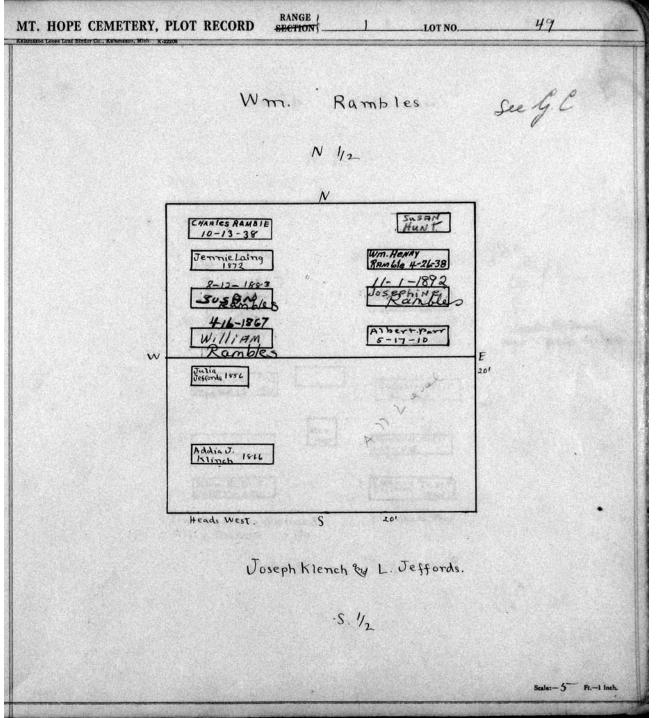


© 2009 Mount Hope Cemetery. Published with permission.

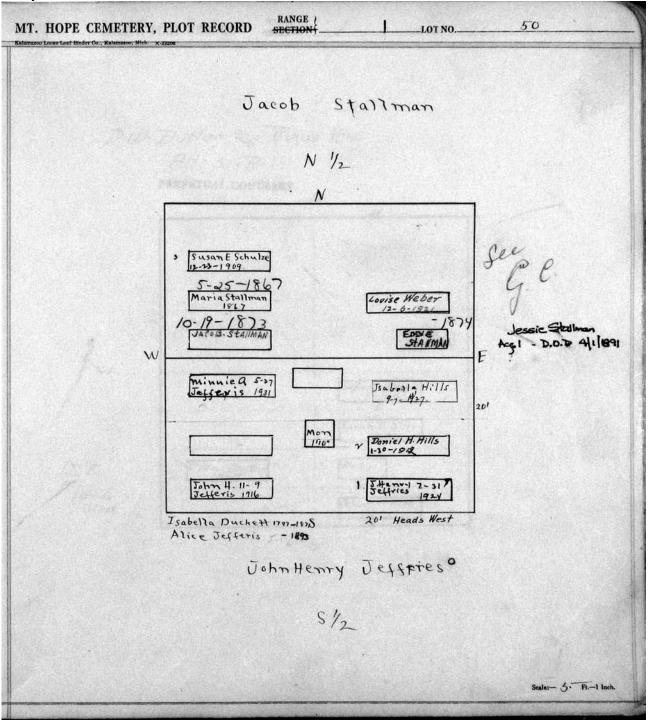
Mount Hope Cemetery



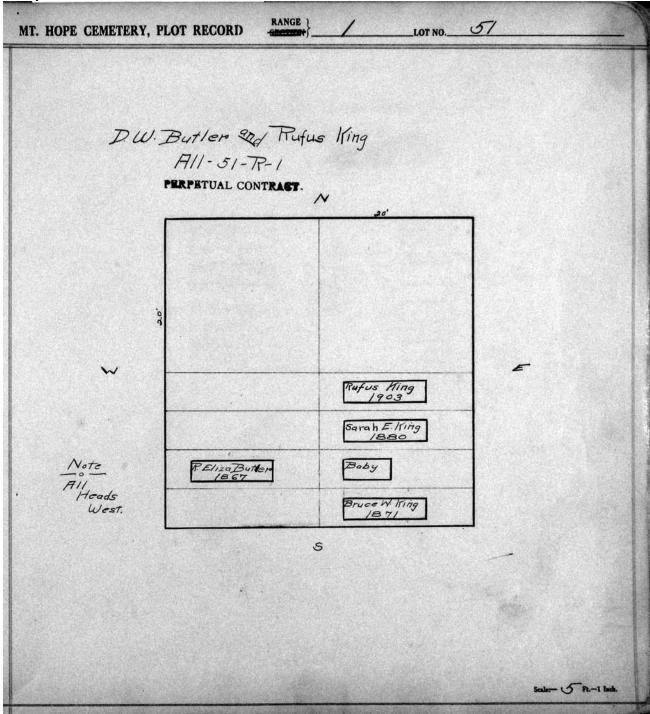
© 2009 Mount Hope Cemetery. Published with permission.



© 2009 Mount Hope Cemetery. Published with permission.



© 2009 Mount Hope Cemetery. Published with permission.

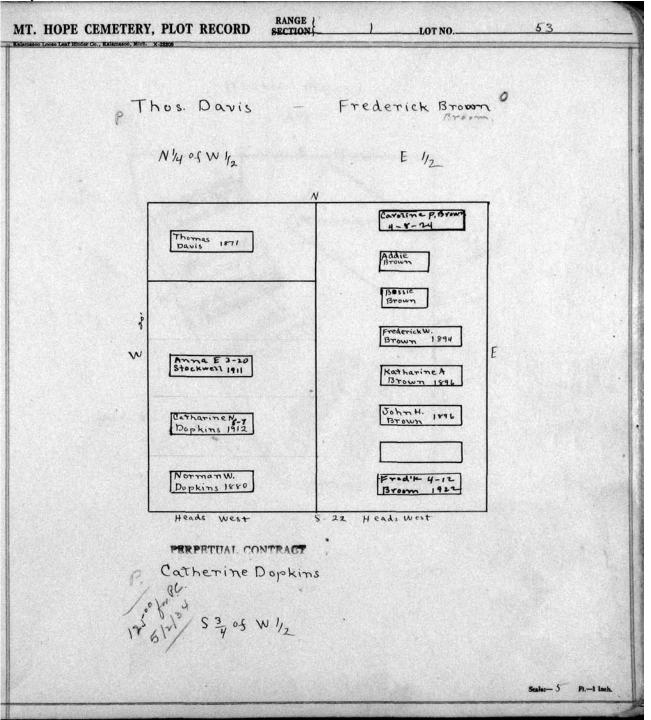


© 2009 Mount Hope Cemetery. Published with permission.

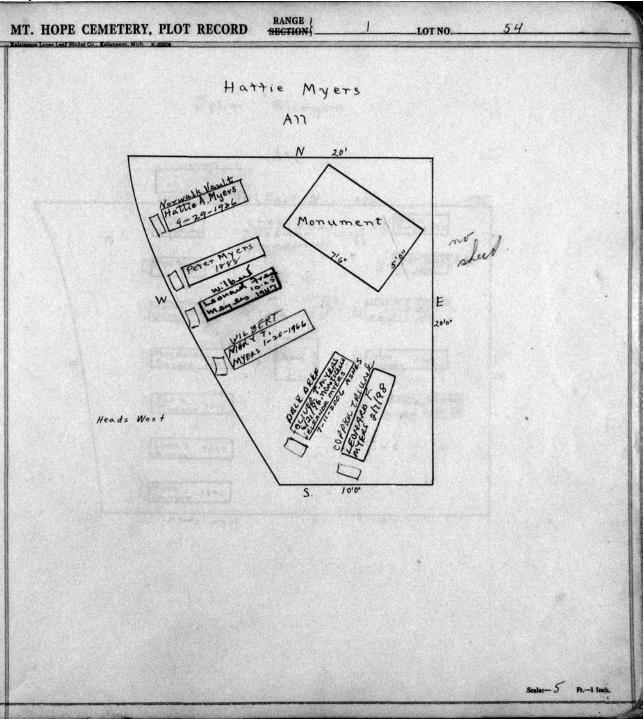
Mount Hope Cemetery

MT. HOPE CEMETERY, PLOT RECORD RANGE LOT NO. 52	
Parline and Rudolph Johnson o Charles Franker North 1/2 North 1	2 Rauber E
Umil'3.141 bolsetice Florenton Berton 6 20-1867 but a D. Benton South 1/2	
	Scale- 5 FL-1 lack.

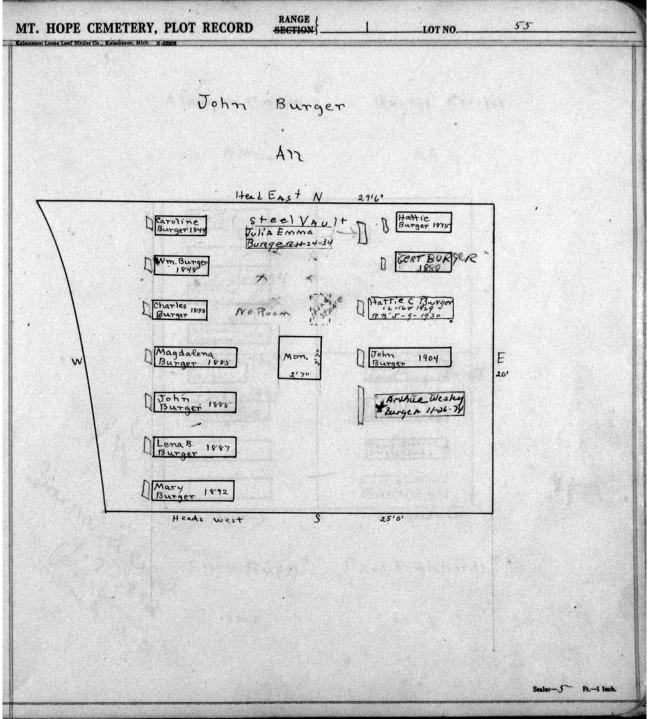
© 2009 Mount Hope Cemetery. Published with permission.



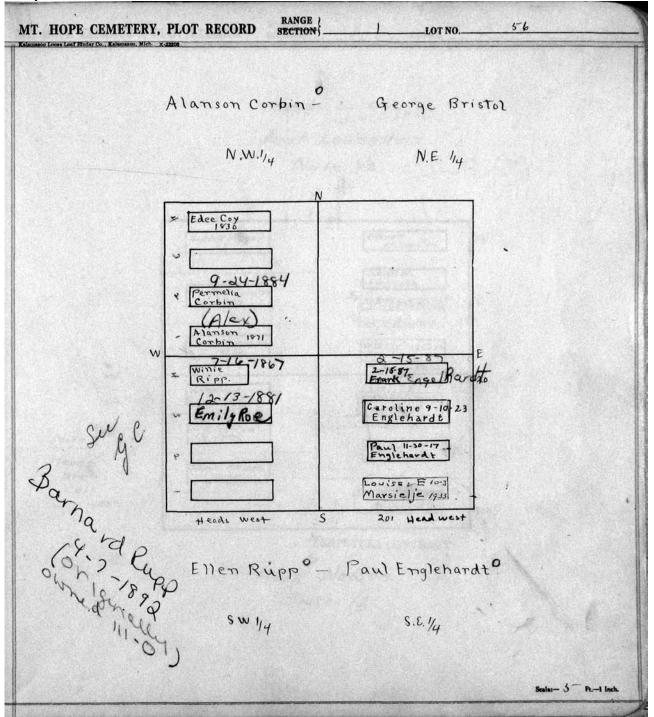
© 2009 Mount Hope Cemetery. Published with permission.



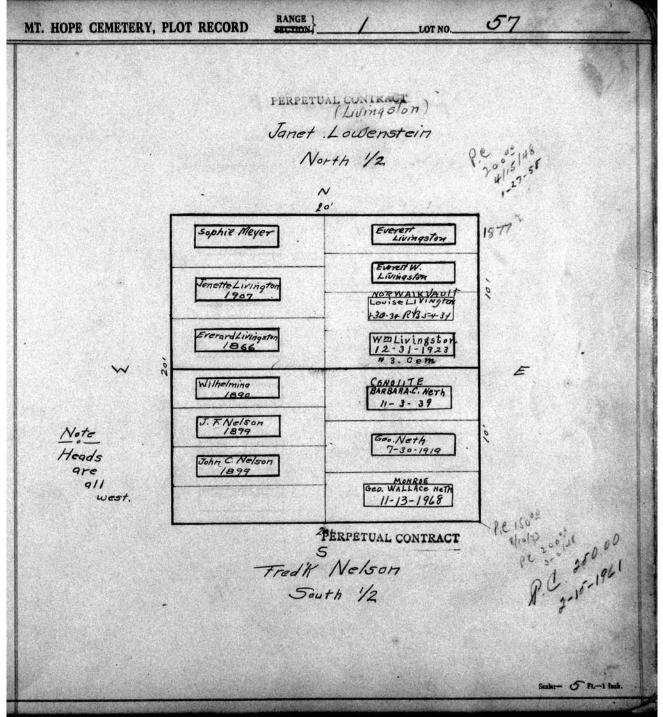
© 2009 Mount Hope Cemetery. Published with permission.



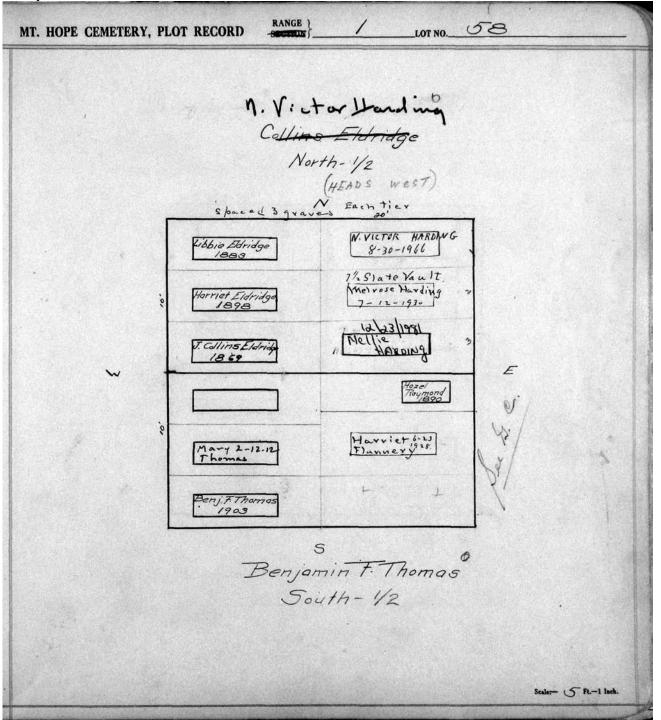
© 2009 Mount Hope Cemetery. Published with permission.



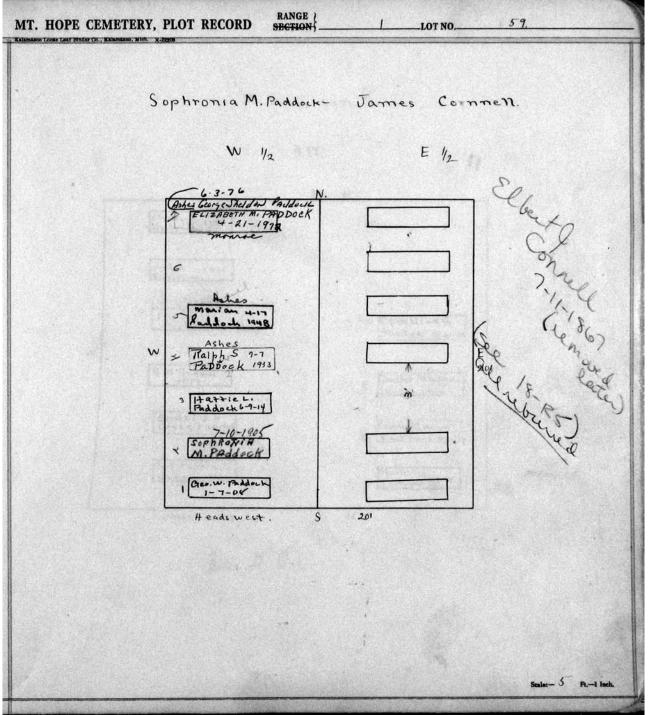
© 2009 Mount Hope Cemetery. Published with permission.



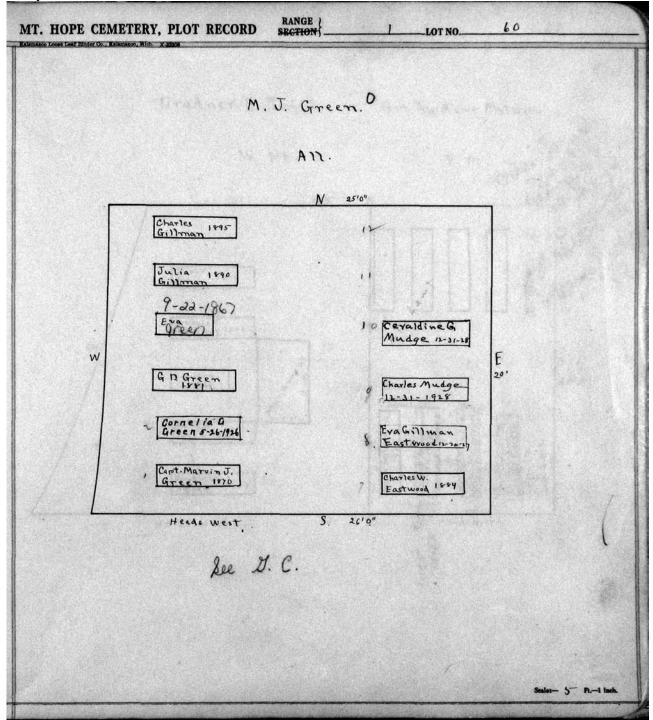
© 2009 Mount Hope Cemetery. Published with permission.



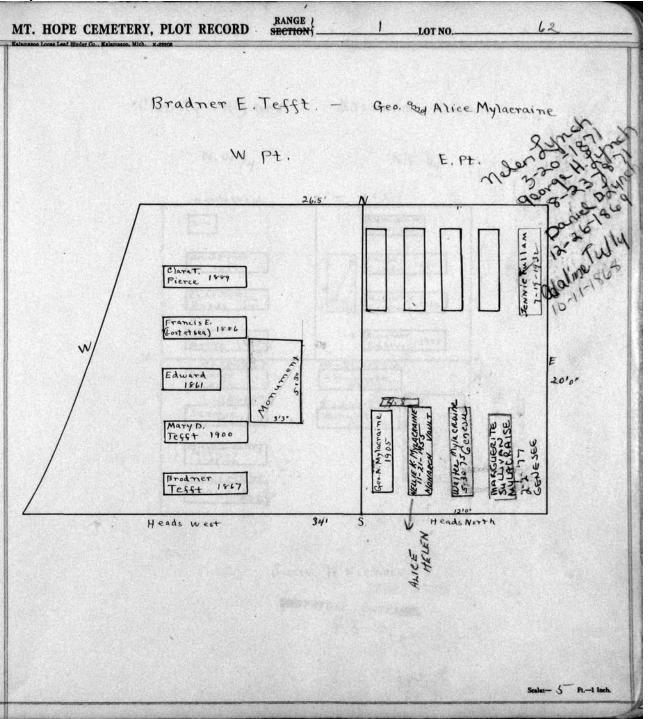
© 2009 Mount Hope Cemetery. Published with permission.



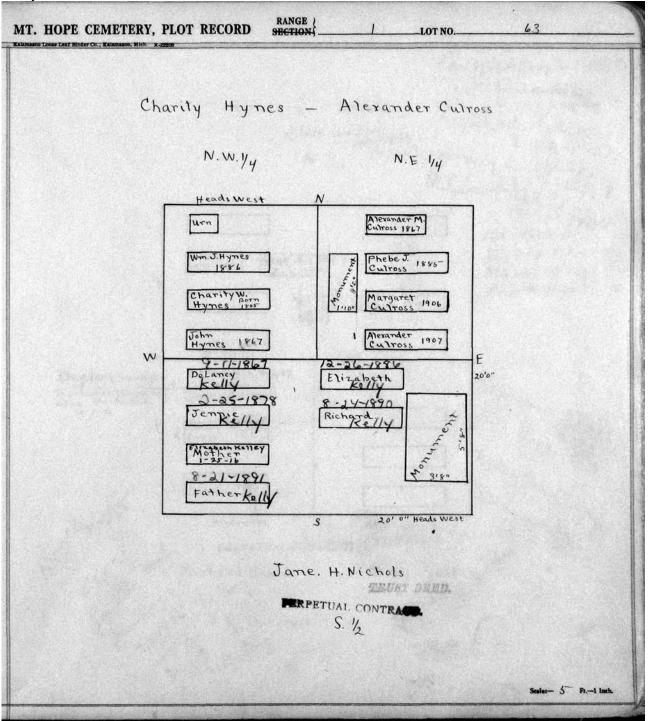
© 2009 Mount Hope Cemetery. Published with permission.



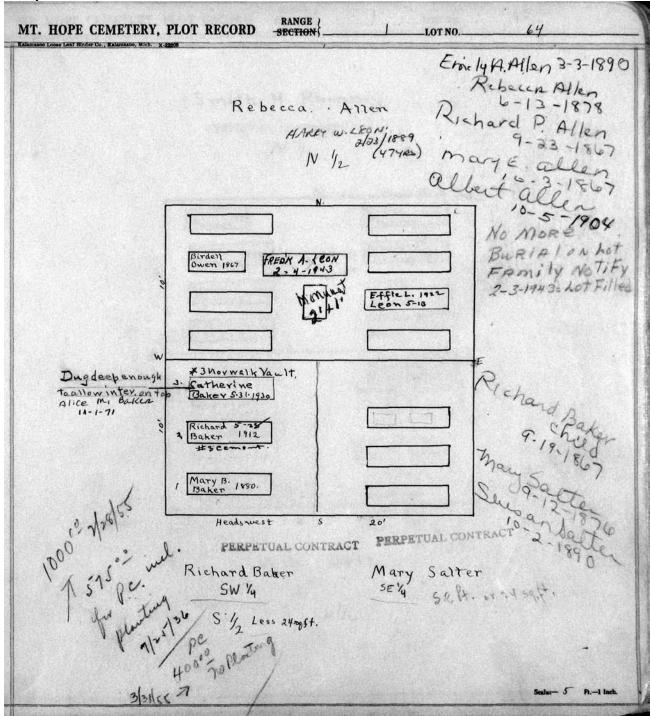
© 2009 Mount Hope Cemetery. Published with permission.



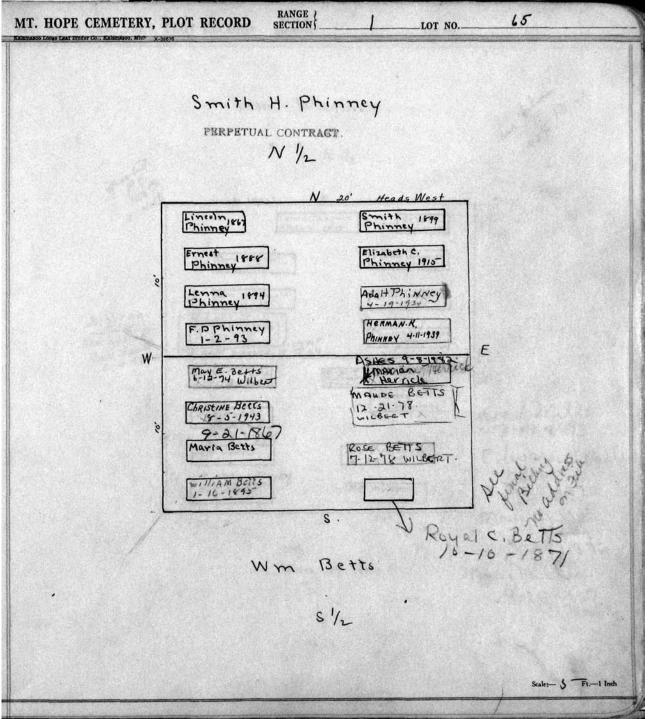
© 2009 Mount Hope Cemetery. Published with permission.



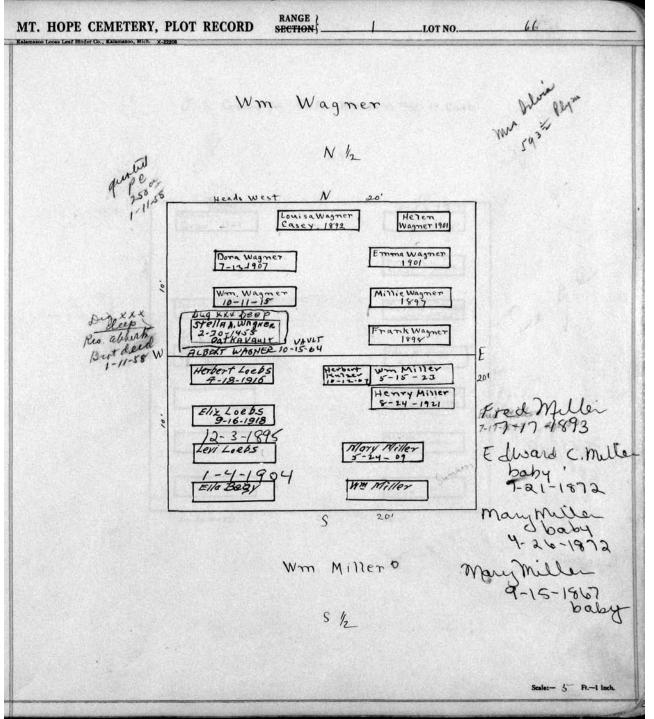
© 2009 Mount Hope Cemetery. Published with permission.



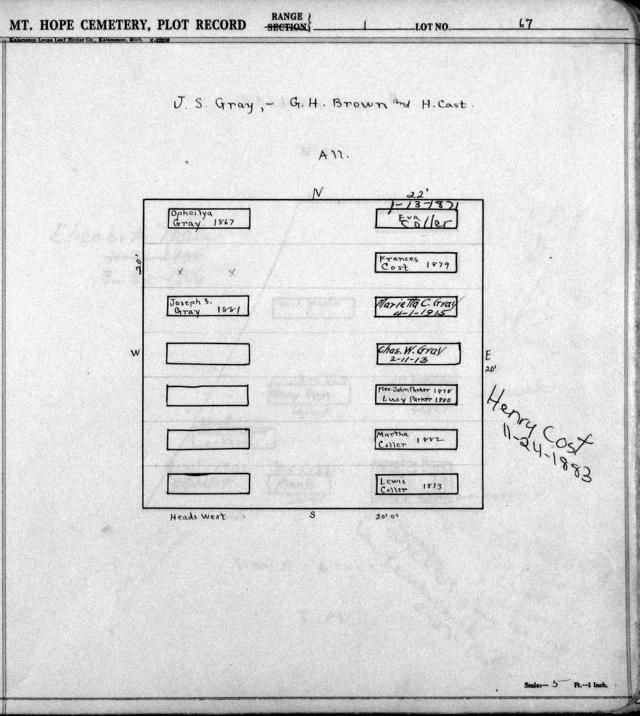
© 2009 Mount Hope Cemetery. Published with permission.



© 2009 Mount Hope Cemetery. Published with permission.

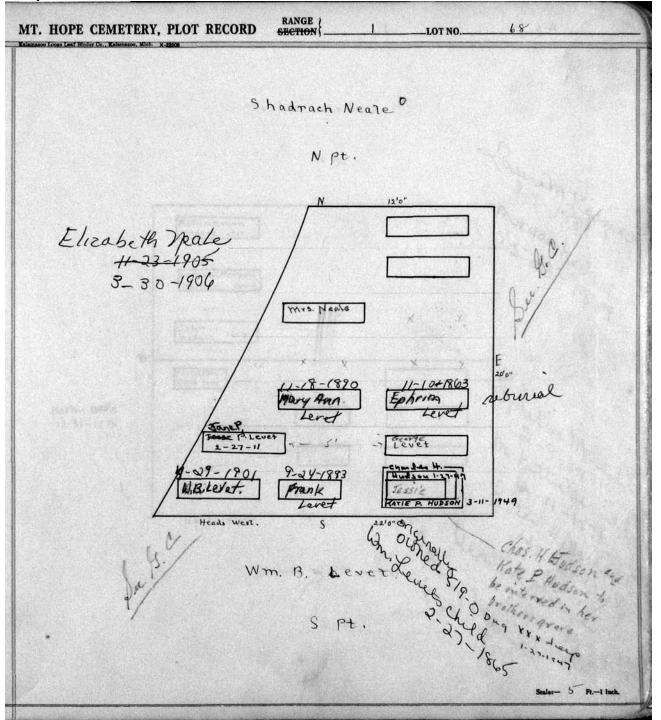


© 2009 Mount Hope Cemetery. Published with permission.

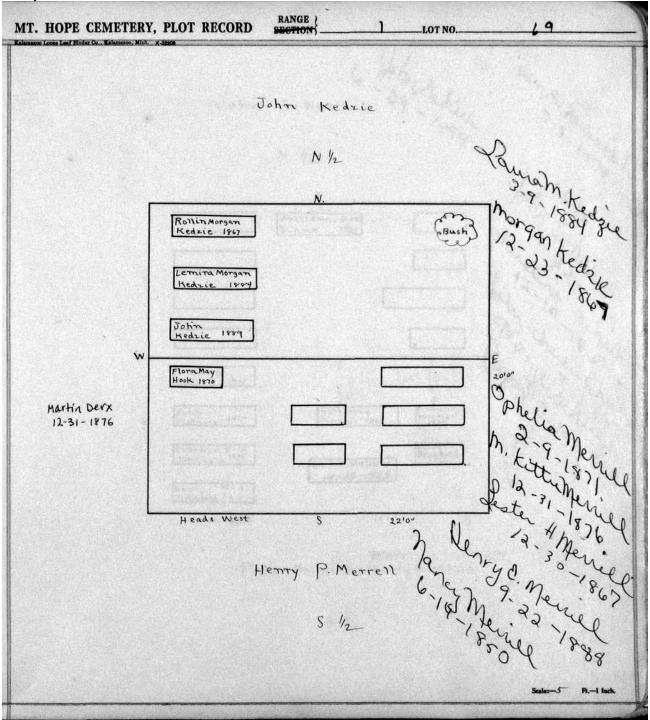


© 2009 Mount Hope Cemetery. Published with permission.

Range 1

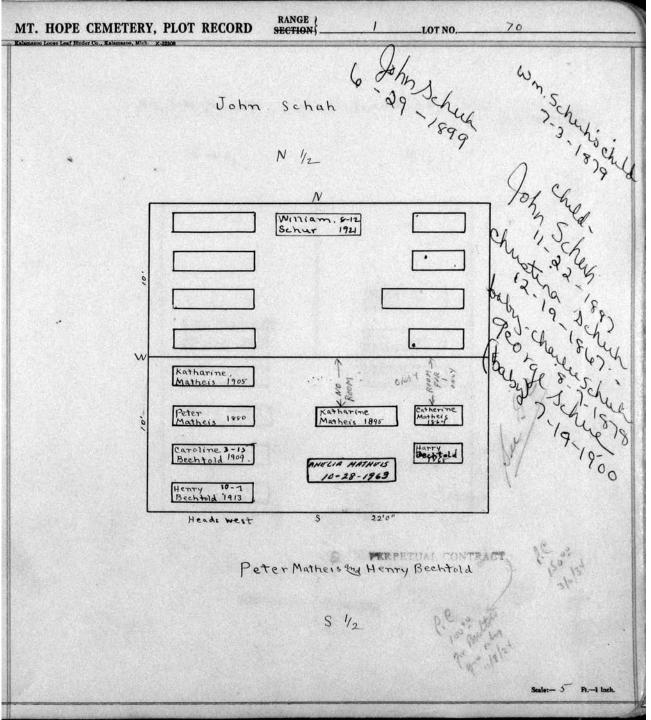


© 2009 Mount Hope Cemetery. Published with permission.

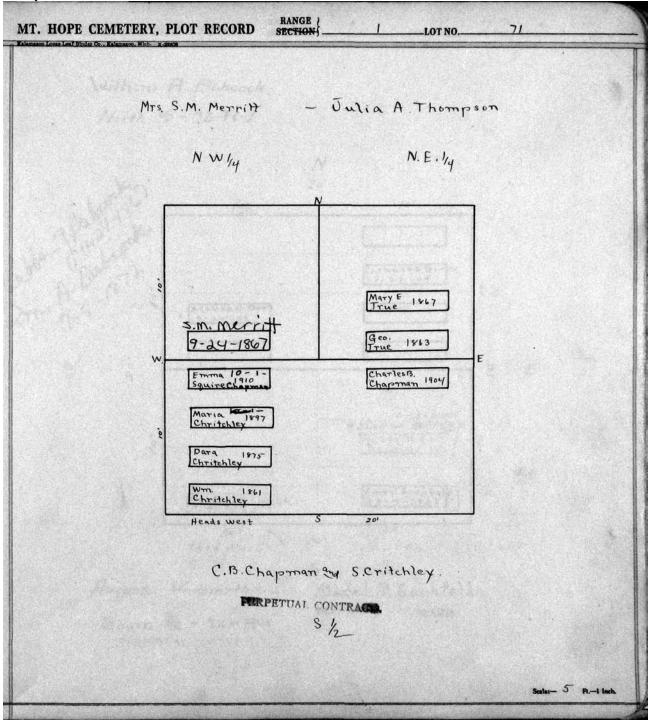


© 2009 Mount Hope Cemetery. Published with permission.

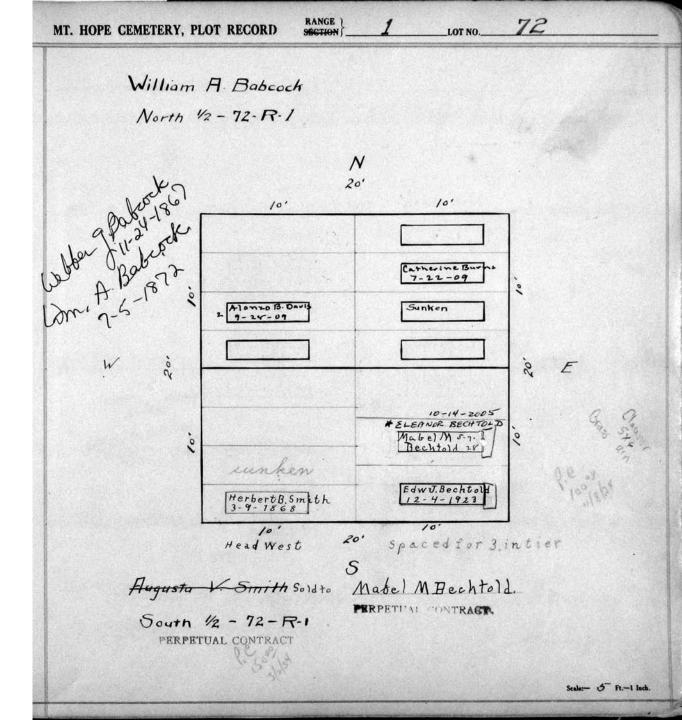
Range 1



© 2009 Mount Hope Cemetery. Published with permission.

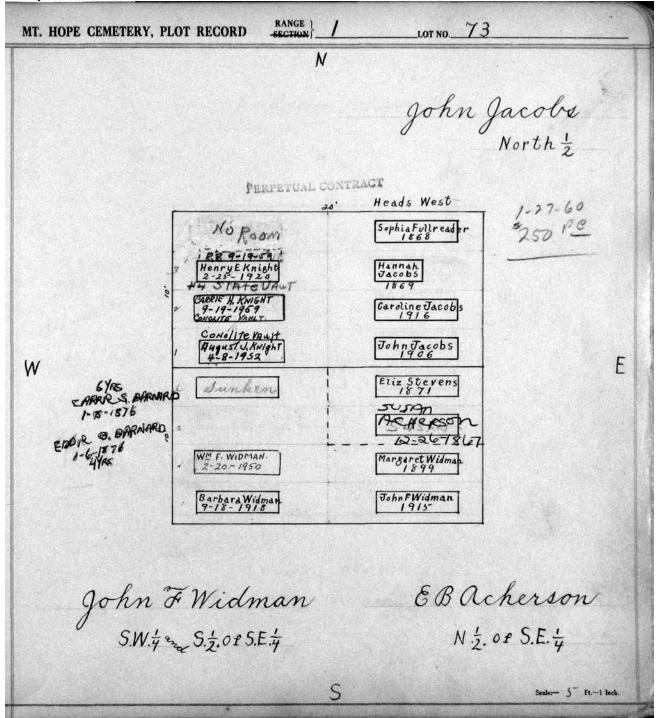


© 2009 Mount Hope Cemetery. Published with permission.

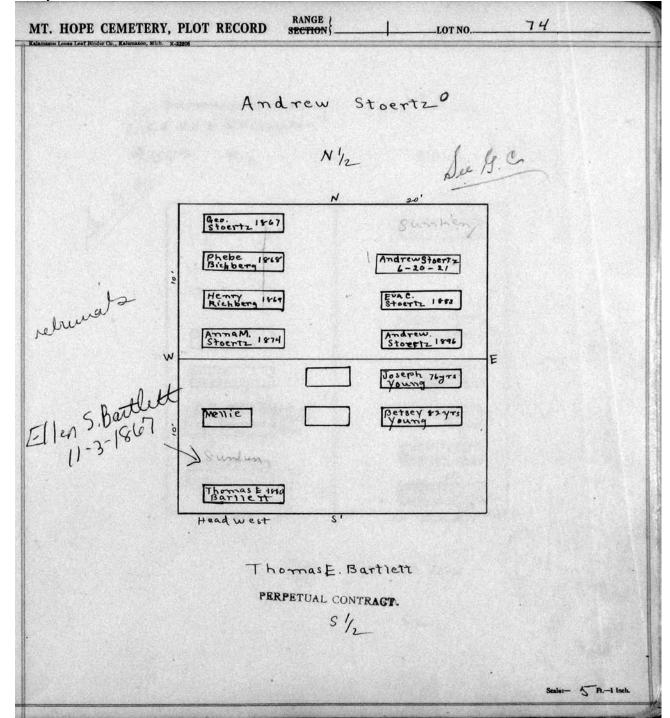


© 2009 Mount Hope Cemetery. Published with permission.

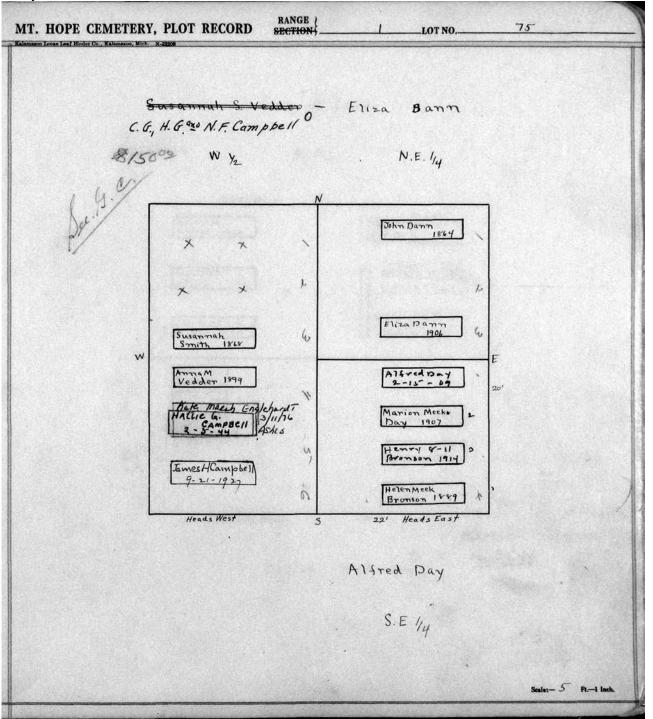
Mount Hope Cemetery



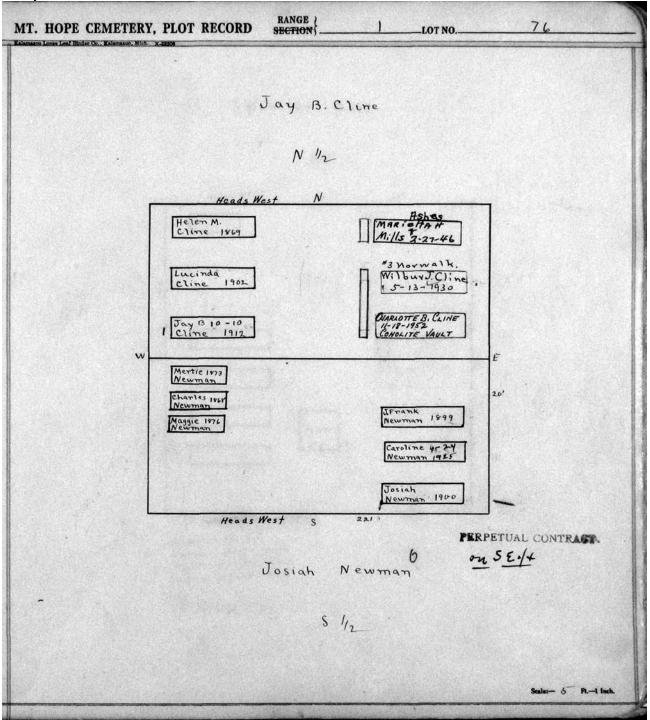
© 2009 Mount Hope Cemetery. Published with permission.



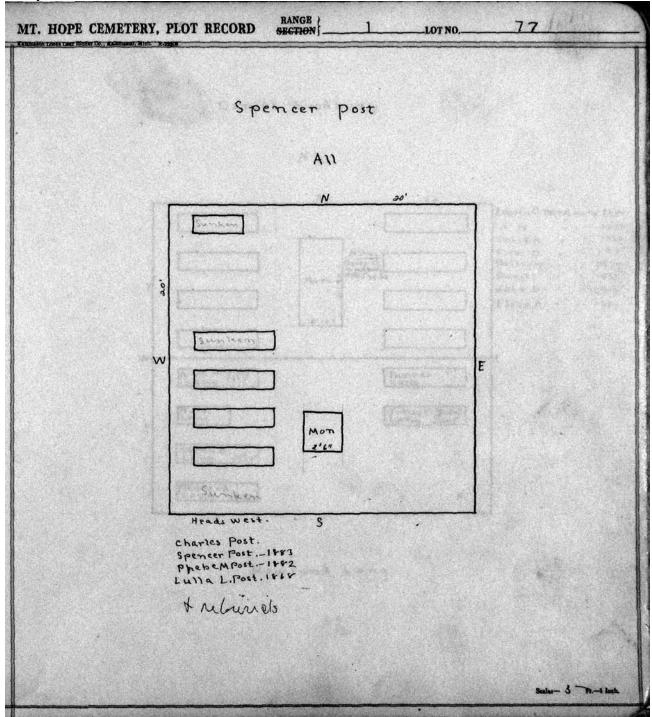
© 2009 Mount Hope Cemetery. Published with permission.



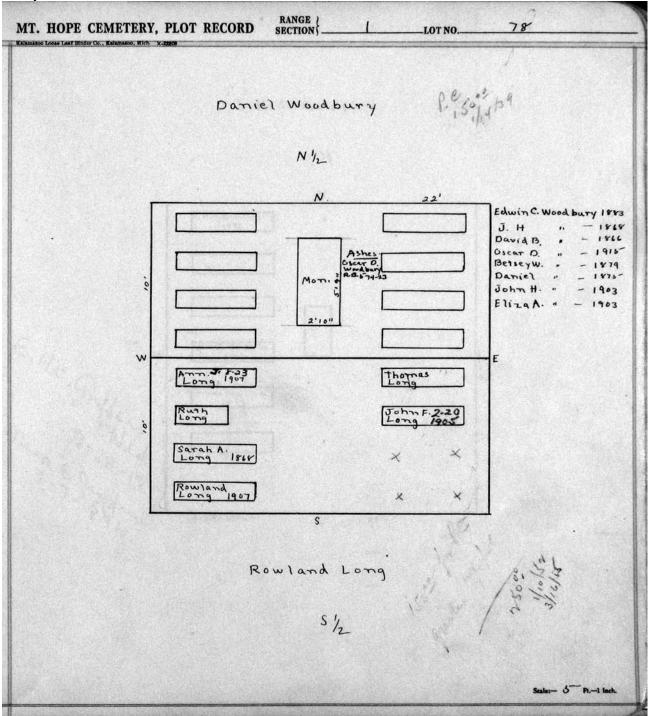
© 2009 Mount Hope Cemetery. Published with permission.



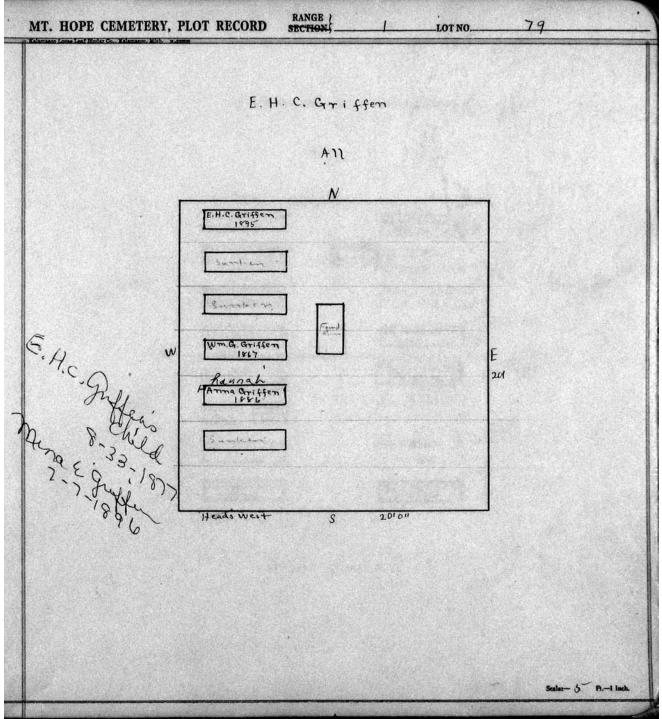
© 2009 Mount Hope Cemetery. Published with permission.



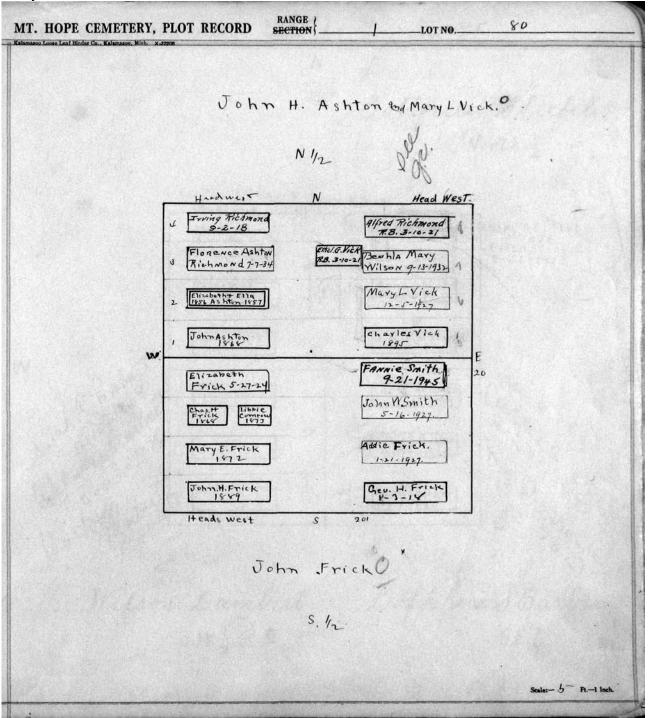
© 2009 Mount Hope Cemetery. Published with permission.



© 2009 Mount Hope Cemetery. Published with permission.

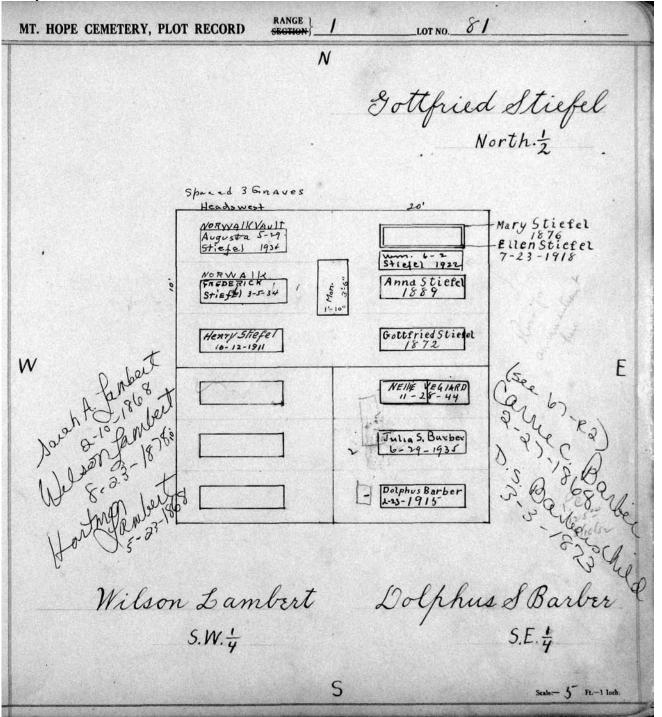


© 2009 Mount Hope Cemetery. Published with permission.



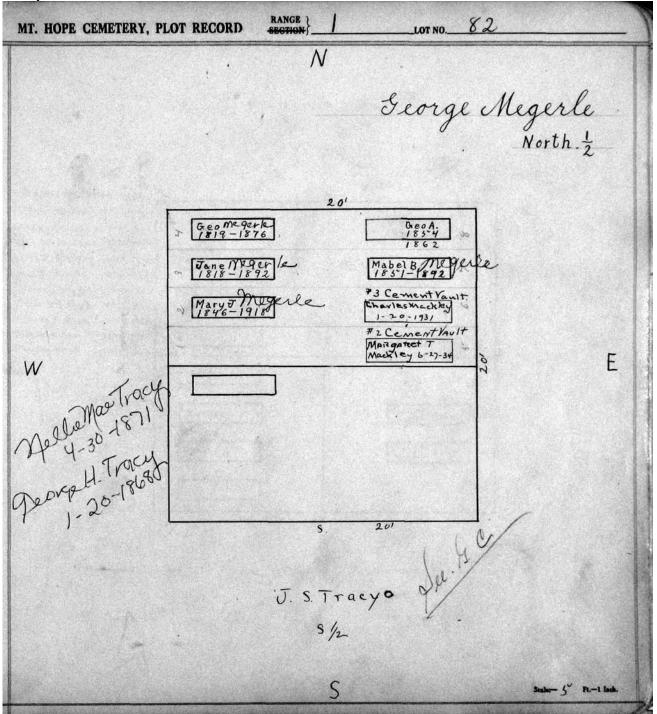
© 2009 Mount Hope Cemetery. Published with permission.

Mount Hope Cemetery



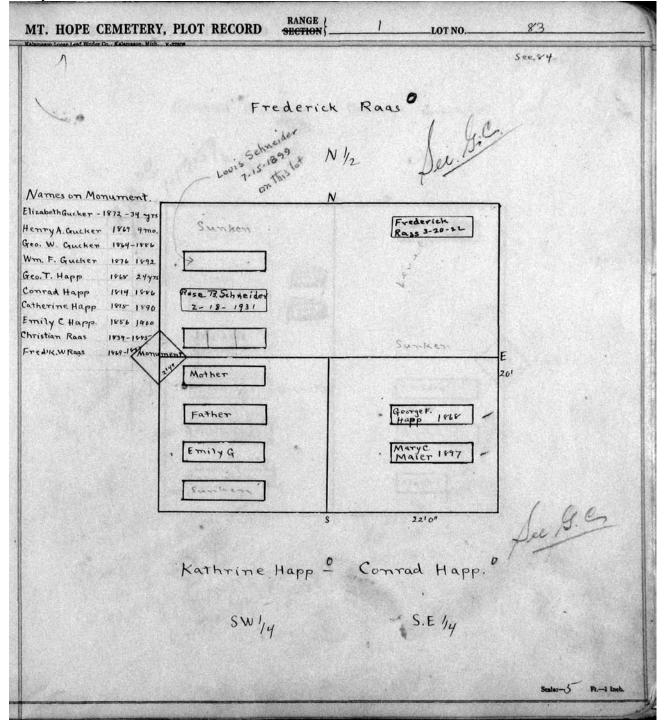
© 2009 Mount Hope Cemetery. Published with permission.

Mount Hope Cemetery

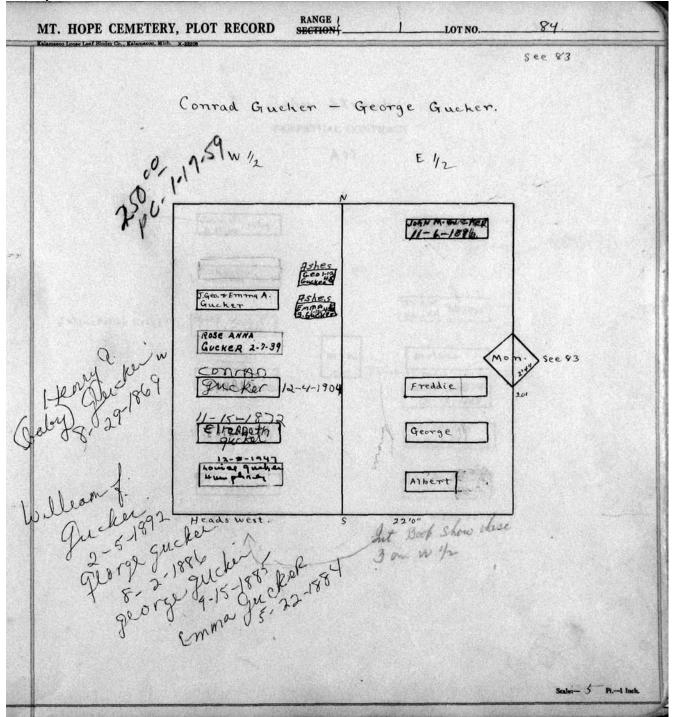


© 2009 Mount Hope Cemetery. Published with permission.

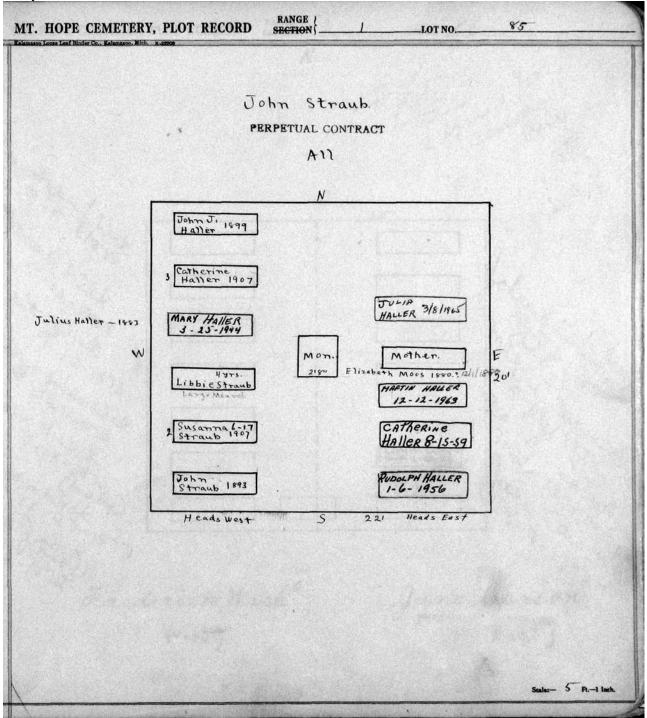
Range 1



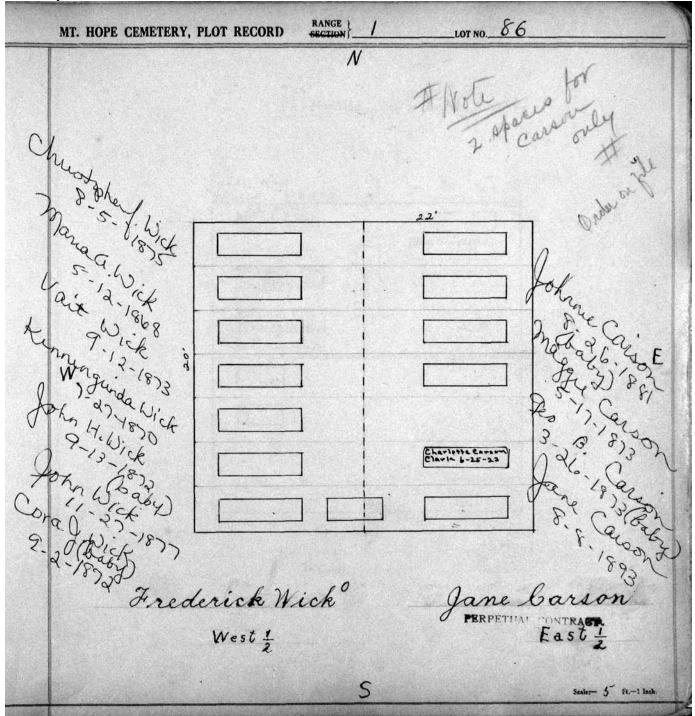
© 2009 Mount Hope Cemetery. Published with permission.



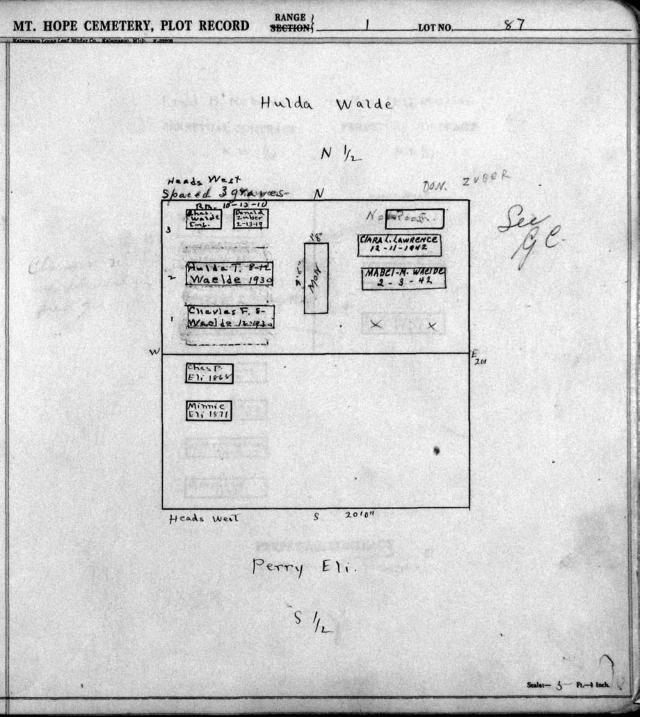
© 2009 Mount Hope Cemetery. Published with permission.



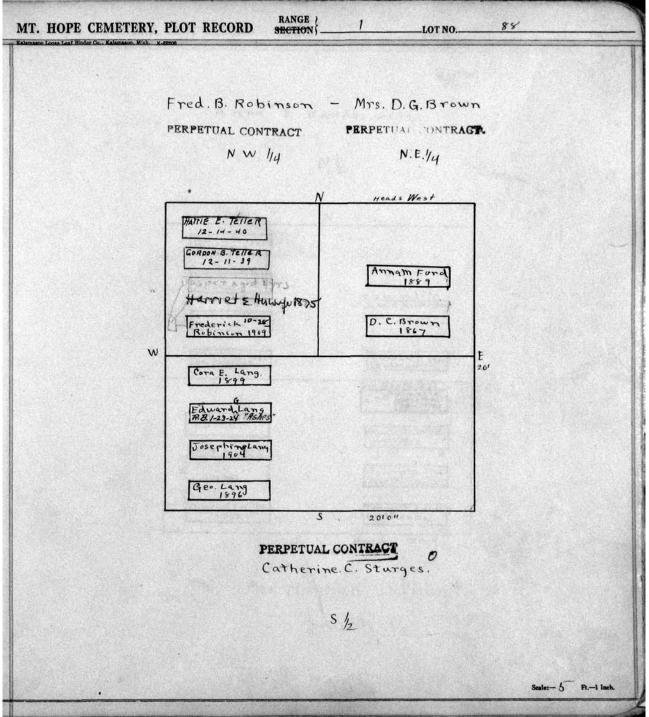
© 2009 Mount Hope Cemetery. Published with permission.



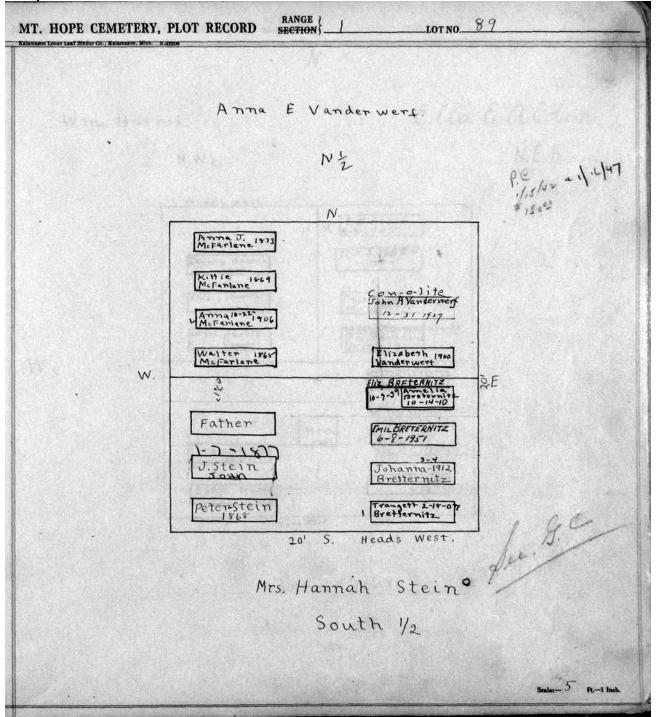
© 2009 Mount Hope Cemetery. Published with permission.



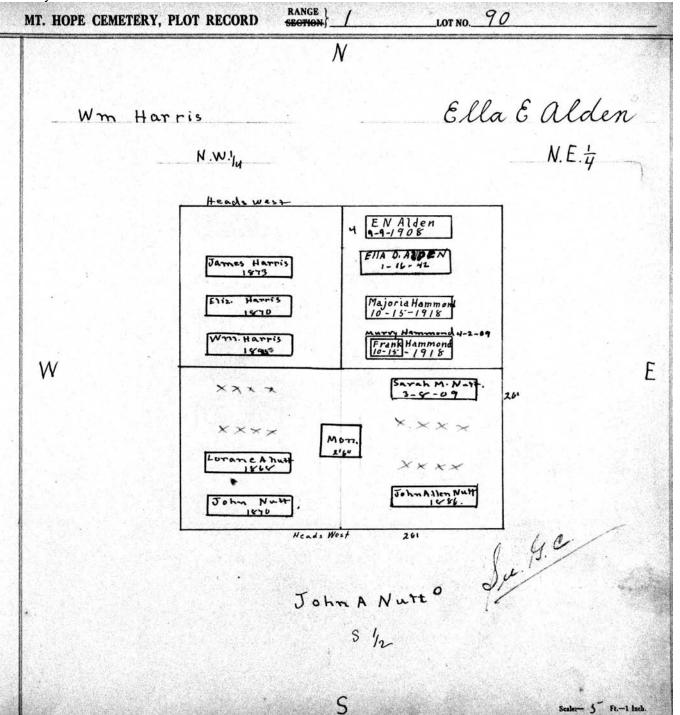
© 2009 Mount Hope Cemetery. Published with permission.



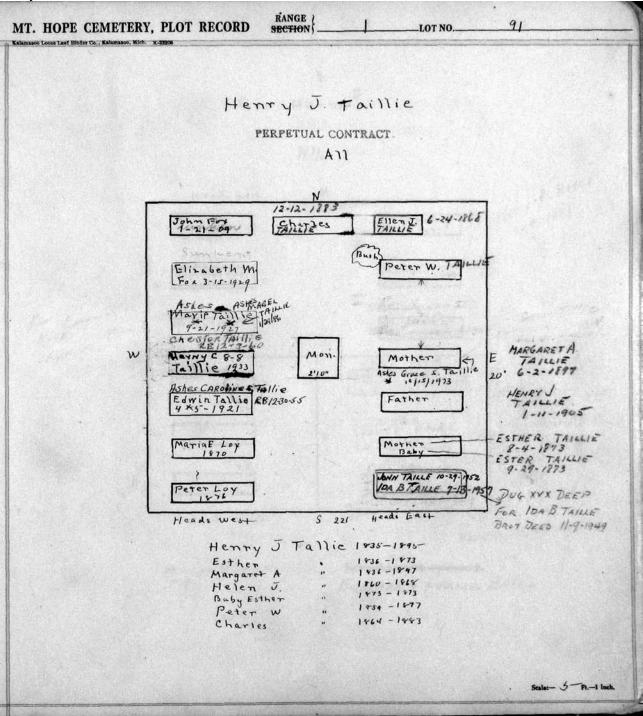
© 2009 Mount Hope Cemetery. Published with permission.



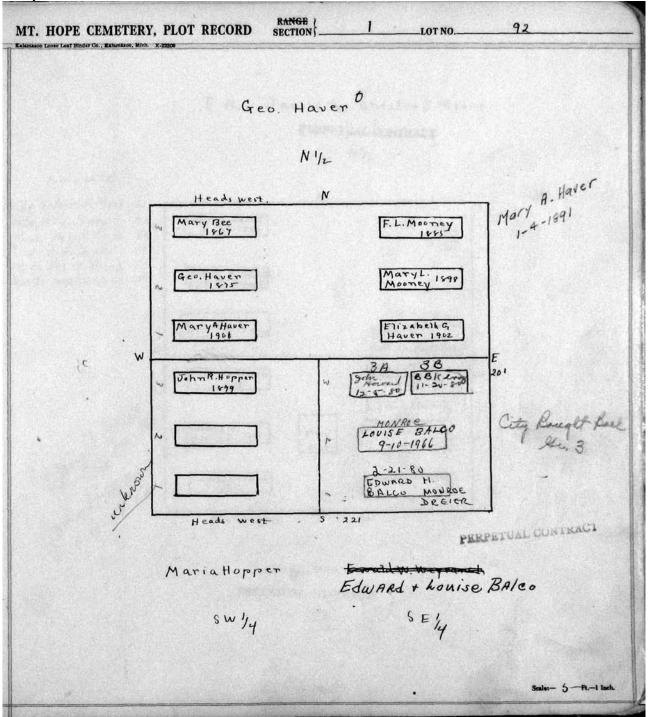
© 2009 Mount Hope Cemetery. Published with permission.



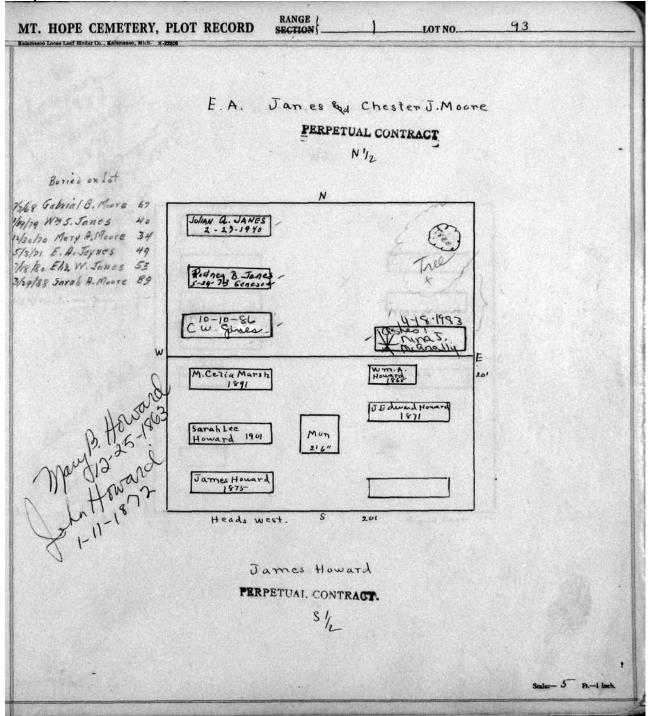
© 2009 Mount Hope Cemetery. Published with permission.



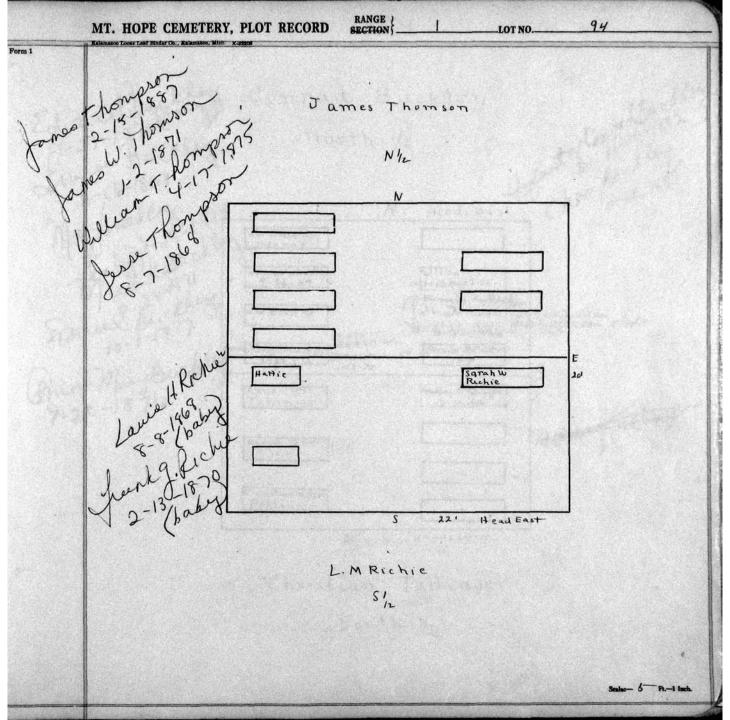
© 2009 Mount Hope Cemetery. Published with permission.



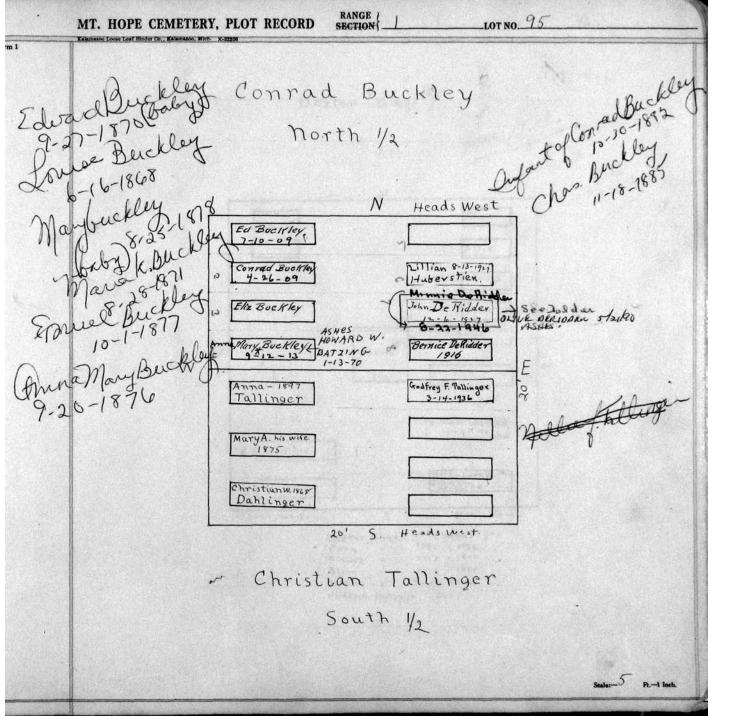
© 2009 Mount Hope Cemetery. Published with permission.



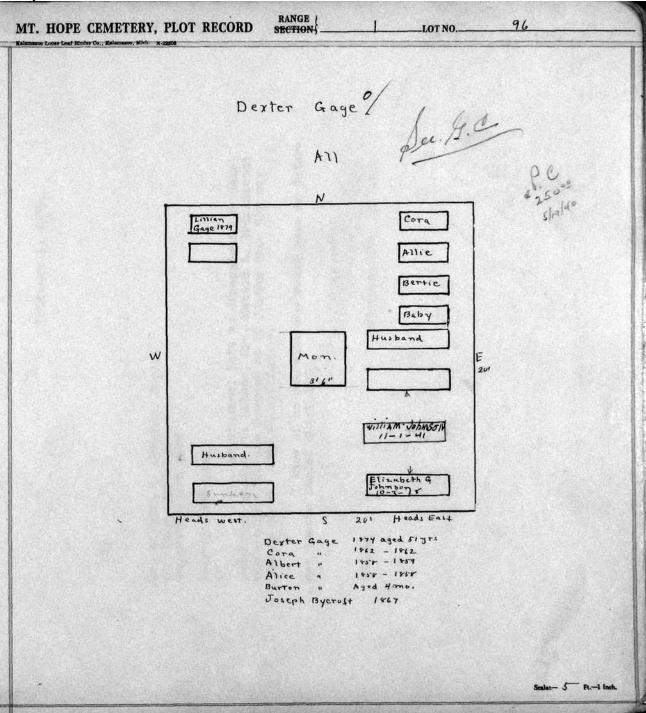
© 2009 Mount Hope Cemetery. Published with permission.



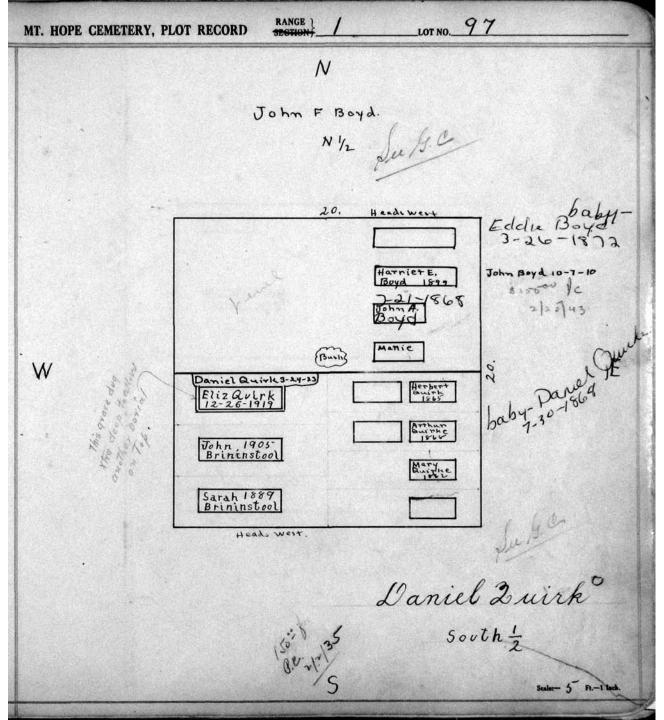
© 2009 Mount Hope Cemetery. Published with permission.



© 2009 Mount Hope Cemetery. Published with permission.




© 2009 Mount Hope Cemetery. Published with permission.



© 2009 Mount Hope Cemetery. Published with permission.

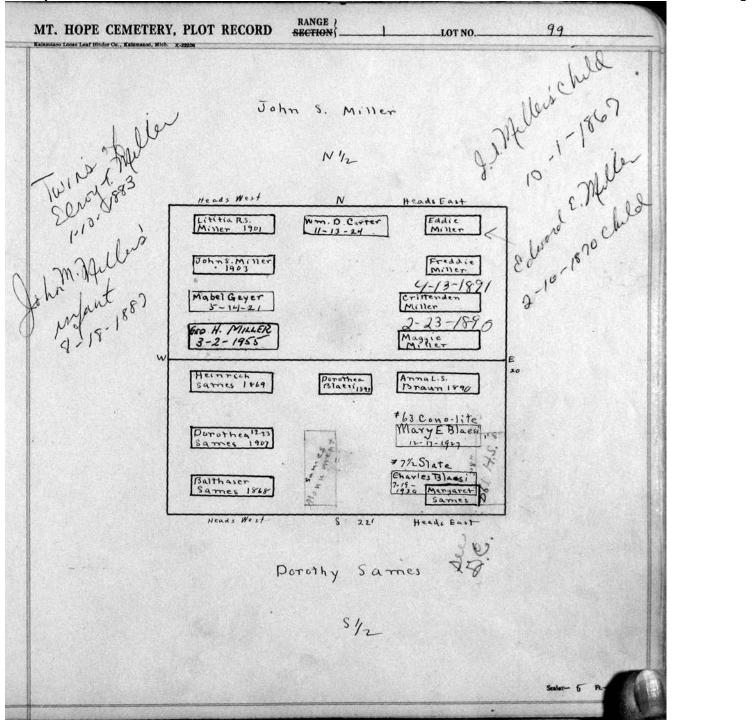
JULIUS M. WILE, V. PREST. JESSE W. LINDSAY, V. PREST. WILLIAM H. STACKEL, V. PREST. & TRUST OFFICER FREDERICK J.BENDON, ASST. TREAS. HARVEY W. MILLER, ASST. SECY. HARVET W. MILLER, ASST. SECY. EARL G. HOCH. ASST. SECY. SEWARD H.CASE, ASST. TRUST OFFICER BENJAMIN E.LULL, ASST. TRUST OFFICER Trust Department ROCHESTER, N.Y. EVA M.SCHREINER, 3 - Charles Brininstool Est. February 1, 1935. Mr. William B. McMahon, Supt., Mt. Hope Cemetery, Rochester, New York Dear Mr. McMahon: Dr. Brininstool left no descendent or near relatives except his mother, Mrs. Mattie L. Brininstool who resides for the present at 28 Linden St. She may return to her home in California. I know of no one else who would have an interest in the Daniel Quirk lot. Very truby your BEL/eg Assistant Trust Officer.

© 2009 Mount Hope Cemetery. Published with permission.



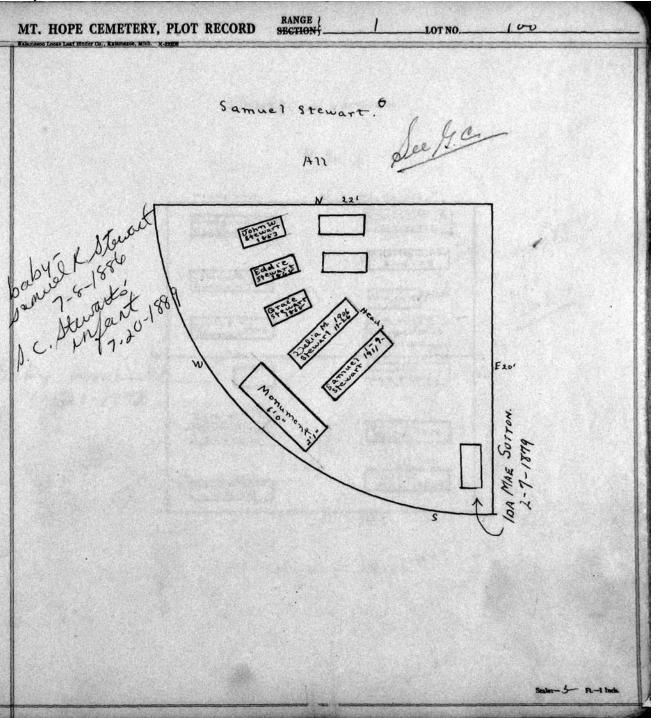
© 2009 Mount Hope Cemetery. Published with permission.

Range 1



© 2009 Mount Hope Cemetery. Published with permission.

Range 1



© 2009 Mount Hope Cemetery. Published with permission.

EVERGREEN AVENUE

≻

SECOND AVENUE

196	185	184	173	172	161	160	149	148	137	136	125	124	113	112	101
195	186	183	174	171	162	159	150	147	138	135	126	123	114	111	102
194	187	182	175	170	163	158	151	146	139	134	127	122	115	110	103
193	188	181	176	169	164	157	152	145	140	133	128	121	116	109	104
192	189	180	177	168	165	156	153	144	141	132	129	120	117	108	105
191	190	179	178	167	166	155	154	143	142	131	130	119	118	107	106

(RANCE A)

FIFTH AVENUE

RANGE 1 Lots 101 - 196 -

Frank Gillespie August 1999 The Friends of Mount Hope Cemetery

© 2009 Mount Hope Cemetery. Published with permission.

RANGE 1

Lots 101 - 196.

SECOND AVENUE SIDE

Stones beginning at Second Avenue and Evergreen going South on Second

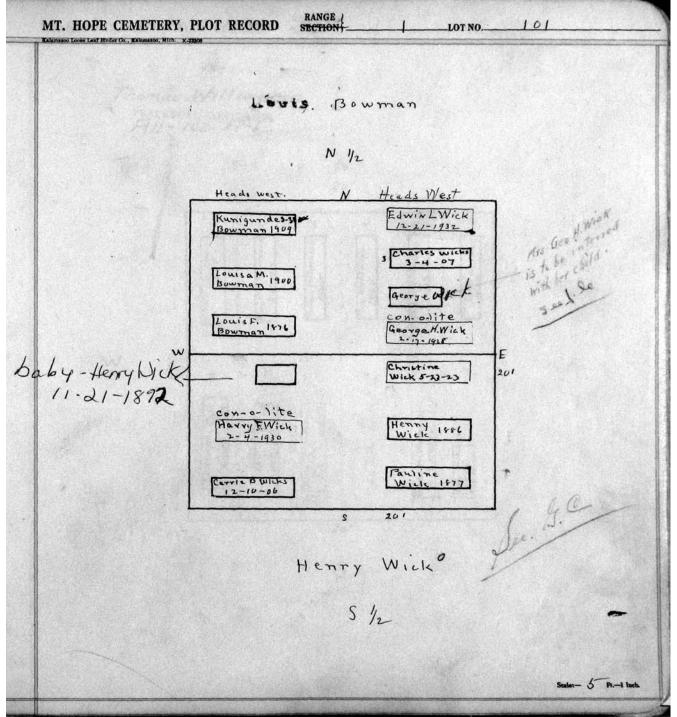
	-vergicei	going boutin on becom
LOT	PART	SURNAME
101	N 1/2	Bowman
101	S 1/2	Wick
112	N 1/2	Kirby
112	S 1/2	Bottle
113	All	Gebhardt
124	All	McNeese
125	NW 1/4	Norris
125	S 1/2	Wagner Monument
136	N 1/2	Schultz
136	S 1/2	Steel
137	S 1/2	Wilkinson Monument
148	NE 1/4	Loveny
149	N 1/2	Farnham
149	S 1/2	Altpeter Monument ·
160	All	Haskins
161	N 1/2	Thompson
172	E 1/2	Foster
173	NW 1/4	Bennett
173	S 1/2	Airy Monument
184	N 1/2	Adreansen Monument
184	S 1/2	Roda
185	NW 1/4	Snell
185	S 1/2	Thiem
196	N 1/2	Petegen
196	SW 1/4	Avery

EVERGREEN AVENUE SIDE

Starting at Second Avenue going east on Evergreen

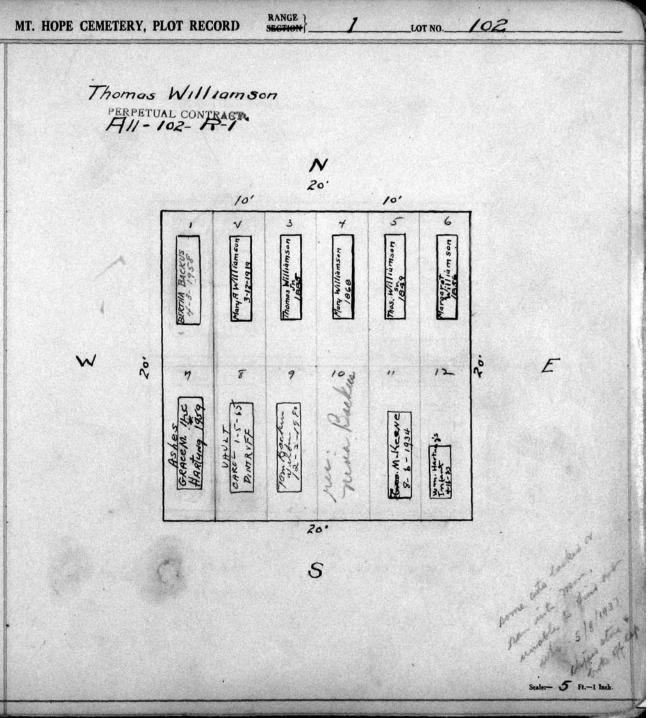
LOT	PART	SURNAME
101	N 1/2	Bowman
101	S 1/2	E. Wick
102	All	Williamson monument
103	N 1/2	E. Corbin
104	W 1/2	H. Boddy
105	N 1/2	W. Carey
106	N 1/2	Cleary

Frank Gillespie rev June 2002 The Friends of Mount Hope Cernetery

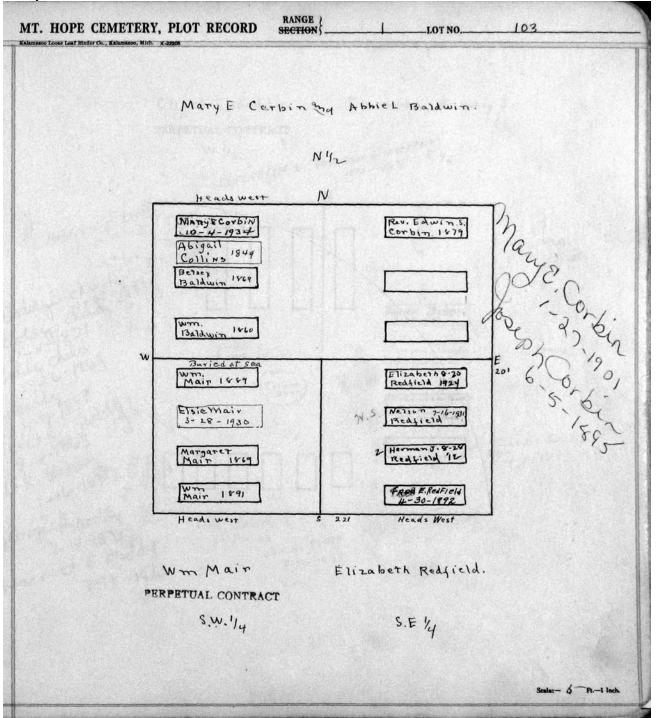


© 2009 Mount Hope Cemetery. Published with permission.

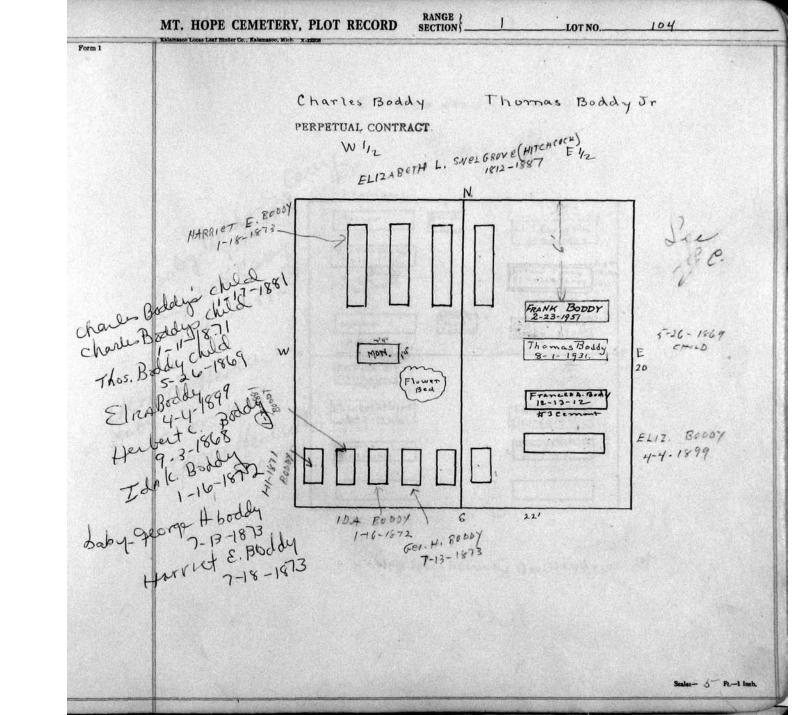
Mount Hope Cemetery



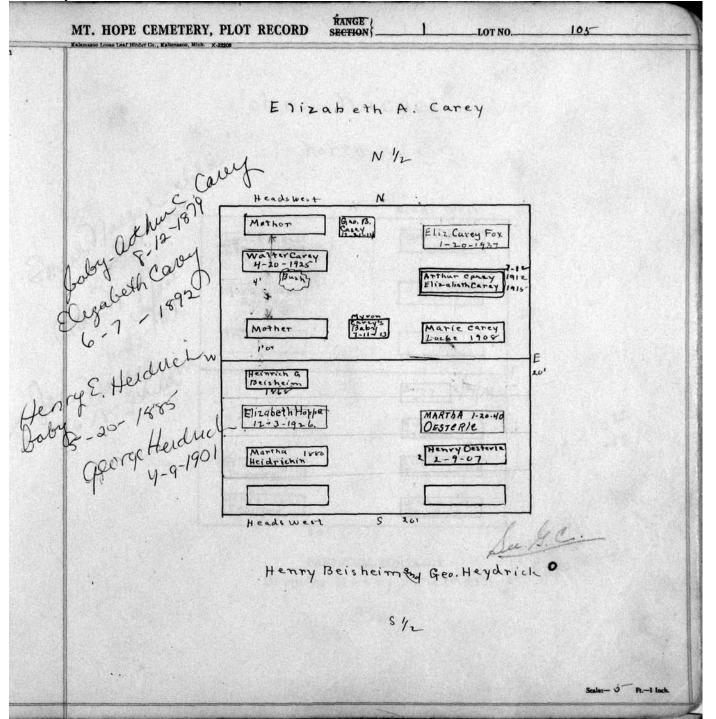
© 2009 Mount Hope Cemetery. Published with permission.



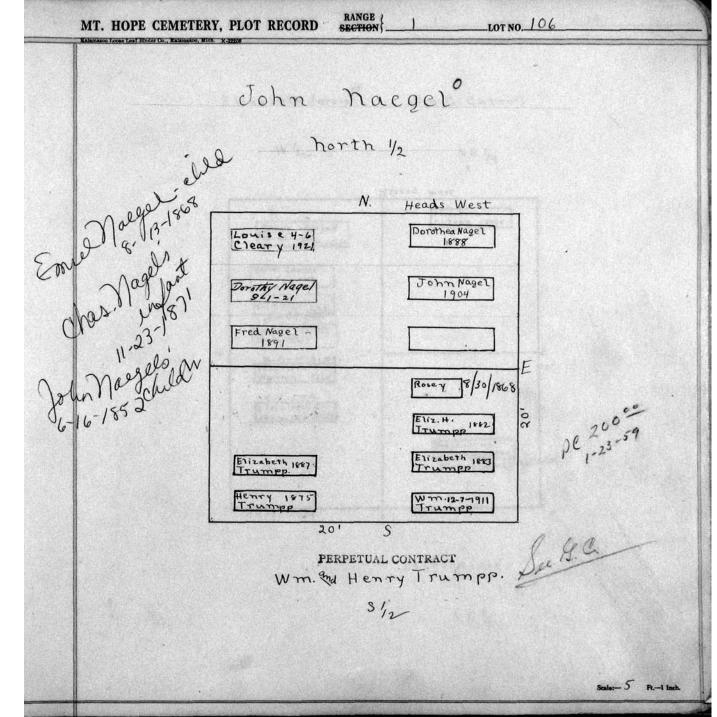
© 2009 Mount Hope Cemetery. Published with permission.



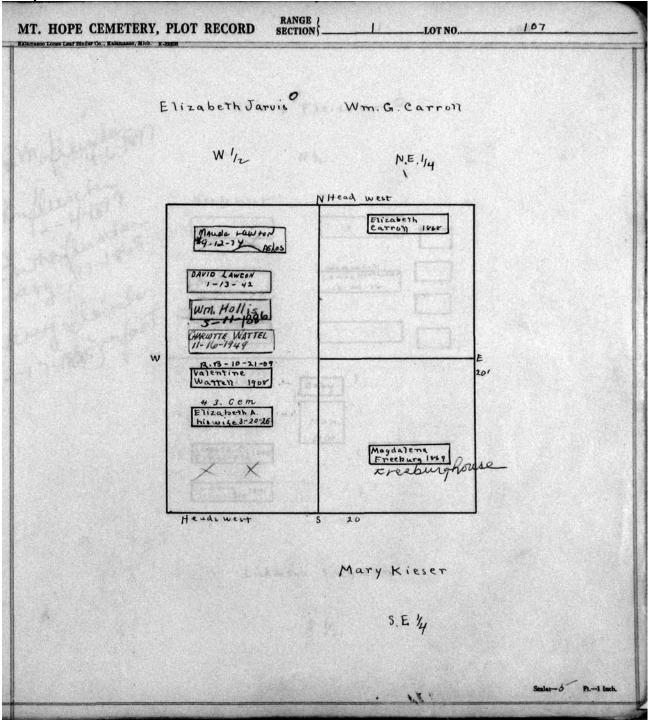
© 2009 Mount Hope Cemetery. Published with permission.



© 2009 Mount Hope Cemetery. Published with permission.

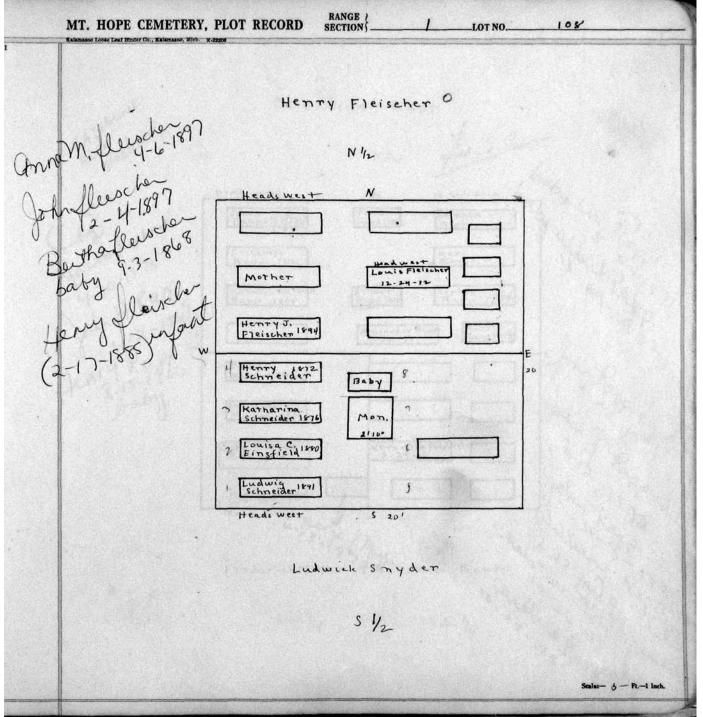


© 2009 Mount Hope Cemetery. Published with permission.

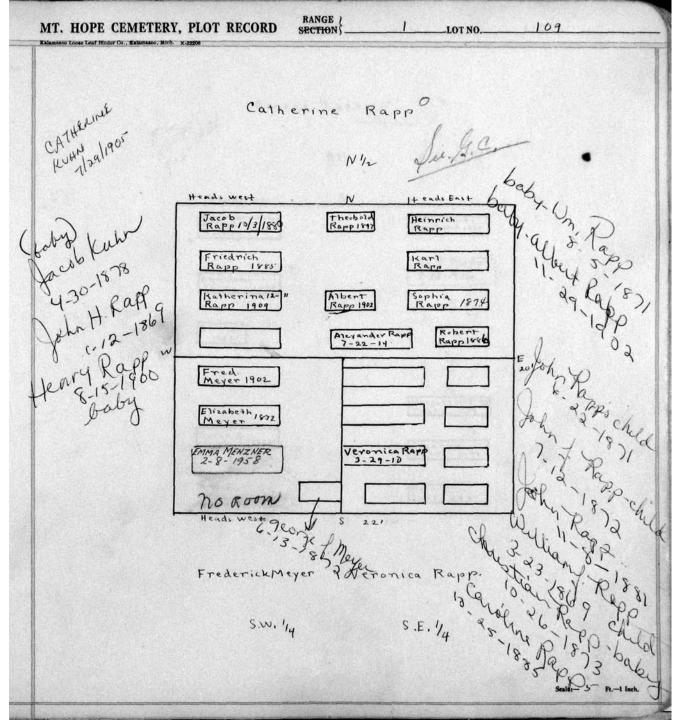


© 2009 Mount Hope Cemetery. Published with permission.

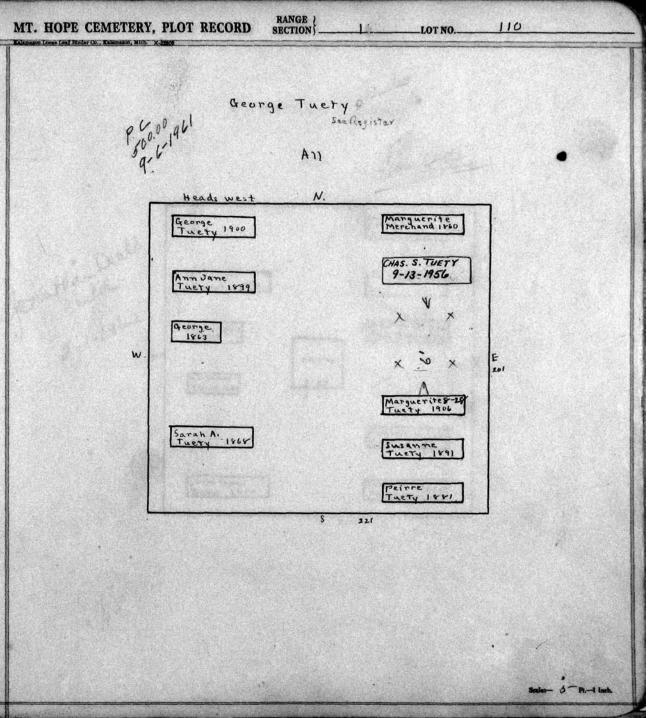
Range 1



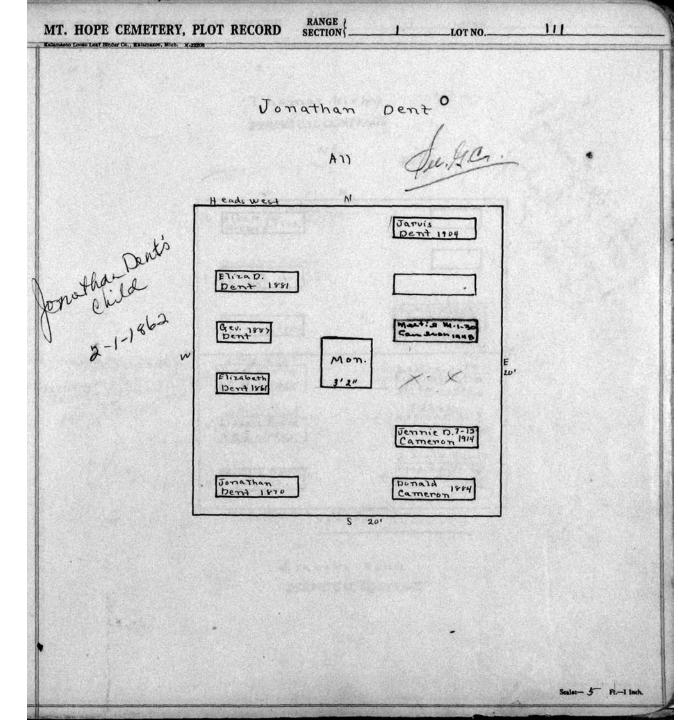
© 2009 Mount Hope Cemetery. Published with permission.



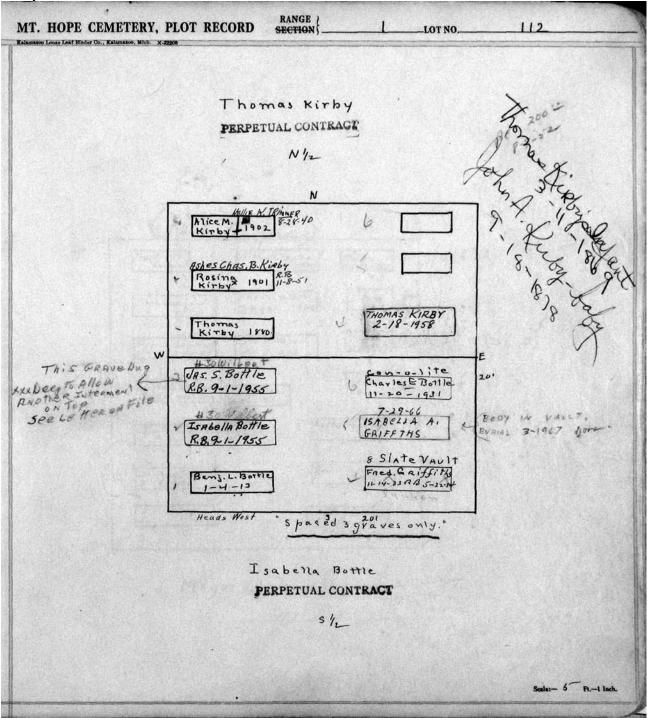
© 2009 Mount Hope Cemetery. Published with permission.



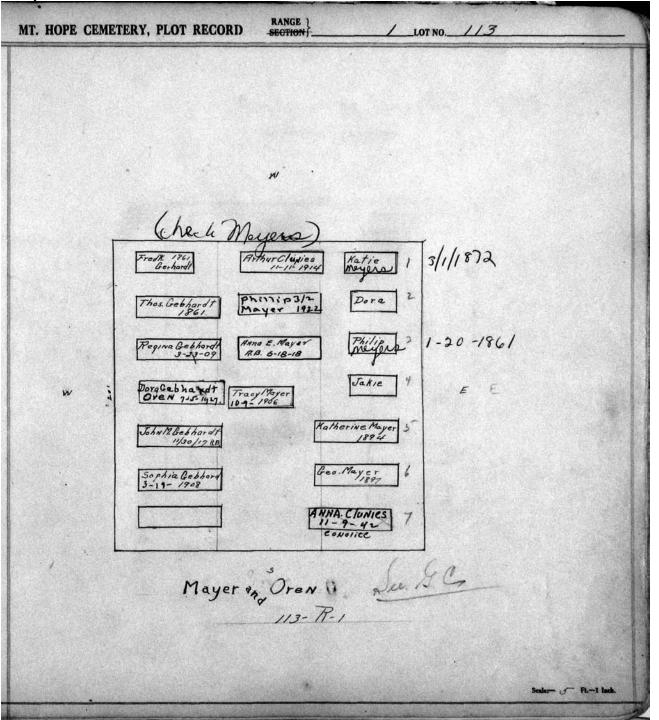
© 2009 Mount Hope Cemetery. Published with permission.



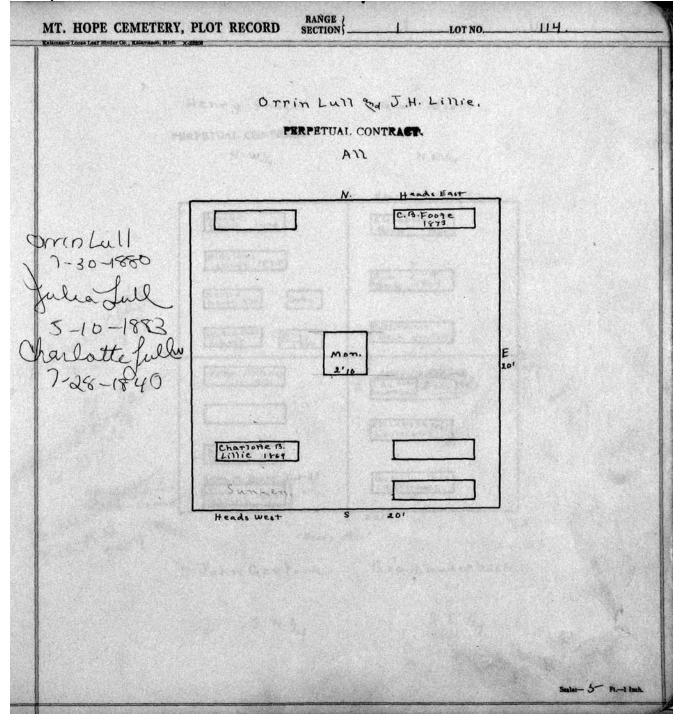
© 2009 Mount Hope Cemetery. Published with permission.



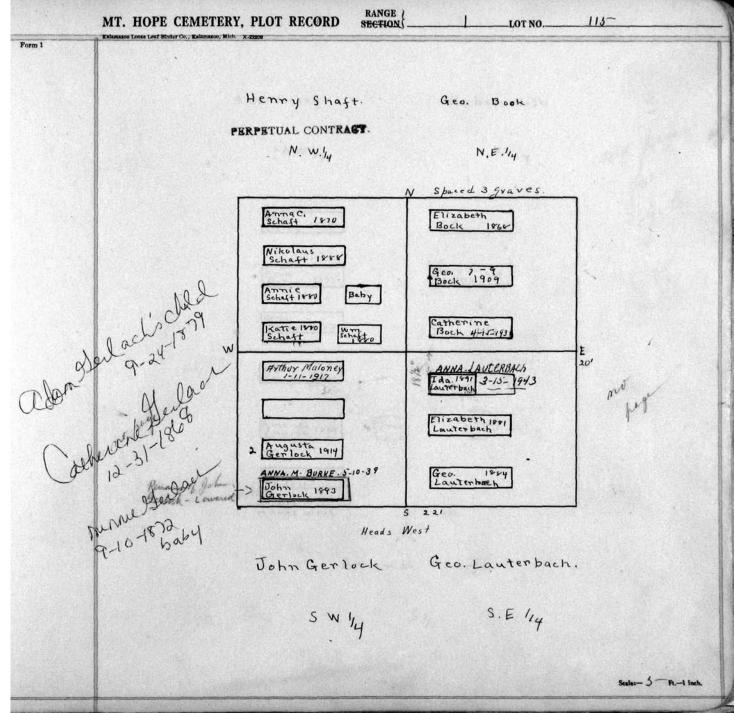
© 2009 Mount Hope Cemetery. Published with permission.



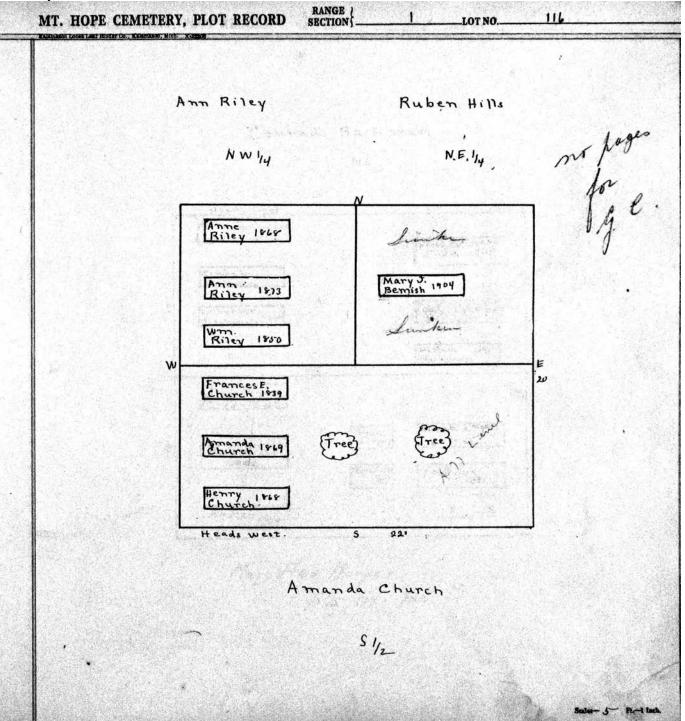
© 2009 Mount Hope Cemetery. Published with permission.



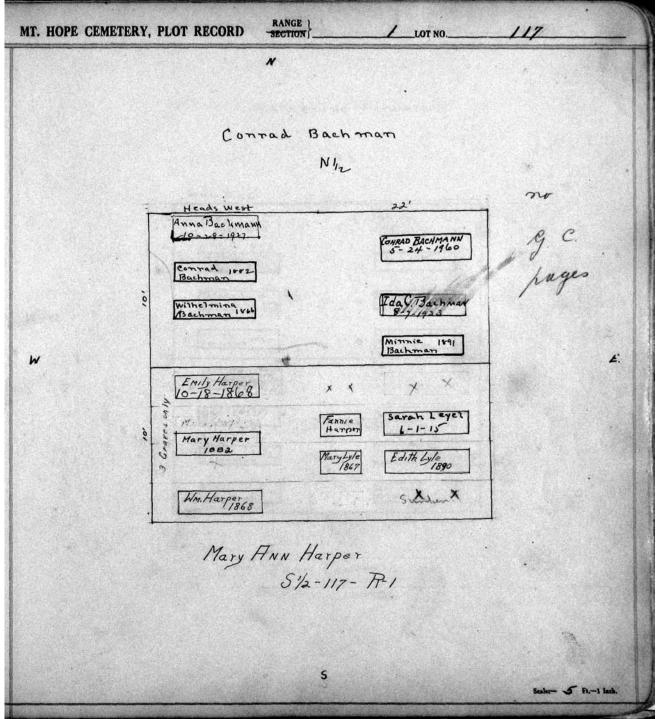
© 2009 Mount Hope Cemetery. Published with permission.



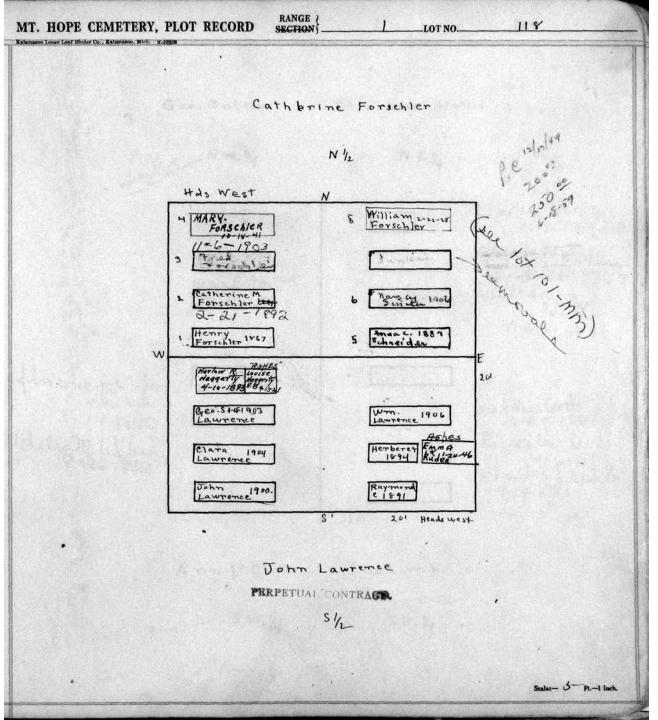
© 2009 Mount Hope Cemetery. Published with permission.



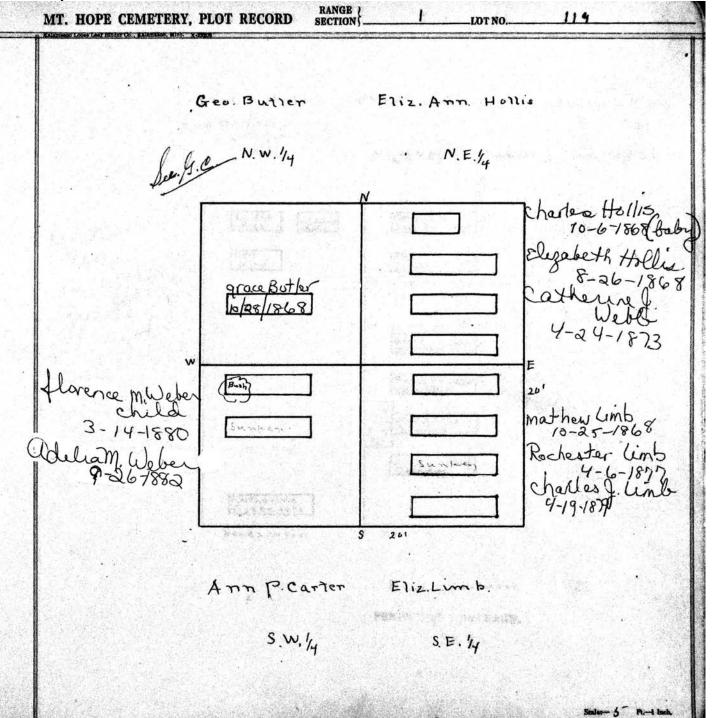
© 2009 Mount Hope Cemetery. Published with permission.



© 2009 Mount Hope Cemetery. Published with permission.

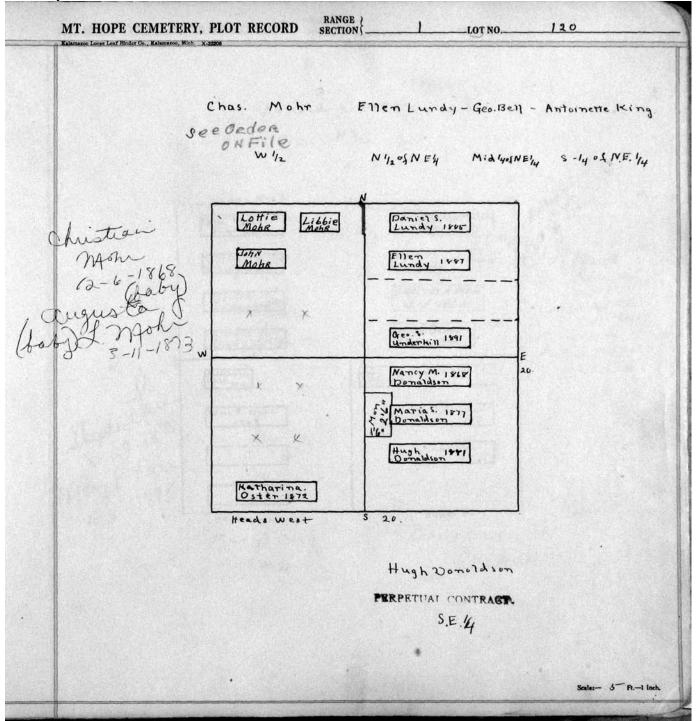


© 2009 Mount Hope Cemetery. Published with permission.

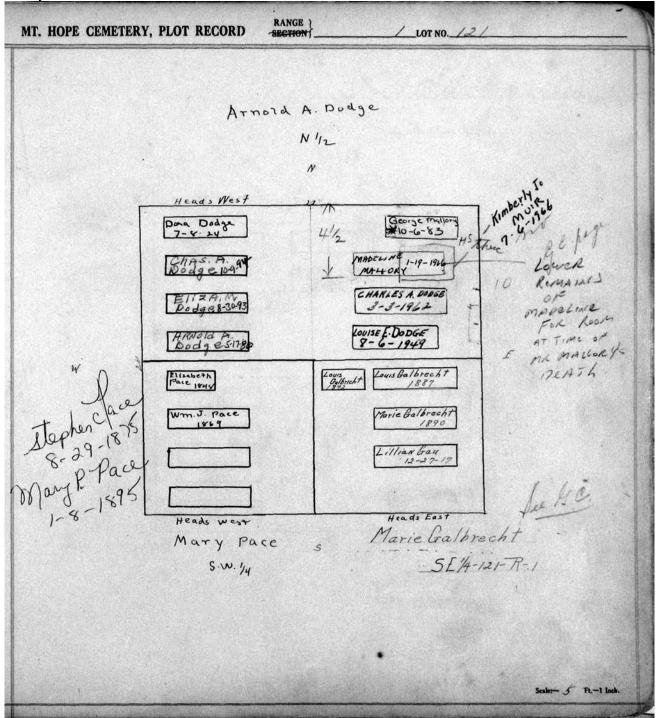


© 2009 Mount Hope Cemetery. Published with permission.

```
Range 1
```

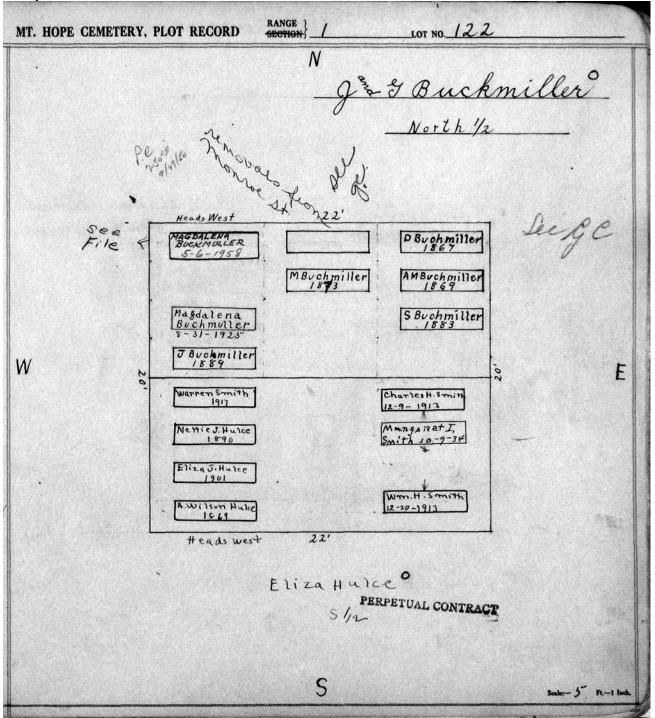


© 2009 Mount Hope Cemetery. Published with permission.

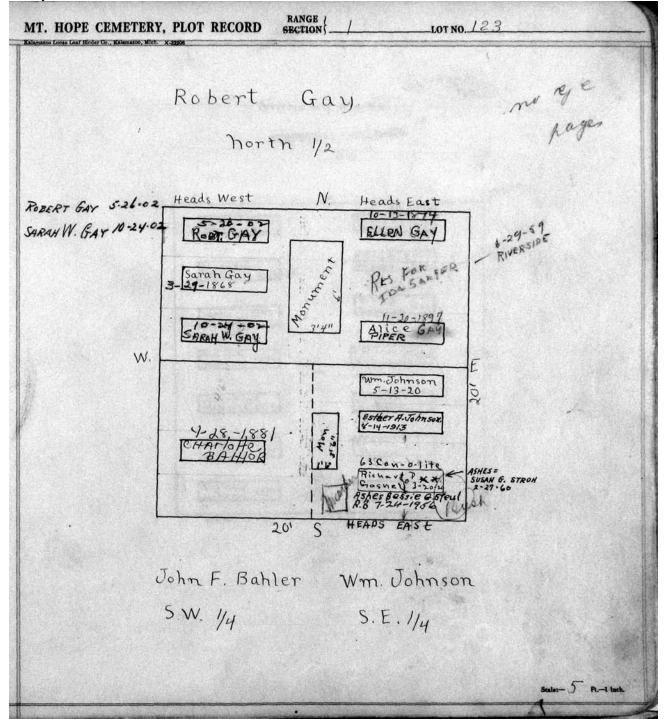


© 2009 Mount Hope Cemetery. Published with permission.

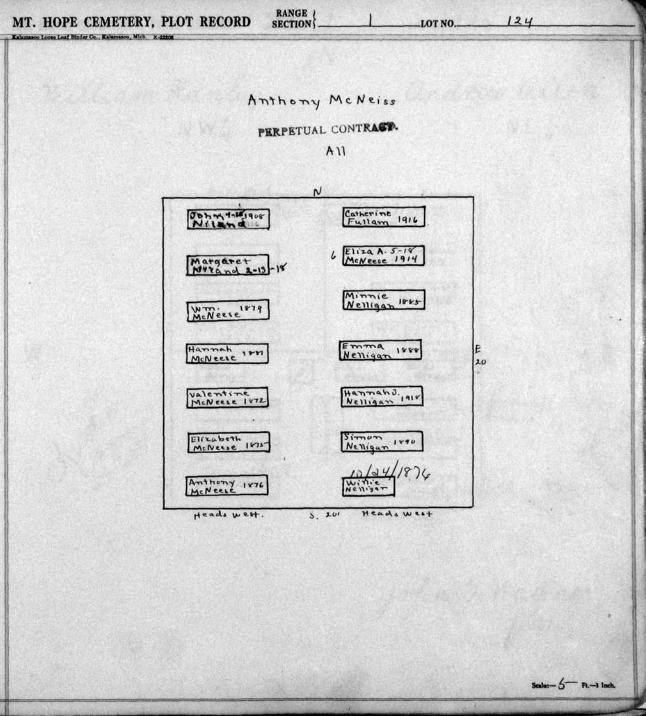
Range 1



© 2009 Mount Hope Cemetery. Published with permission.

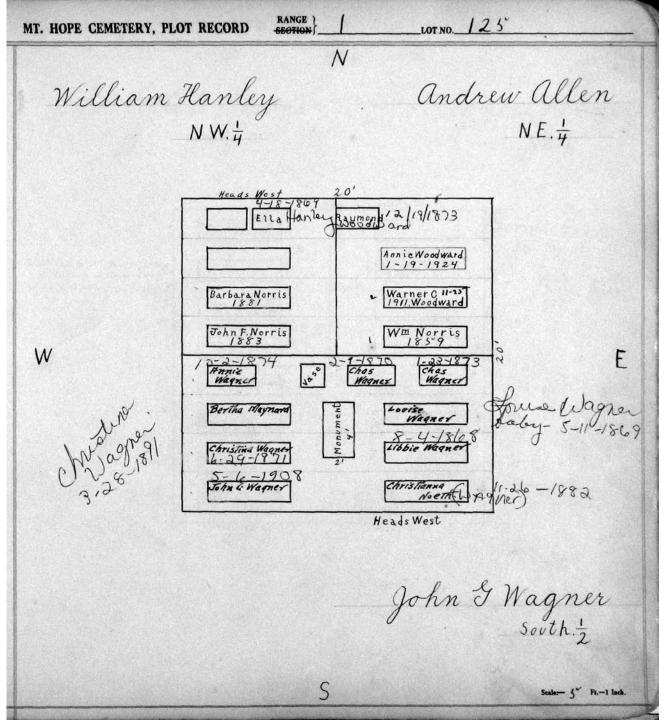


© 2009 Mount Hope Cemetery. Published with permission.

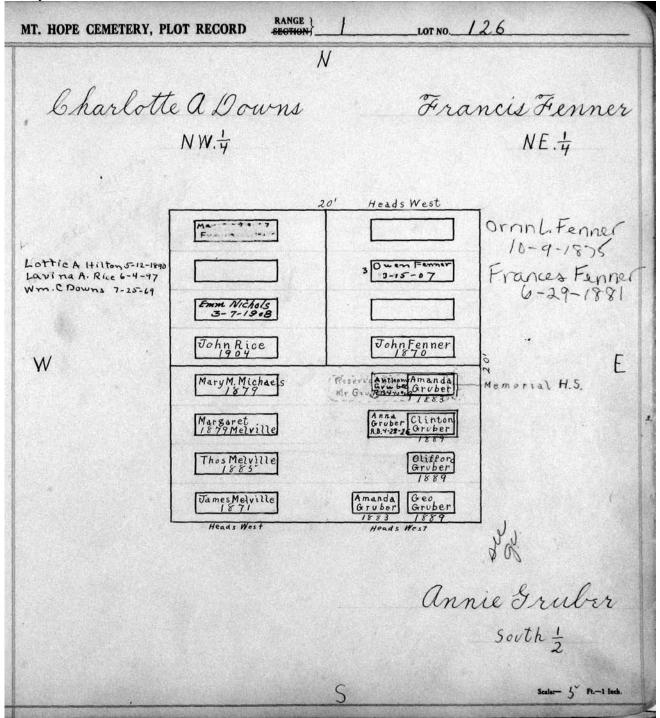


© 2009 Mount Hope Cemetery. Published with permission.

Mount Hope Cemetery



© 2009 Mount Hope Cemetery. Published with permission.

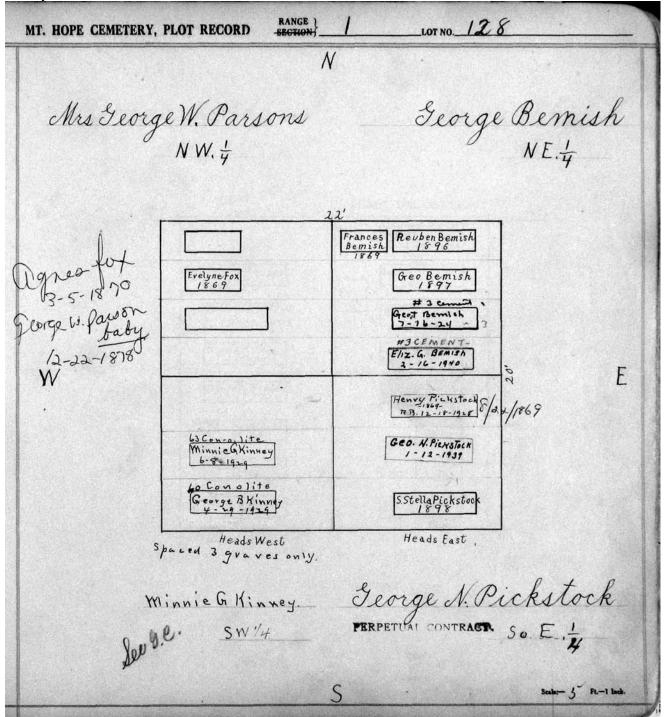


© 2009 Mount Hope Cemetery. Published with permission.

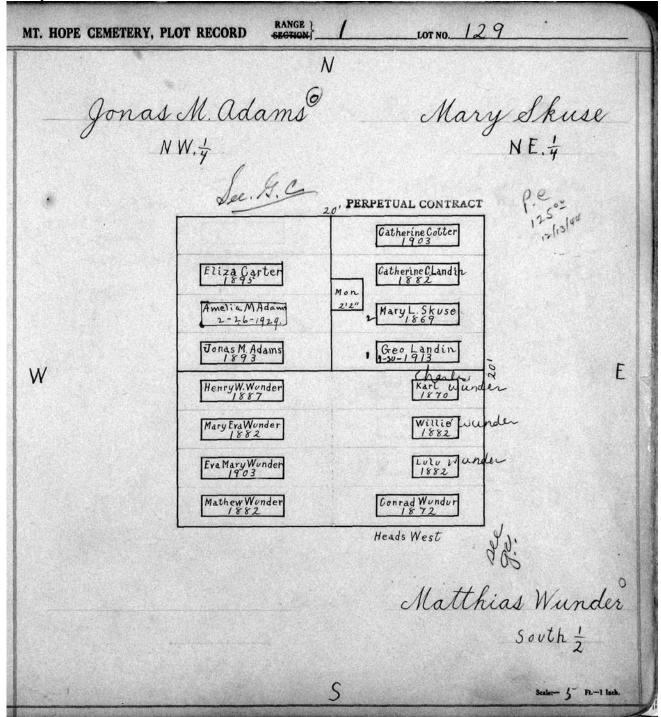
Mount Hope Cemetery

RANGE LOT NO. 127 MT. HOPE CEMETERY, PLOT RECORD N Magadelane Gromer NE. 4 2' Charles J. P. Hutter Michael Bowman NW.4 22' Henry Stark 6-5-09 KartHit Dechard Paul 11 W 10-14-1897 Henry Bauman 6-1-1908 Magdalena 1.893. Gromer Bauman 1922 charlie f. Hatter charlie J. Hatter 8-11-1878 Father Freddie Hutter JohANNA4-28-Hutter 1878 FredkHutter Philip Hutter 1893 AnnaM.Hutter A-29-1910 Ashes MARGARet Hutler CarolineHutter 7-10-40 wich As, KARL L. HUTTER 4-9-1949 Heads West Charles Hutter South. 1/2 S Scaler- 4" Ft.-1 Inch.

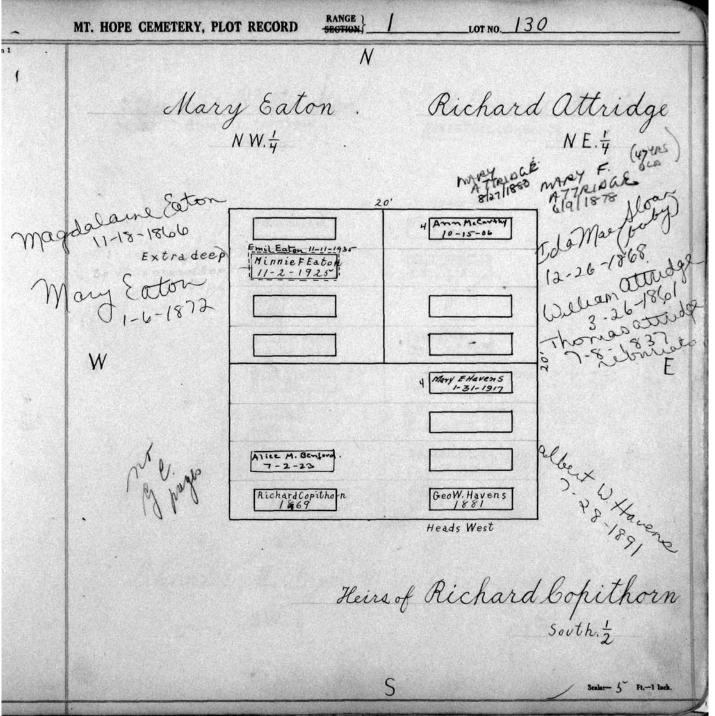
© 2009 Mount Hope Cemetery. Published with permission.



© 2009 Mount Hope Cemetery. Published with permission.

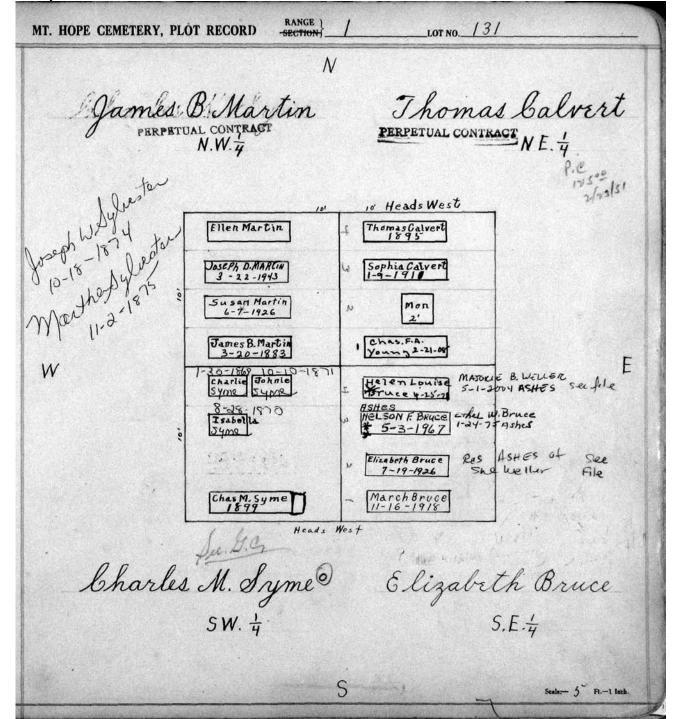


© 2009 Mount Hope Cemetery. Published with permission.

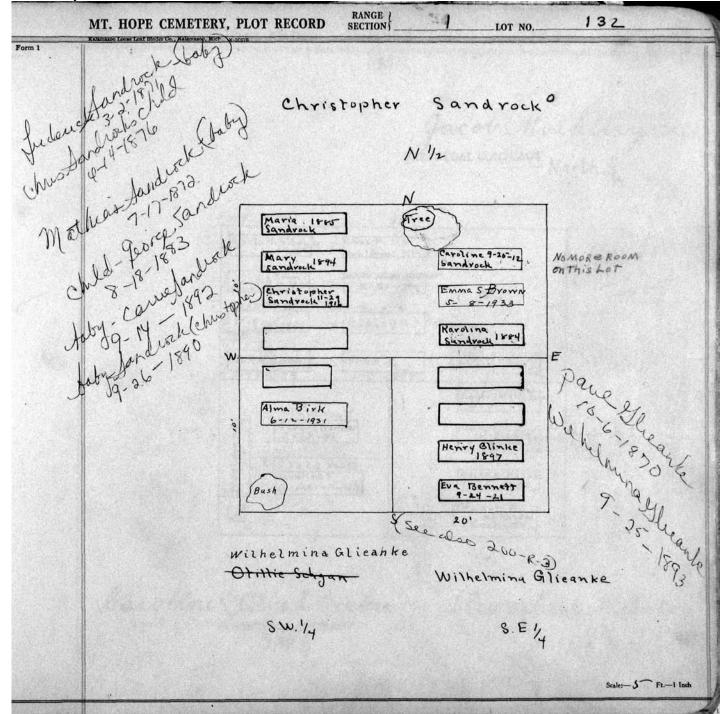


© 2009 Mount Hope Cemetery. Published with permission.

Mount Hope Cemetery



© 2009 Mount Hope Cemetery. Published with permission.

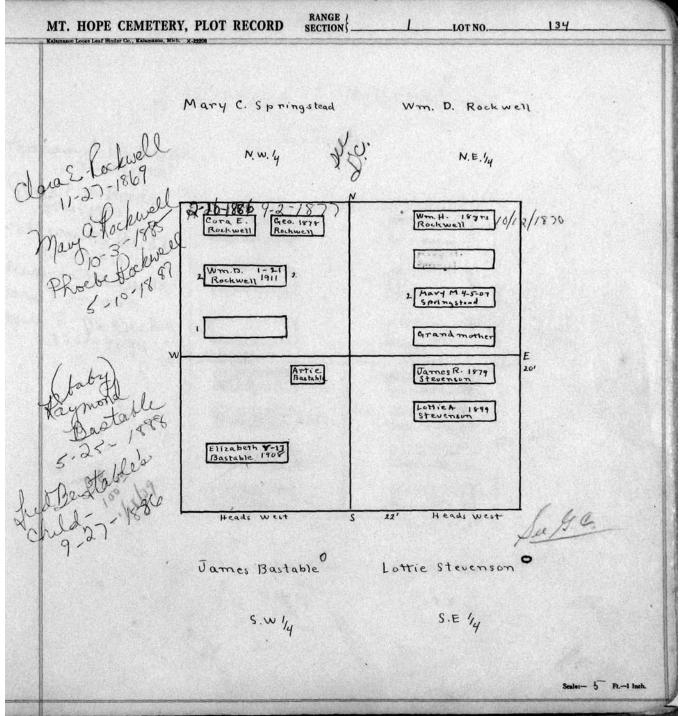


© 2009 Mount Hope Cemetery. Published with permission.

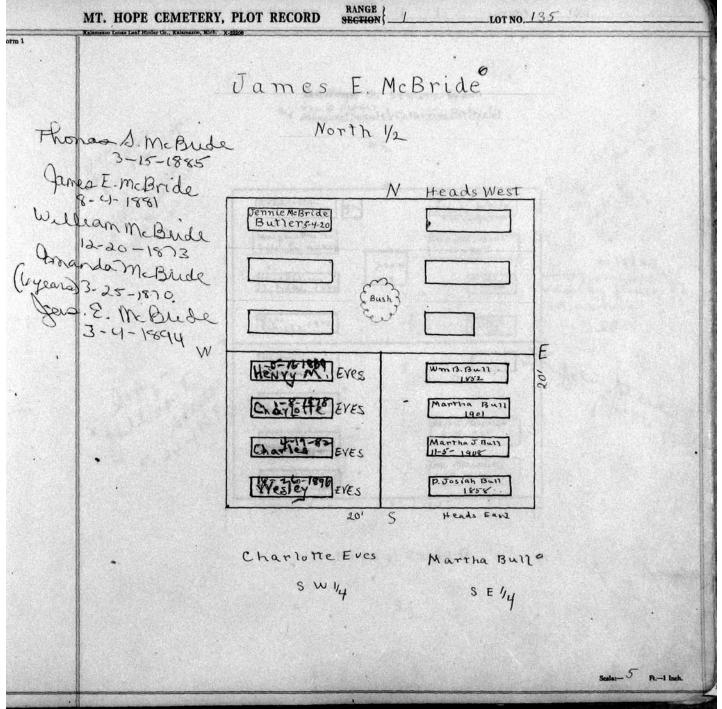
Mount Hope Cemetery

RANGE | LOT NO. 133 MT. HOPE CEMETERY, PLOT RECORD N Jacob Muchlbyer PERPETUAL CONTRACT North. 1/2 Heads west 22' Agusta Muhlbeyer 1-28-1920 Chas. F. 1-25 pe. 12 MuhlBeyer 1125 5000 1-57 2-20-1964 3 Jacobin, 11 MARY ANNE-BIEFK & 6 Ripley 9-11-1904 Wife, -1891 10 John Jacob M. JJohn J. steve 9 -18-1889 7-12-1899 W E Robert Me Mahon 2-6-07 Slatevault * Ashes. W.ef Center date Vallt AlbertGerber 2-18-08 2 4 Charlotte E Me Mahon CharlotteMemation 10-25 157 en 6-1-1931 7737-3-1931. Ashes SAdie Eldridge 3-6-51 Fast of conter 751 ate Vault Mon Edith M& Mahon 3 1-26-1900 Caroline F Gerber 4-12-192 StewART A. MEMANON 3.5 Space 2 Cont Carolinez albert Gerber See Register PERPETUAL CONTRACT. S.W. 4 Stewart a & M^eMahon 5, E. 4 S Scale:- 5 FL-1 lach.

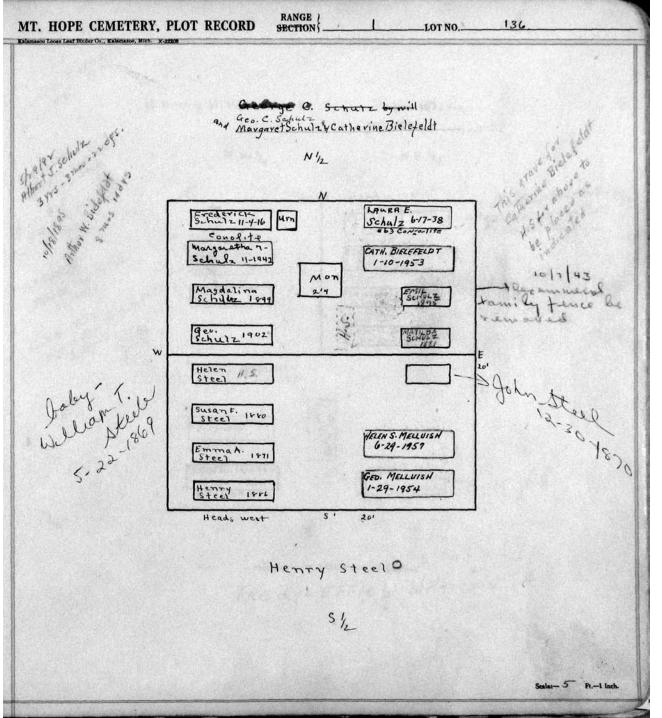
© 2009 Mount Hope Cemetery. Published with permission.



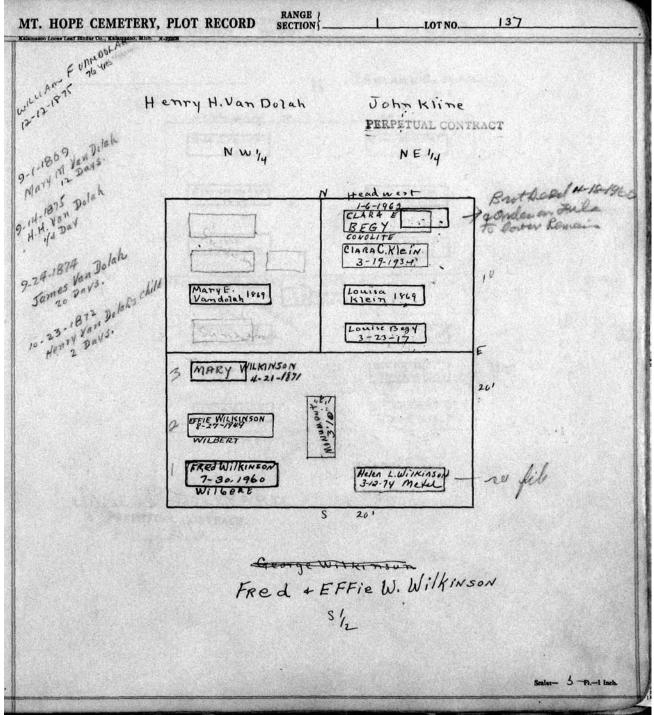
© 2009 Mount Hope Cemetery. Published with permission.



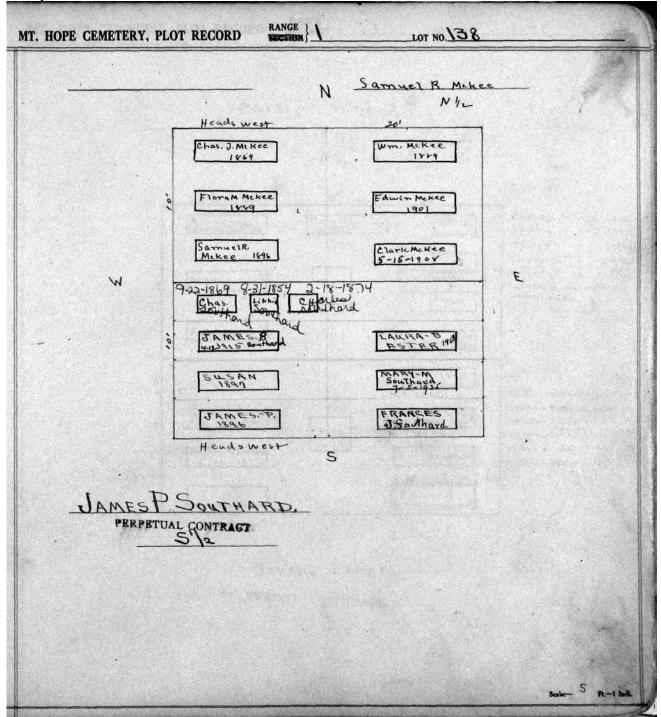
© 2009 Mount Hope Cemetery. Published with permission.



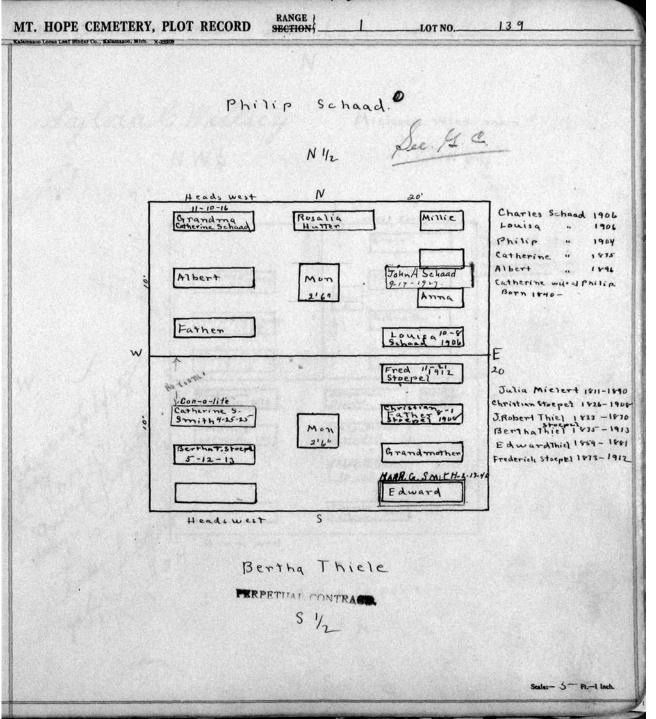
© 2009 Mount Hope Cemetery. Published with permission.



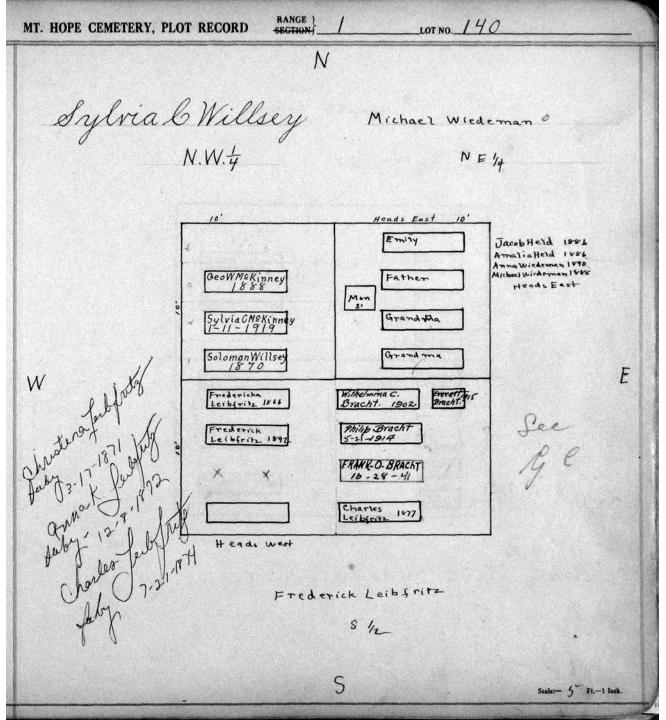
© 2009 Mount Hope Cemetery. Published with permission.



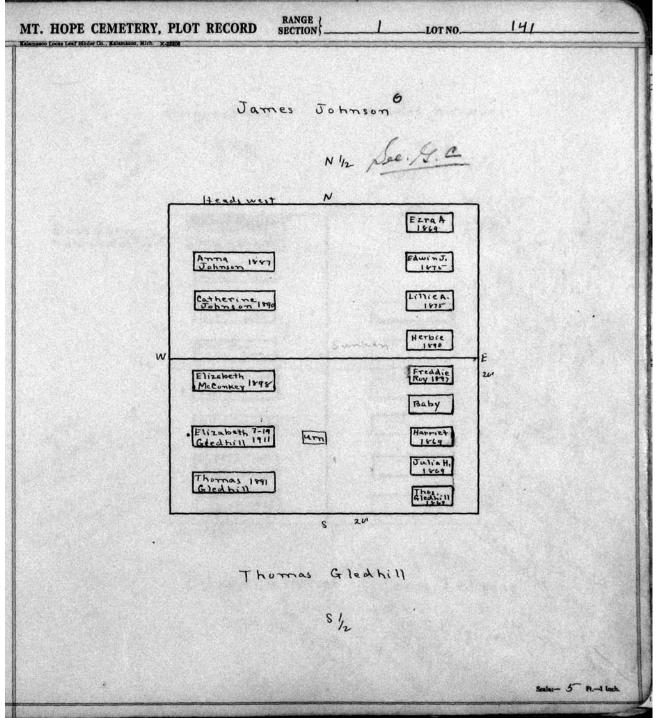
© 2009 Mount Hope Cemetery. Published with permission.



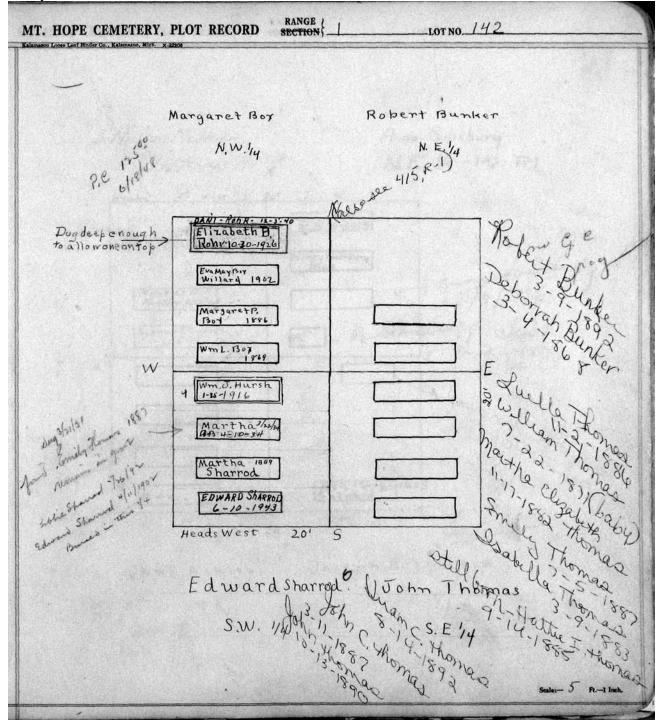
© 2009 Mount Hope Cemetery. Published with permission.



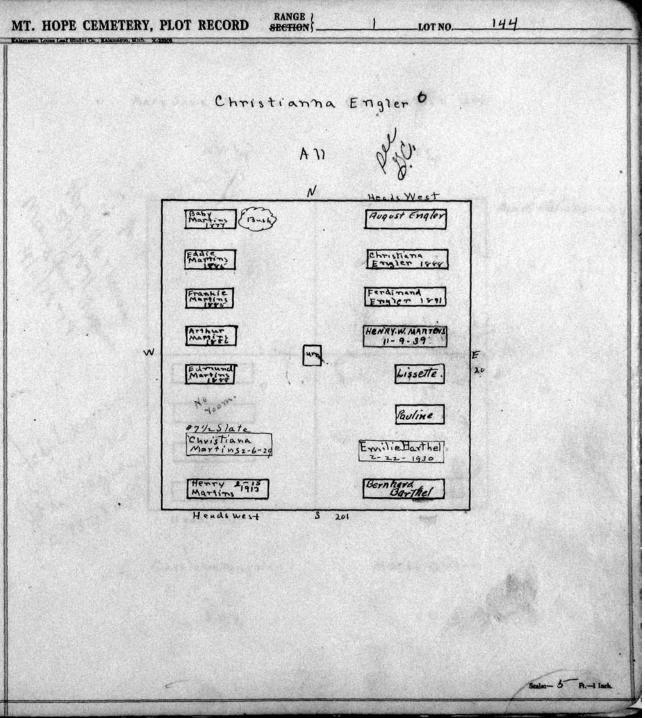
© 2009 Mount Hope Cemetery. Published with permission.



© 2009 Mount Hope Cemetery. Published with permission.

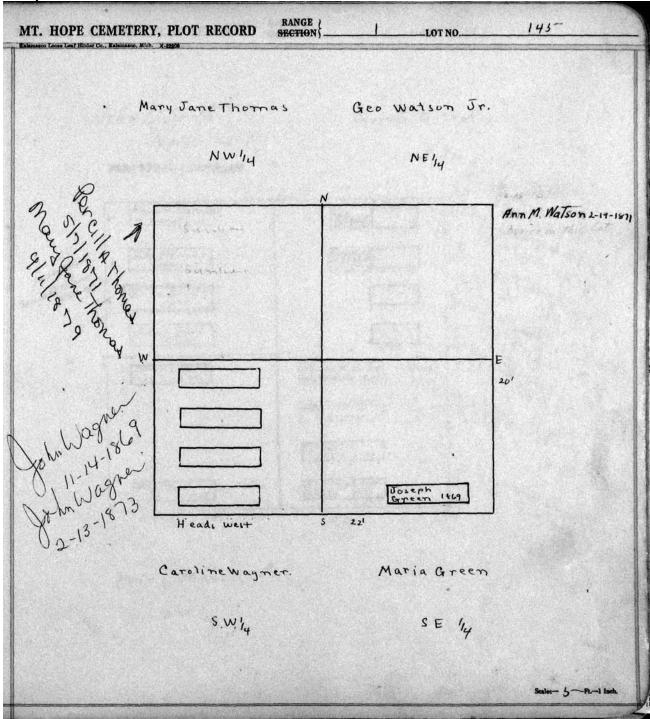


© 2009 Mount Hope Cemetery. Published with permission.

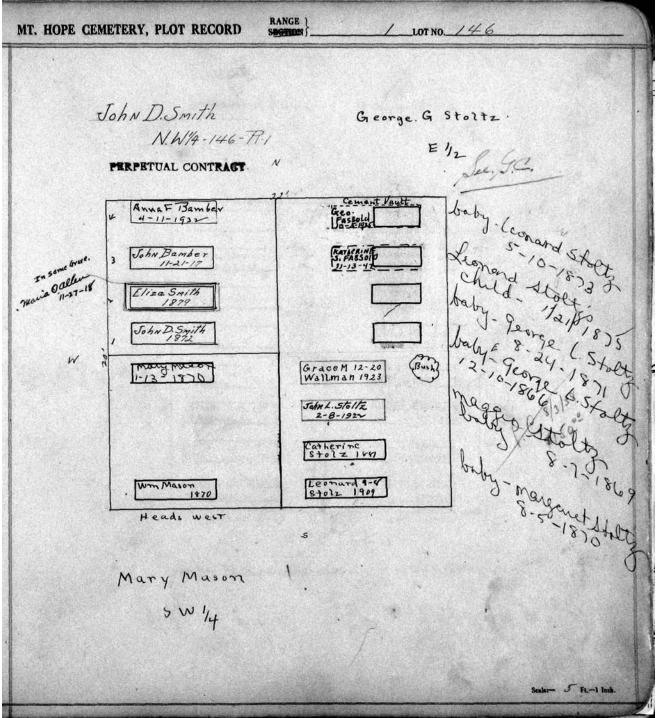


© 2009 Mount Hope Cemetery. Published with permission.

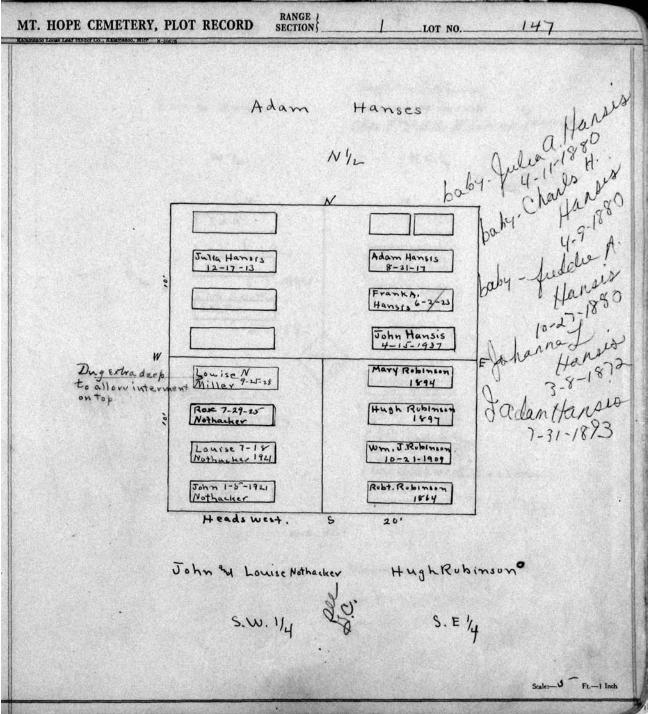
Range 1



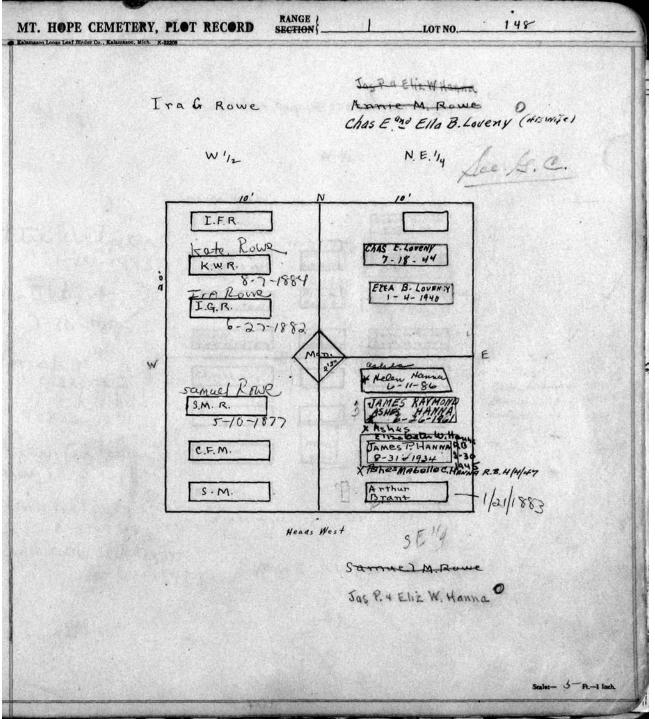
© 2009 Mount Hope Cemetery. Published with permission.



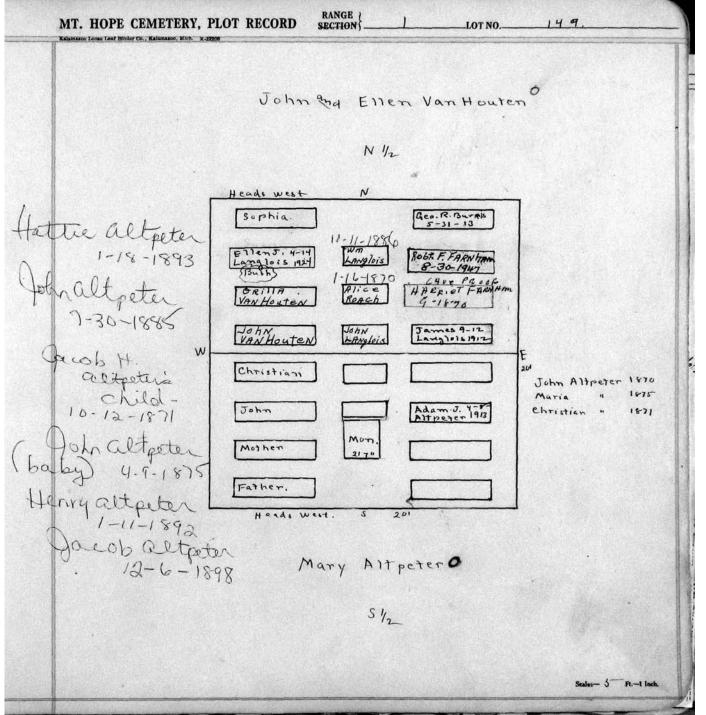
© 2009 Mount Hope Cemetery. Published with permission.



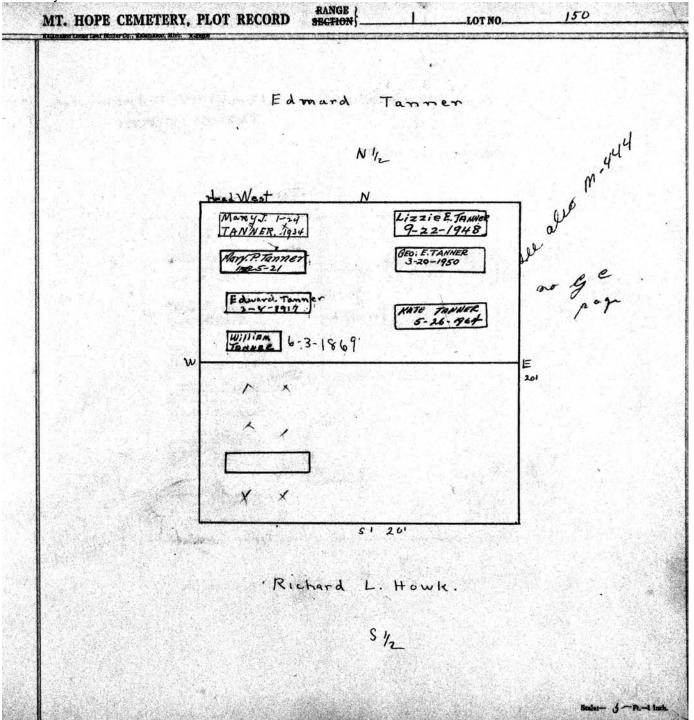
© 2009 Mount Hope Cemetery. Published with permission.



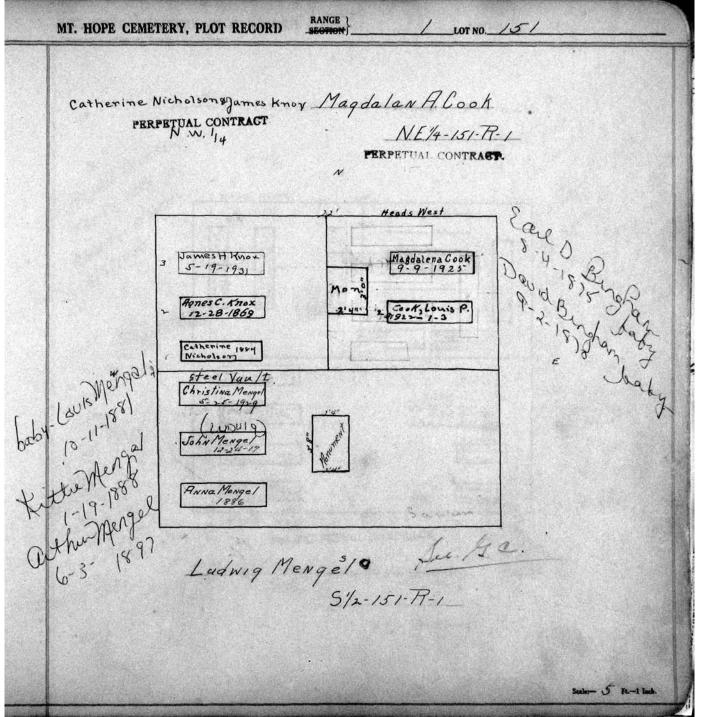
© 2009 Mount Hope Cemetery. Published with permission.



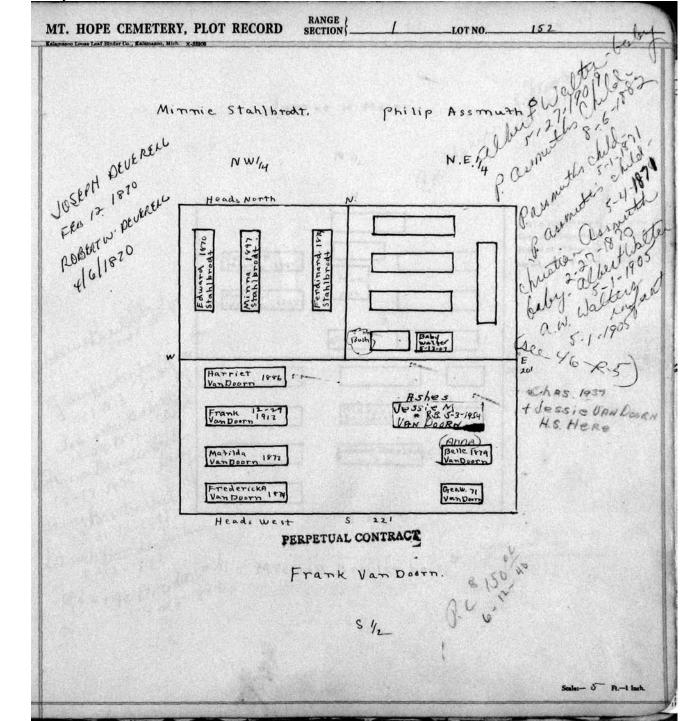
© 2009 Mount Hope Cemetery. Published with permission.




© 2009 Mount Hope Cemetery. Published with permission.



© 2009 Mount Hope Cemetery. Published with permission.



© 2009 Mount Hope Cemetery. Published with permission.



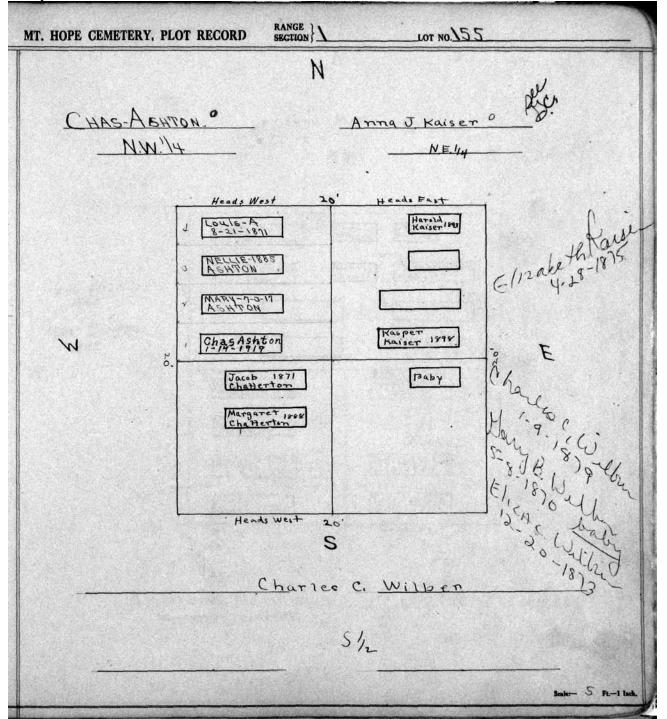
© 2009 Mount Hope Cemetery. Published with permission.

RANGE 154 MT. HOPE CEMETERY, PLOT RECORD LOT NO ... too Locas Last Binder Co., Kalamatov, Mitth 2.3581 Flora A. Morrison James Sinclair PERPETUAL CONTRACT. N.E. 4 N.W. 4 Heads West N 10' 10' John B. Sinclair 1869 Jannett Lisle 1871 3 Annie Sinclair 1876 Rebt. Sinclair 12-23-1914 E Edund Statter HEDMAN C. Halter Christian Wallers 1901 8 8 Sophia Walters 6-5-1919 20' Christian Walter South 2 Scales- 5 Ft.-1 Inch

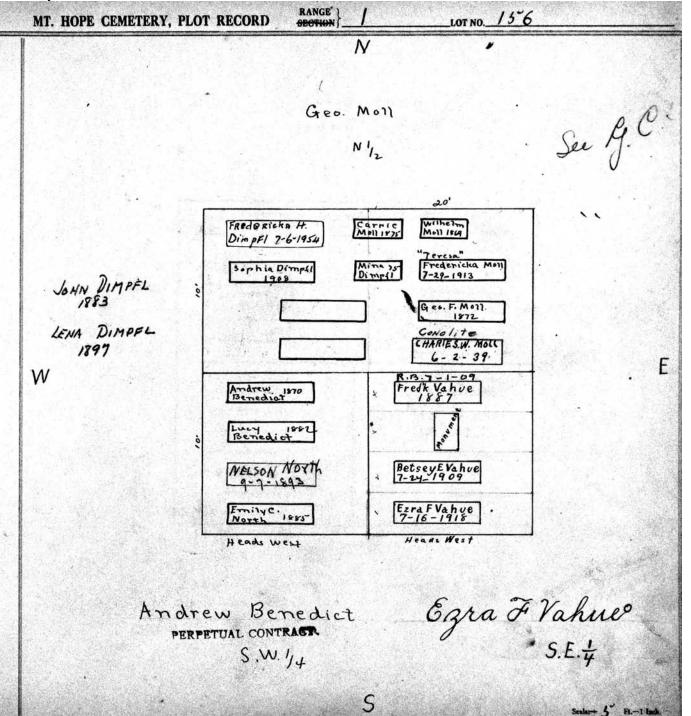
© 2009 Mount Hope Cemetery. Published with permission.

Mount Hope Cemetery

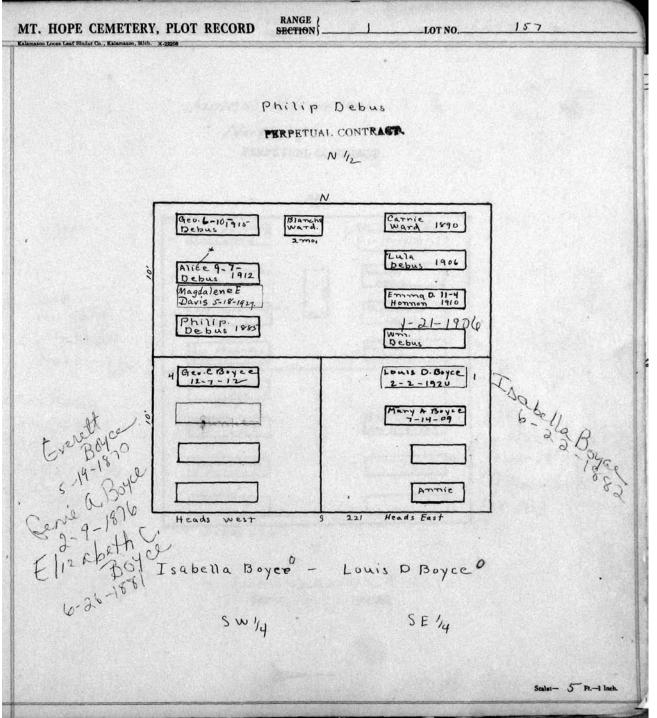
Range 1



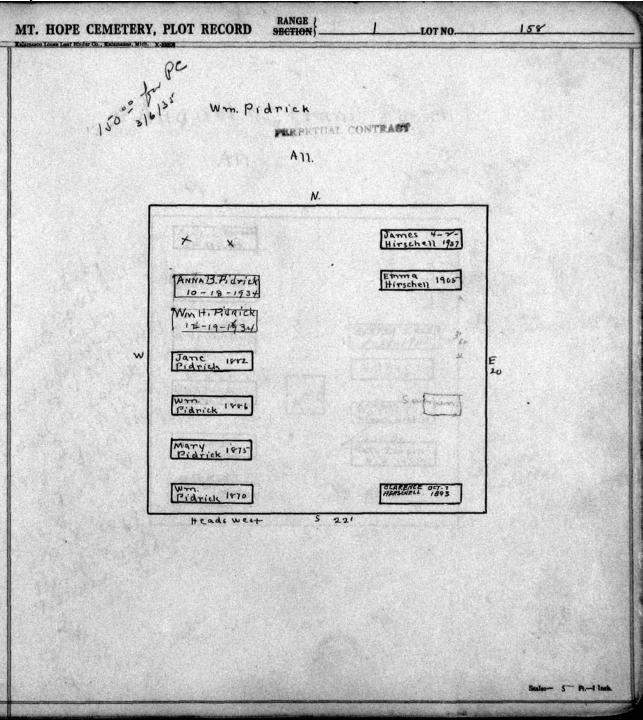
© 2009 Mount Hope Cemetery. Published with permission.



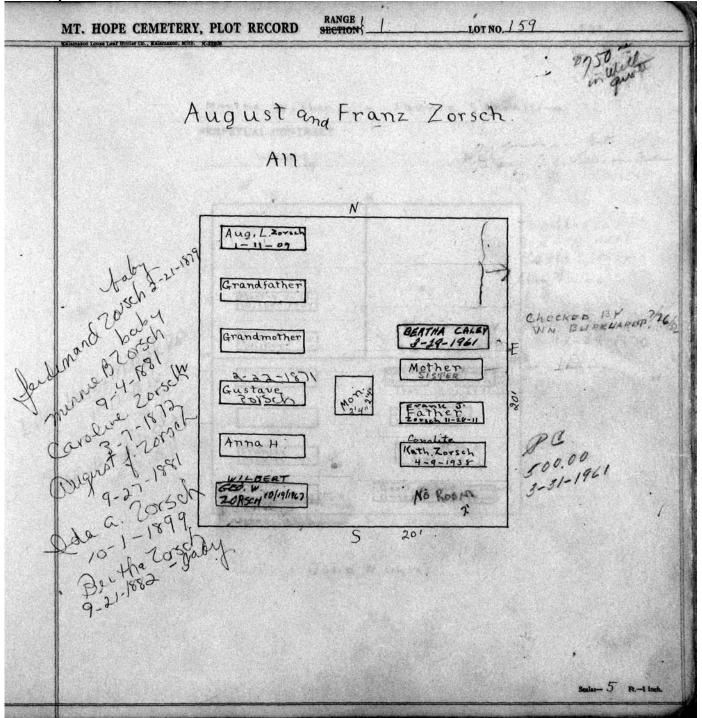
© 2009 Mount Hope Cemetery. Published with permission.



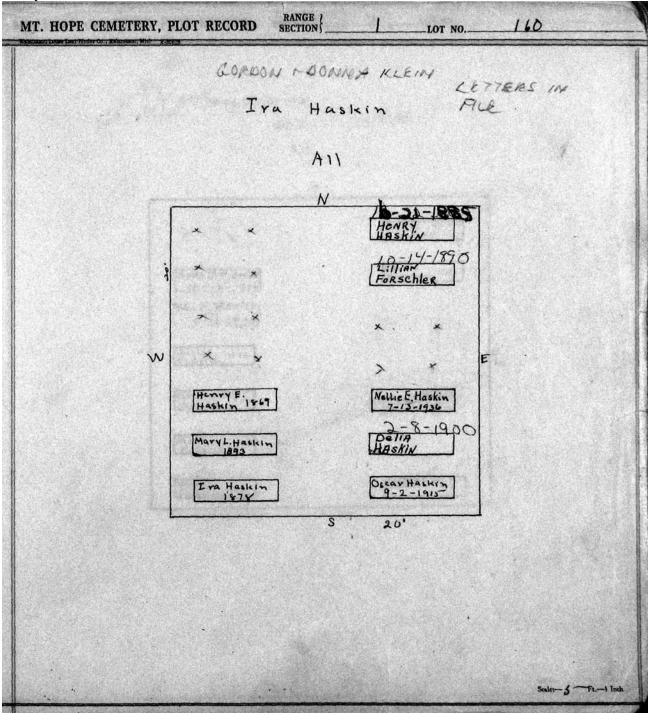
© 2009 Mount Hope Cemetery. Published with permission.



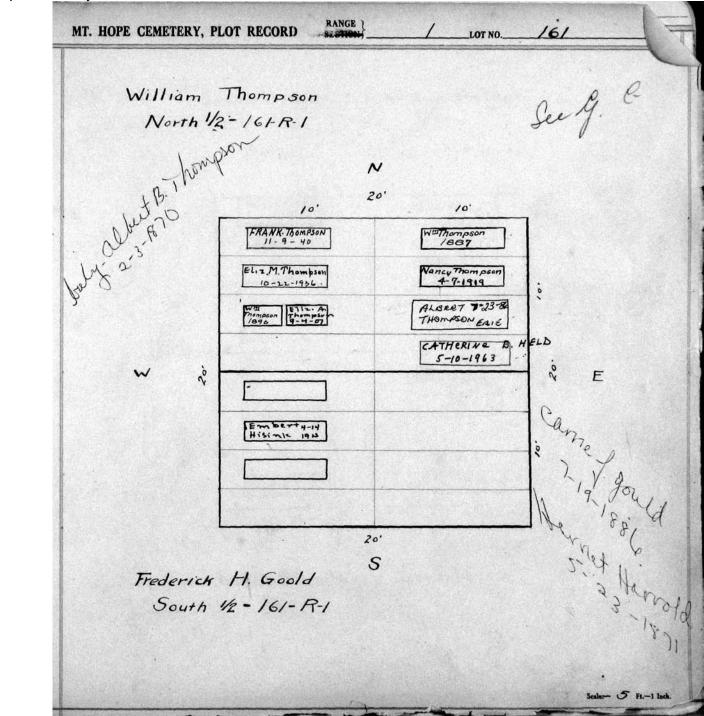
© 2009 Mount Hope Cemetery. Published with permission.



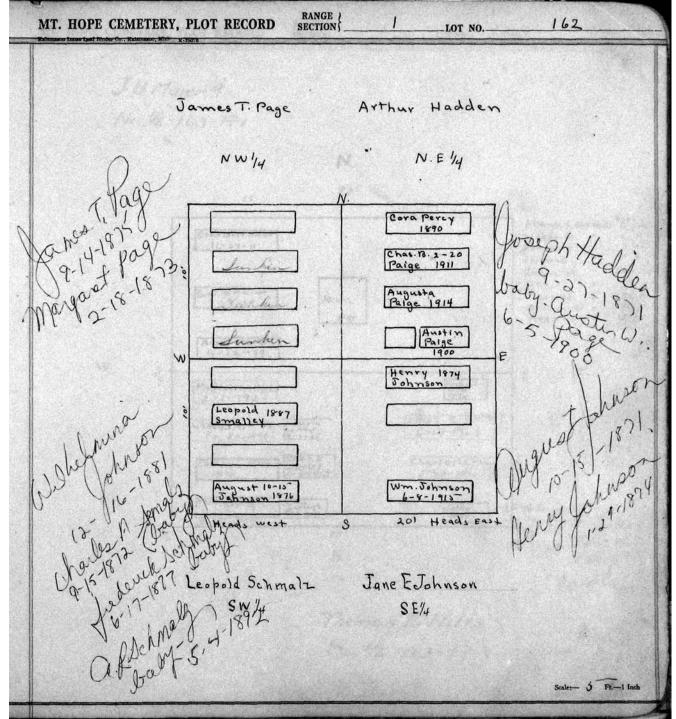
© 2009 Mount Hope Cemetery. Published with permission.



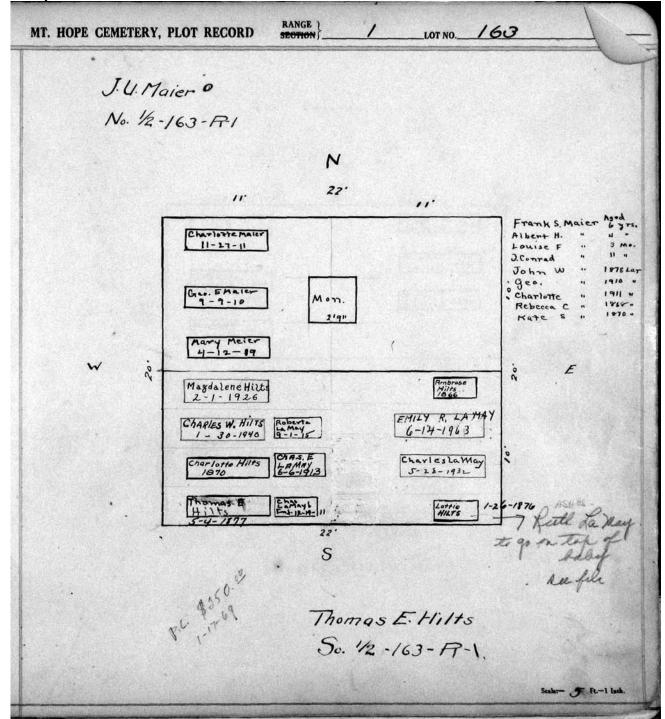
© 2009 Mount Hope Cemetery. Published with permission.



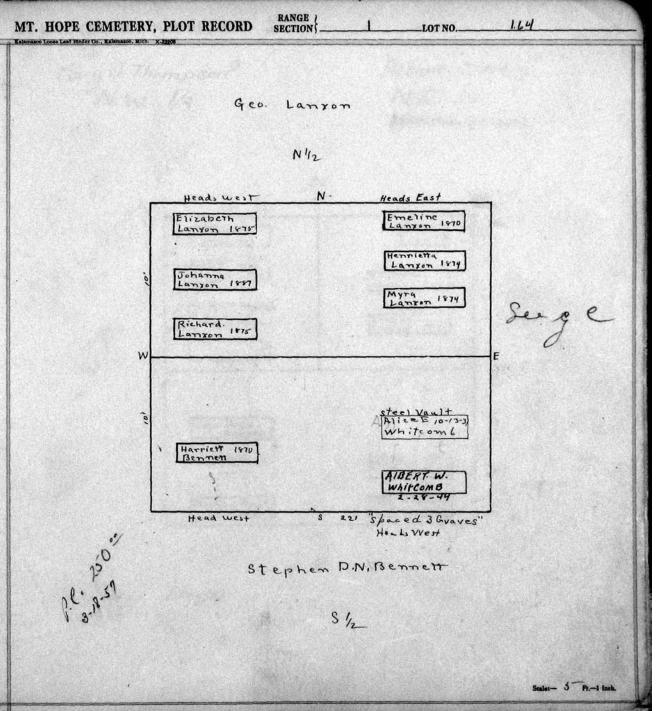
© 2009 Mount Hope Cemetery. Published with permission.



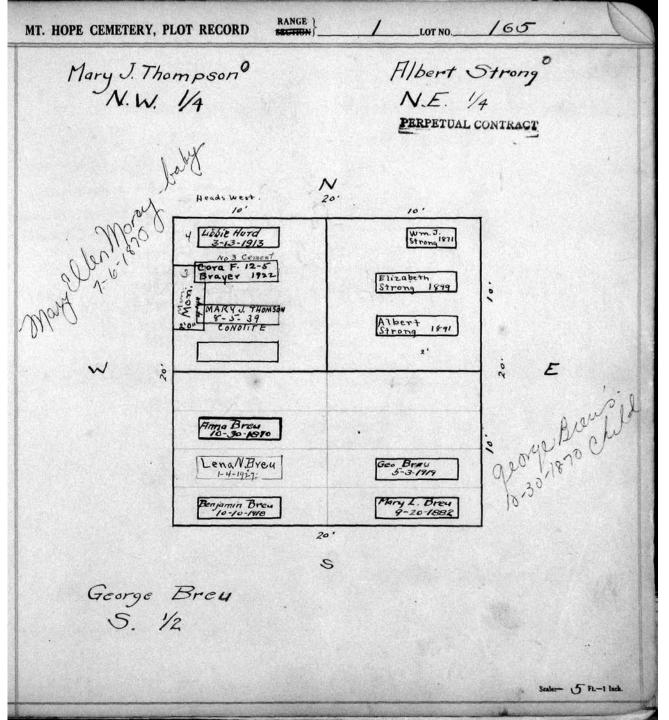
© 2009 Mount Hope Cemetery. Published with permission.



© 2009 Mount Hope Cemetery. Published with permission.



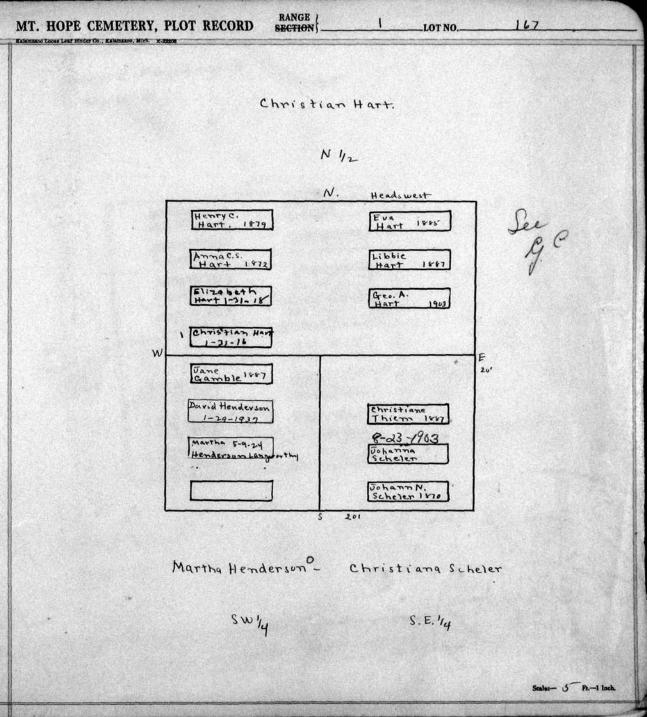
© 2009 Mount Hope Cemetery. Published with permission.



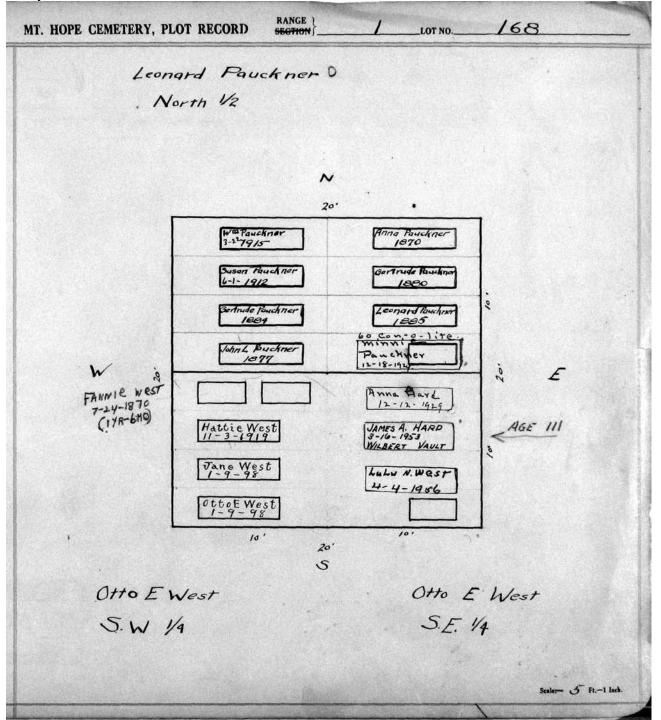
© 2009 Mount Hope Cemetery. Published with permission.

MT. HOPE CEMETERY, PLOT RECORD	RANGE LOT NO. 166
Ludwick Ziegler N.W. 1/4 Mary M. Zlegler 3-2-1874 Infant Fridenial Edward Zeigler 1879	N.E.14-166-TR-1
Jarrant Sahrah P. Zieglen 7-9-1893 Magdel: n 2-9-1893 Magdel: n 1 Zieglen 1897 N Ludwick: 1 Zieglen 3-2-10 N Ludwis 1870 Ludwis 1872 Ludwis 1872 Lina 5 Gough 9-11-1924 Henry W Schrolf	Lours Terting 1840 Catherine Terting G-7-18 David C. Dunn 12-2-1935 Frank Braum 9-24-16 Frank Braum 9-24-16 Frank Schroth G-8-1932 Fred Indenson 10-10-1946 Minnie C. S- Anderson 17-20
5 Kenry Schroth South ½ South ½	

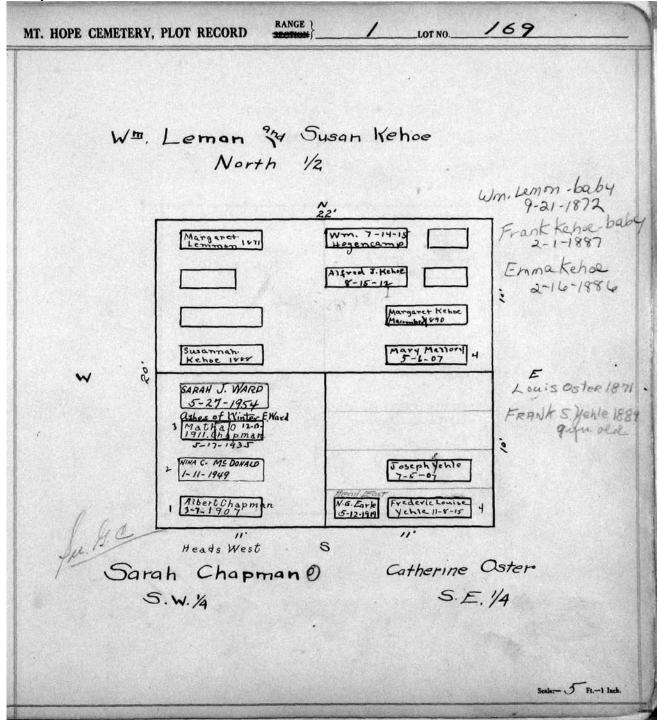
© 2009 Mount Hope Cemetery. Published with permission.



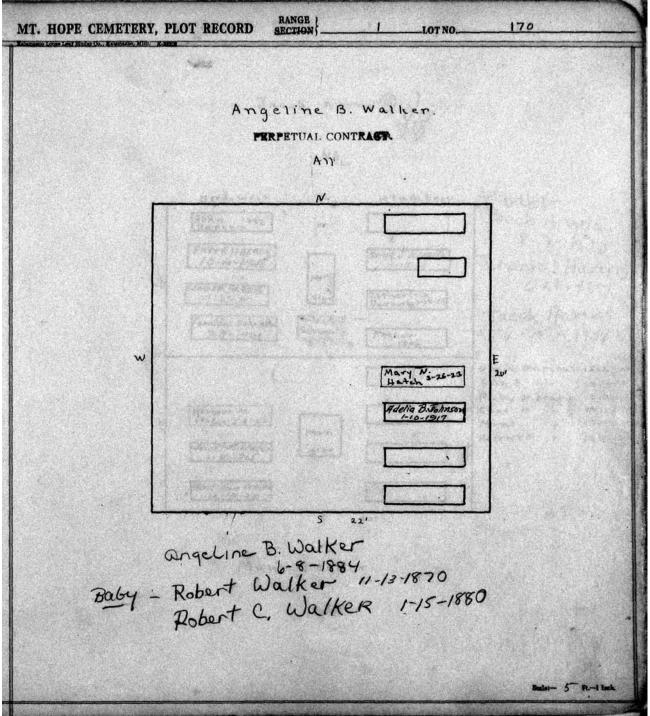
© 2009 Mount Hope Cemetery. Published with permission.



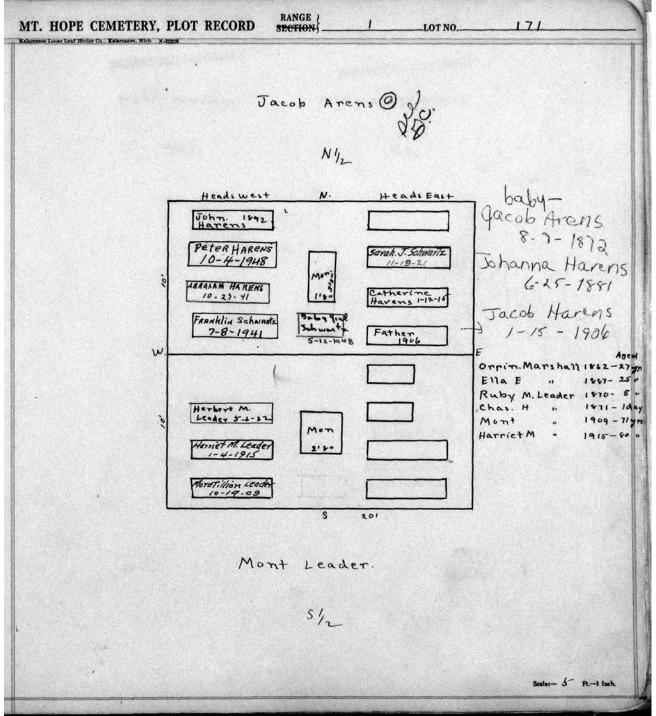
© 2009 Mount Hope Cemetery. Published with permission.



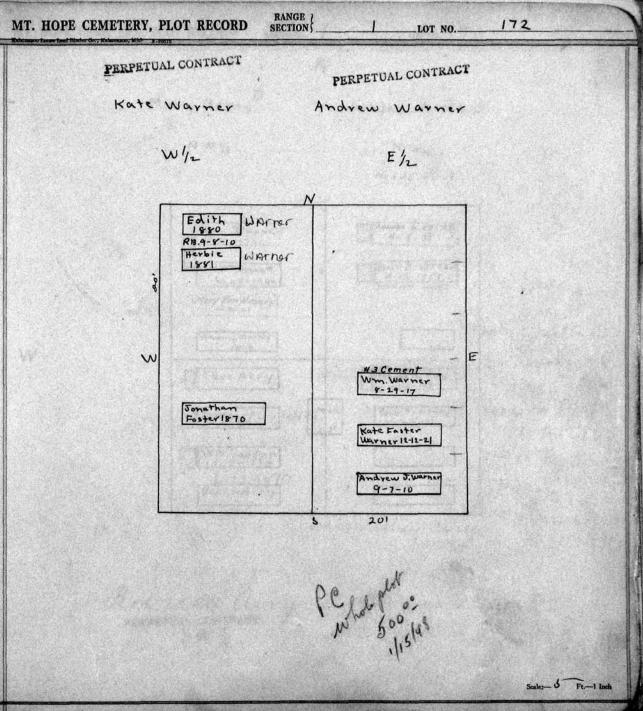
© 2009 Mount Hope Cemetery. Published with permission.



© 2009 Mount Hope Cemetery. Published with permission.

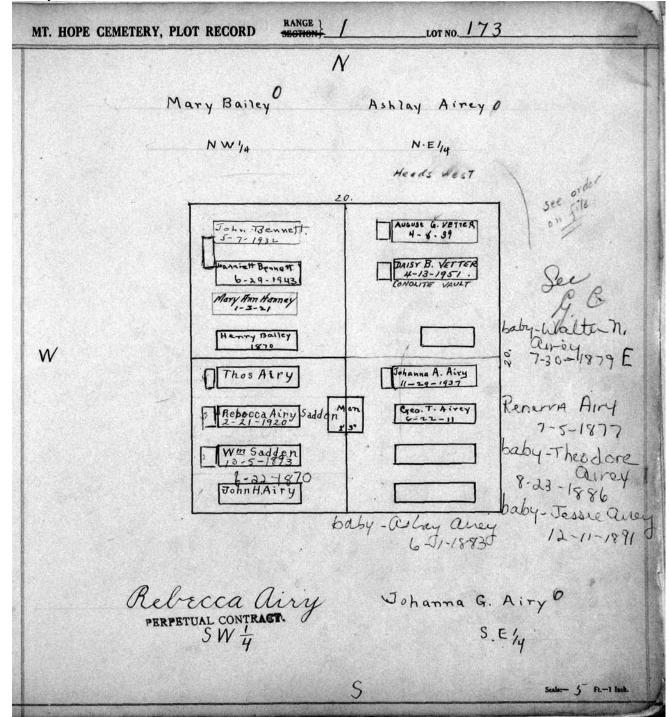


© 2009 Mount Hope Cemetery. Published with permission.

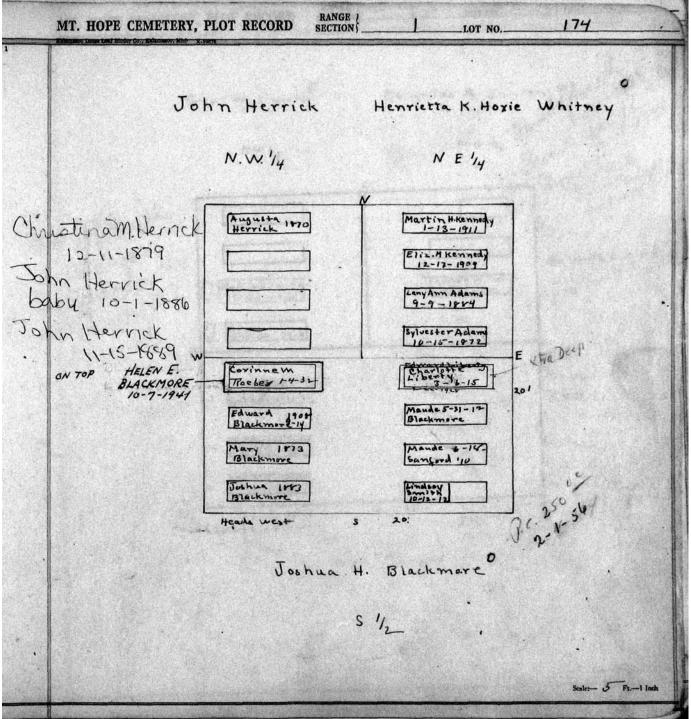


© 2009 Mount Hope Cemetery. Published with permission.

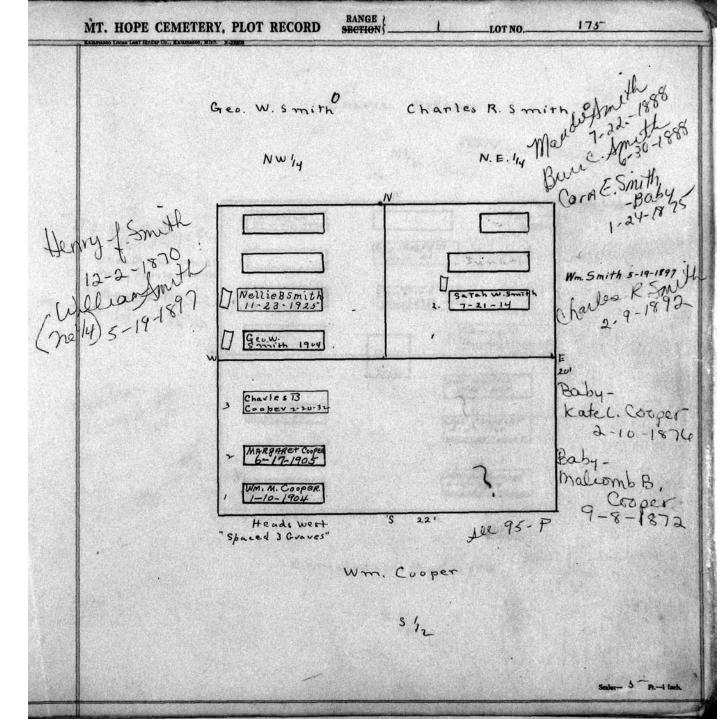
Mount Hope Cemetery



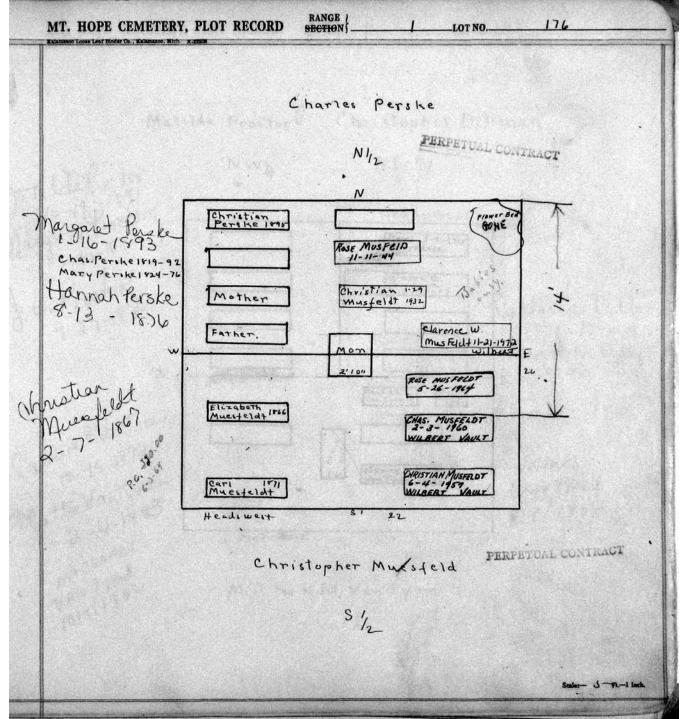
© 2009 Mount Hope Cemetery. Published with permission.



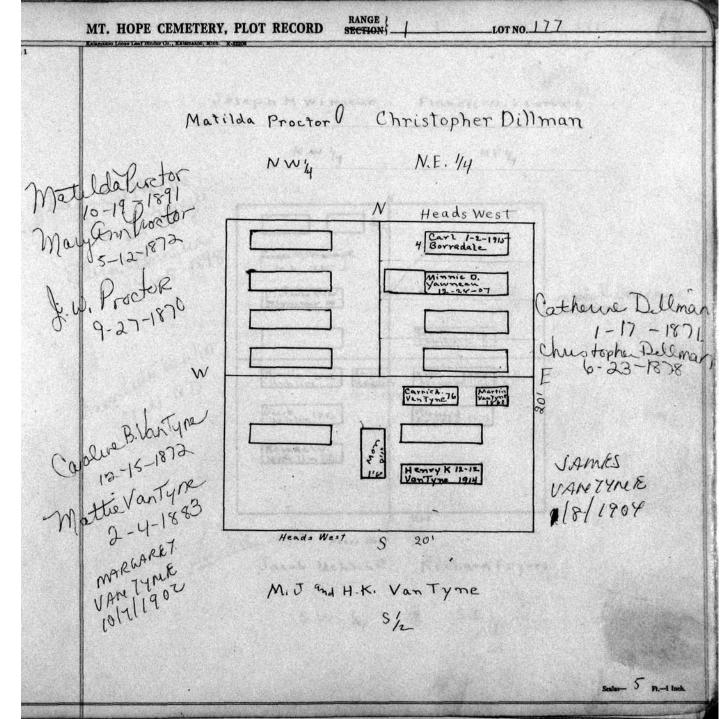
© 2009 Mount Hope Cemetery. Published with permission.



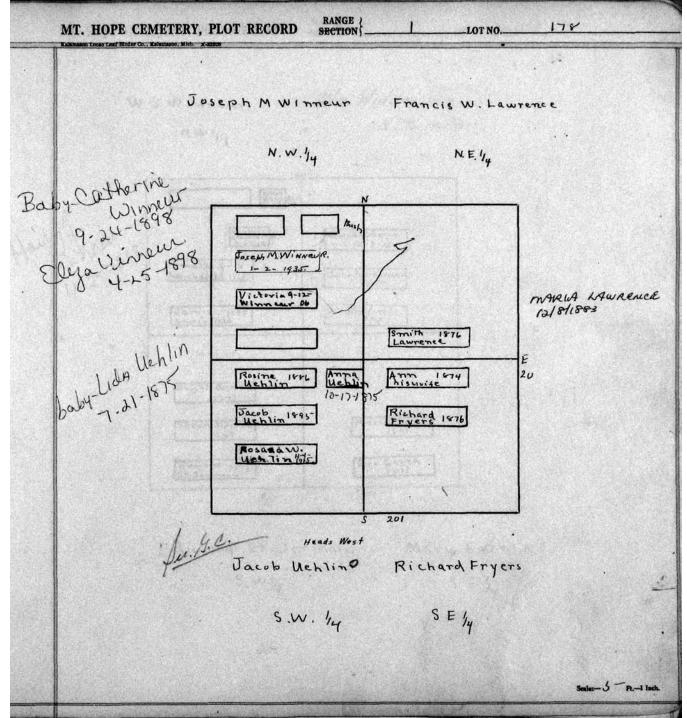
© 2009 Mount Hope Cemetery. Published with permission.



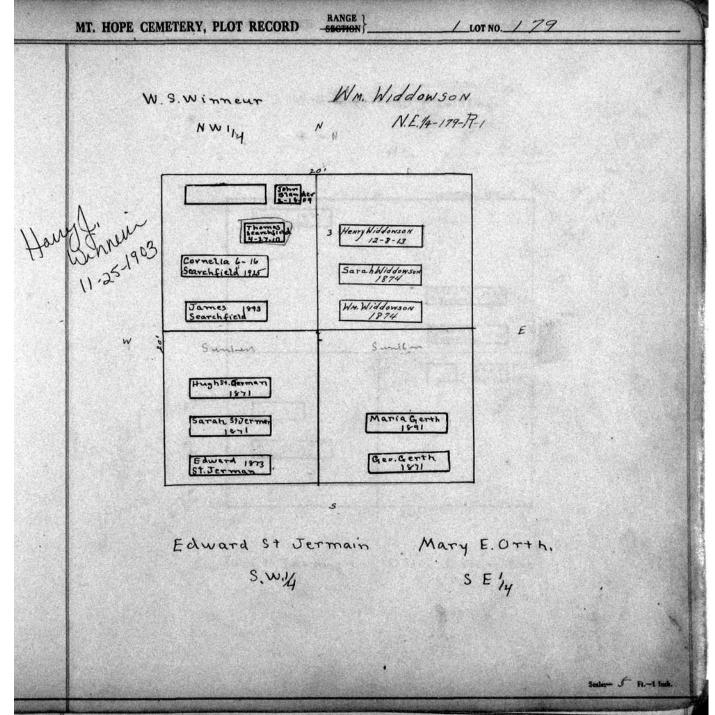
© 2009 Mount Hope Cemetery. Published with permission.



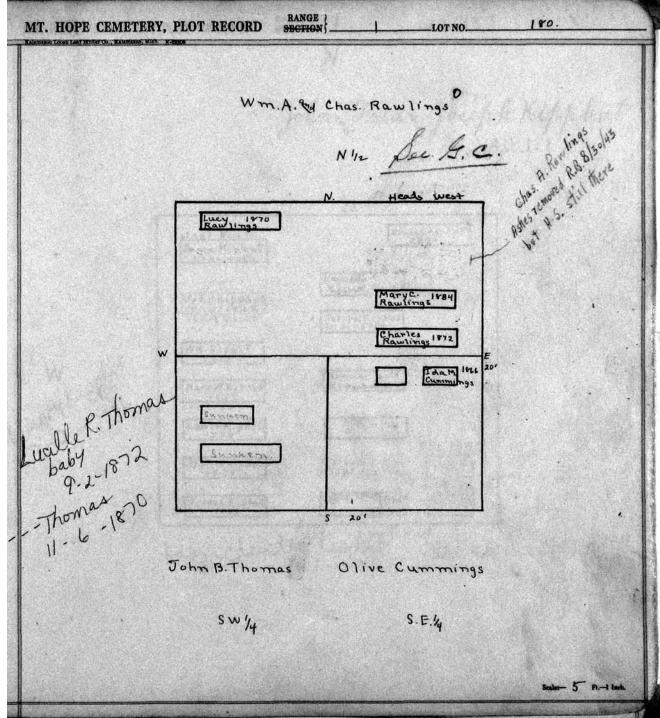
© 2009 Mount Hope Cemetery. Published with permission.



© 2009 Mount Hope Cemetery. Published with permission.



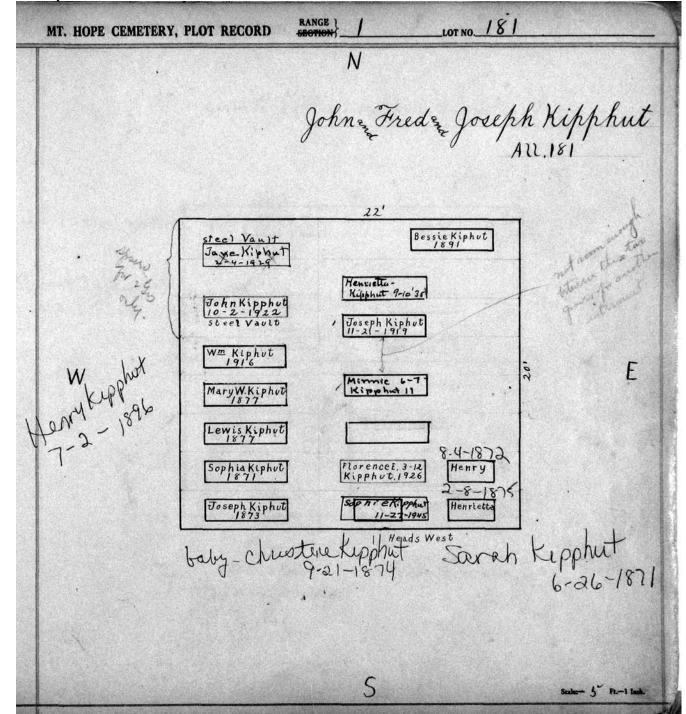
© 2009 Mount Hope Cemetery. Published with permission.



© 2009 Mount Hope Cemetery. Published with permission.

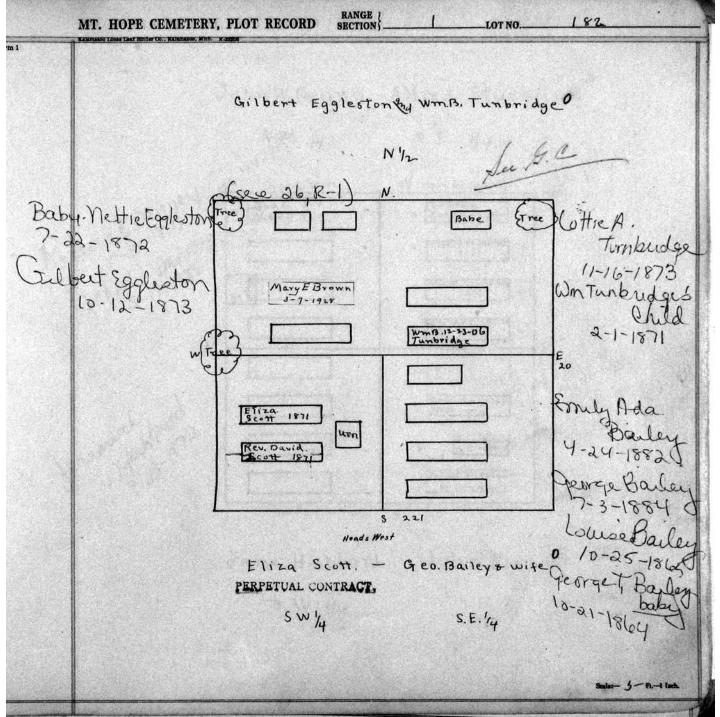
Mount Hope Cemetery

Range 1

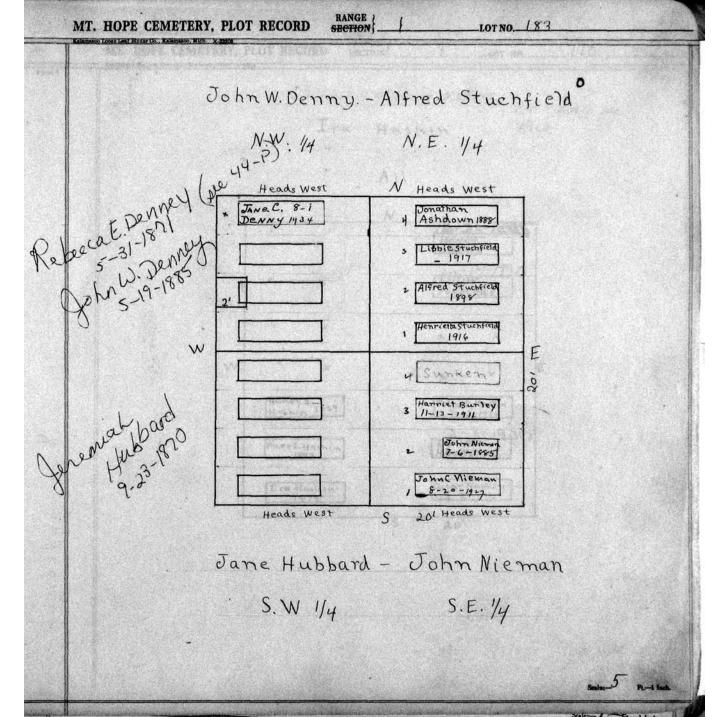


© 2009 Mount Hope Cemetery. Published with permission.

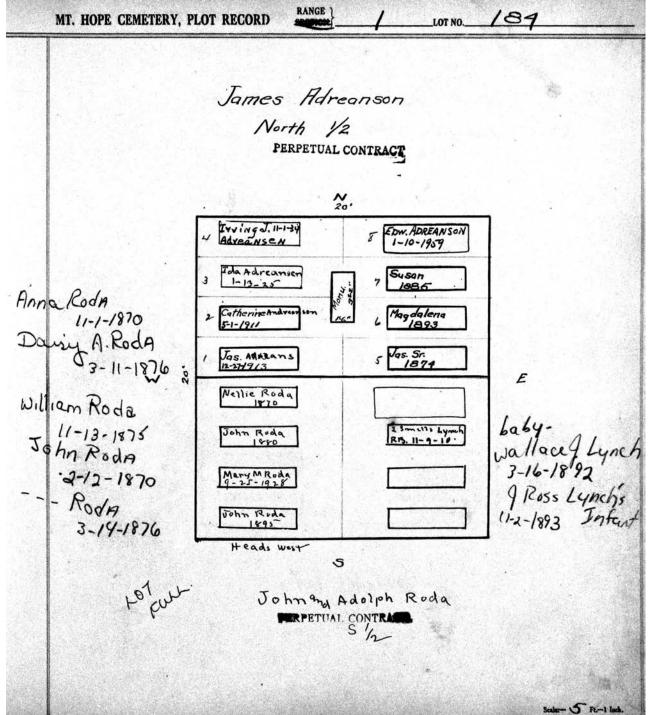
Range 1



© 2009 Mount Hope Cemetery. Published with permission.

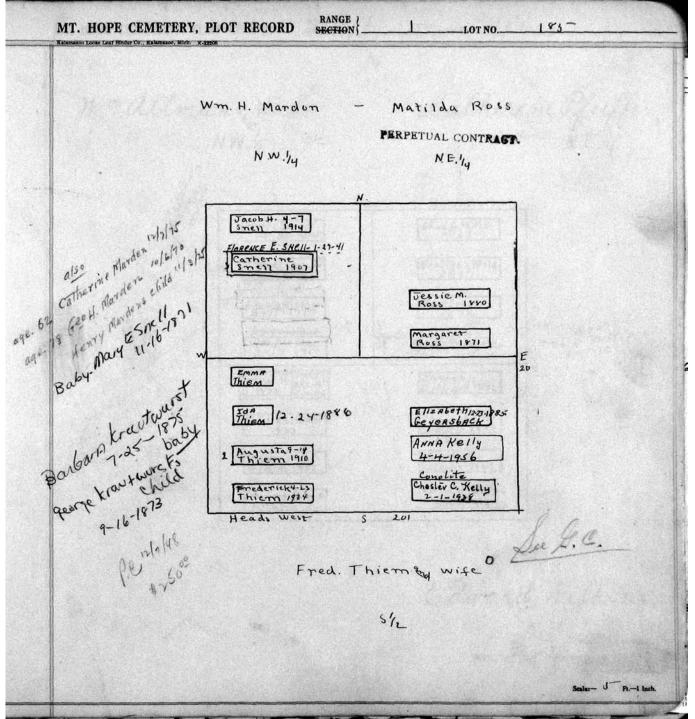


© 2009 Mount Hope Cemetery. Published with permission.



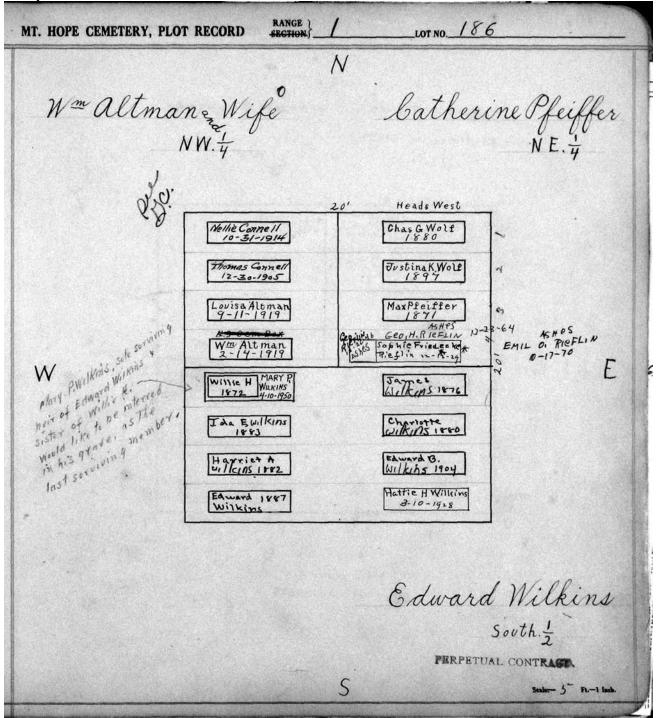
© 2009 Mount Hope Cemetery. Published with permission.

```
Range 1
```

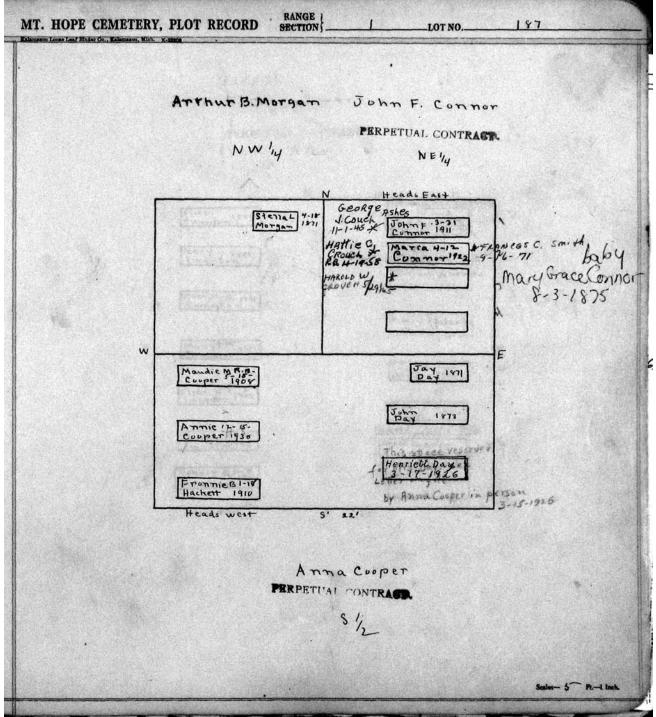


© 2009 Mount Hope Cemetery. Published with permission.

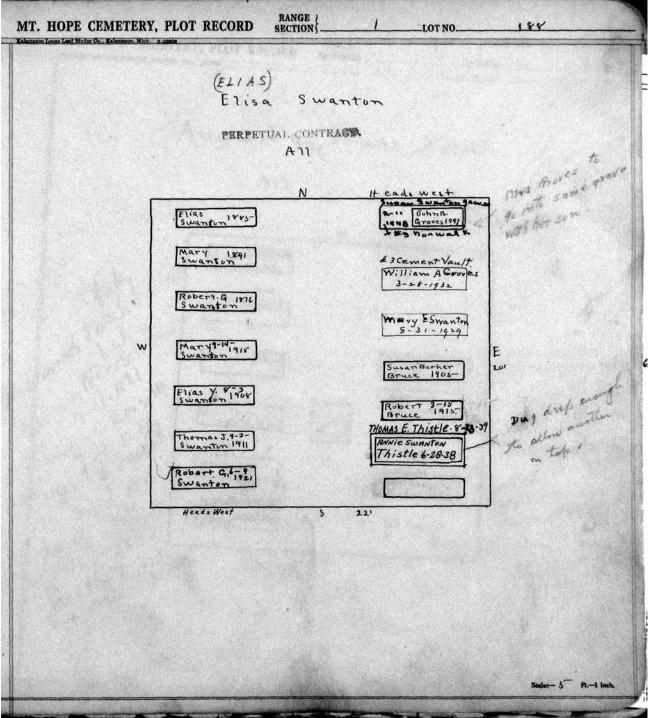
Mount Hope Cemetery



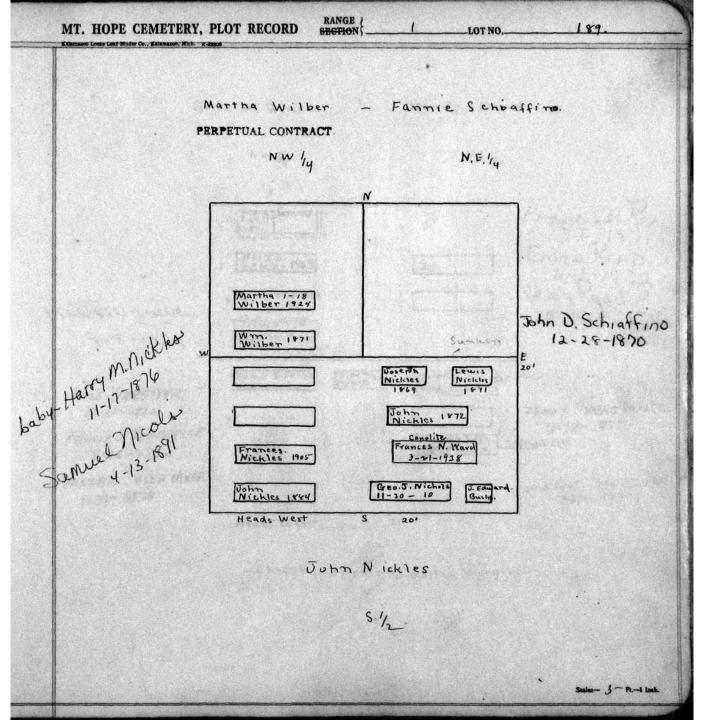
© 2009 Mount Hope Cemetery. Published with permission.



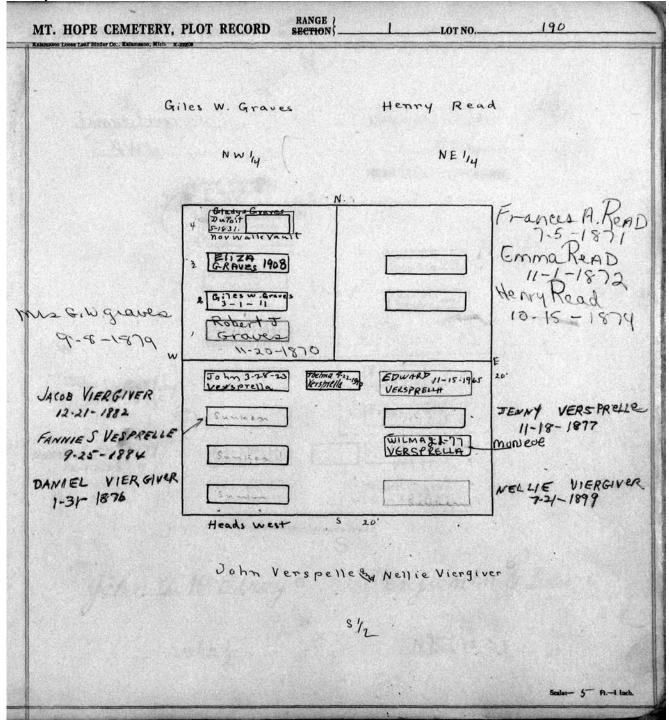
© 2009 Mount Hope Cemetery. Published with permission.



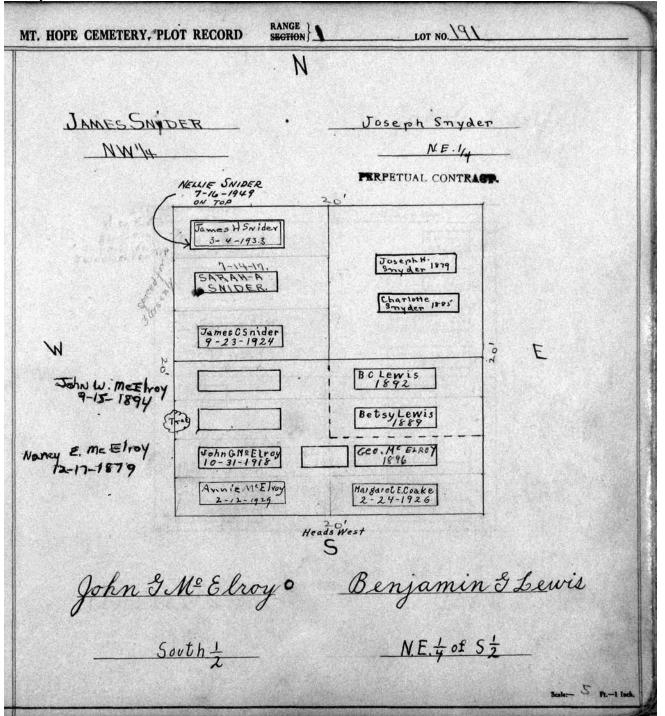
© 2009 Mount Hope Cemetery. Published with permission.



© 2009 Mount Hope Cemetery. Published with permission.



© 2009 Mount Hope Cemetery. Published with permission.



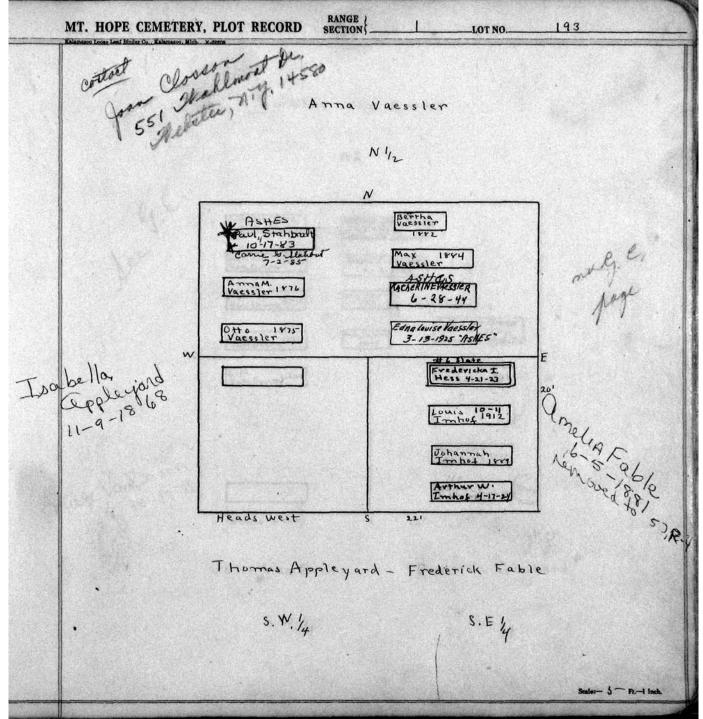
© 2009 Mount Hope Cemetery. Published with permission.

Mount Hope Cemetery

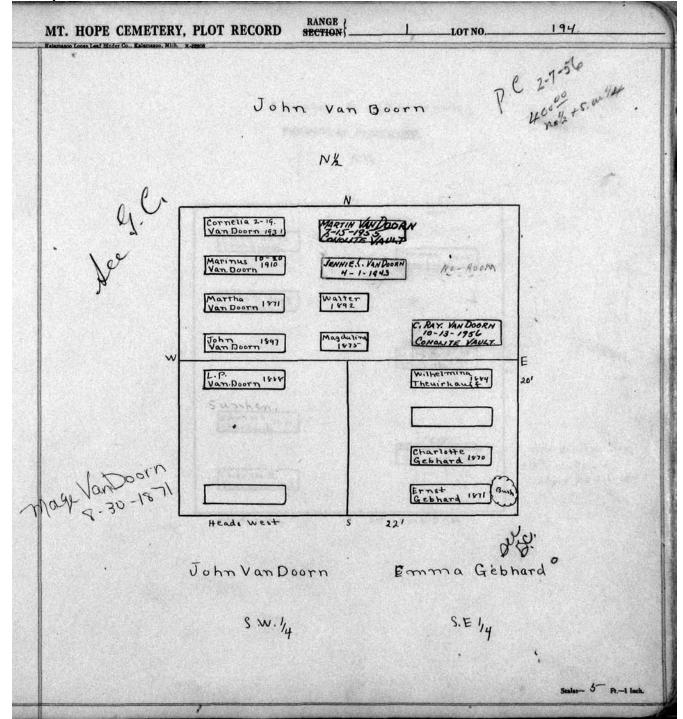
LOT NO. 192 RANGE) MT. HOPE CEMETERY, PLOT RECORD N Jacob Laufer North. 1/2 Elizabeth Norden Heads West 22' P.C - 150 Anna Laufer 5-29-1891 Emma Laufer 1870 Jacob F. Laufer 1900 Stella Lavfer 1888 Bertha Arthur LAUFER Arthur 12-15-11 Laufer Eliz Laufer 1901 1888 Jacob Laufer 1-17-1912 Geo Laufer 1899 E W ò Annie Schneider 1875 Anna Schneider 5-19-1910 Conrad Schneider Annie Inyder sw.4 John Smith sE.4 S Scale:- 5 Ft.-1 lach.

© 2009 Mount Hope Cemetery. Published with permission.

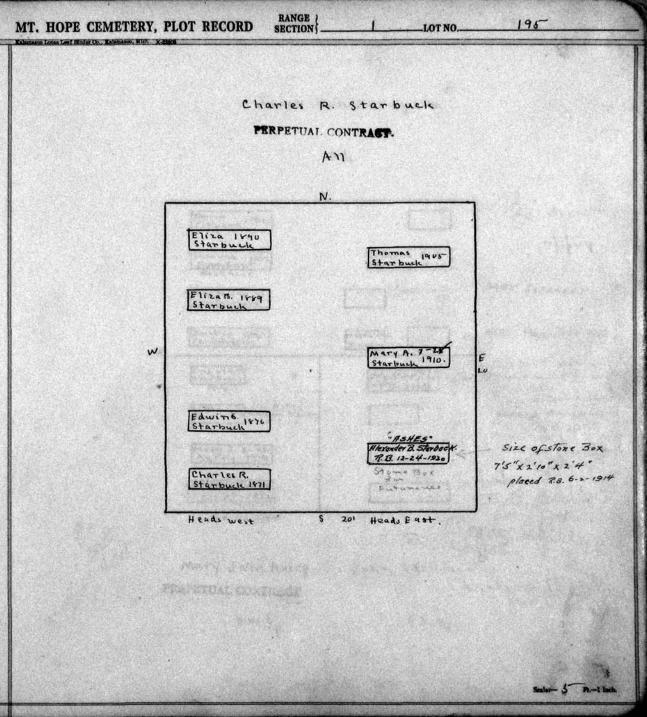
Mount Hope Cemetery



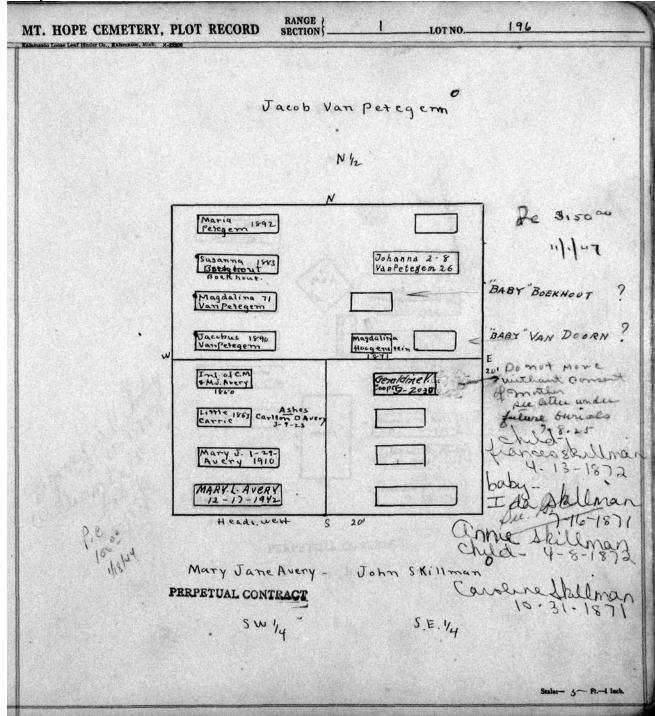
© 2009 Mount Hope Cemetery. Published with permission.



© 2009 Mount Hope Cemetery. Published with permission.



© 2009 Mount Hope Cemetery. Published with permission.

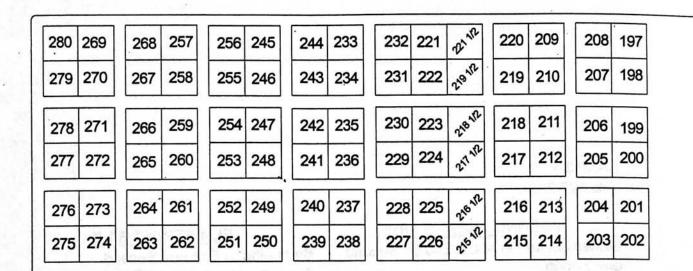


© 2009 Mount Hope Cemetery. Published with permission.

Range 1

A ≽

SECOND AVENUE



ELM AVENUE

(RANCE A)

FIFTH AVENUE

RANGE 1 Lots 197-280

CREATED TRUE TRUE

Frank Gillesple August 1999 The Friends of Mount Hope Cemetery

© 2009 Mount Hope Cemetery. Published with permission.

RANGE 1

Lots 197-280

SECOND AVENUE SIDE

Stones beginning at Lot 280 on Second going north

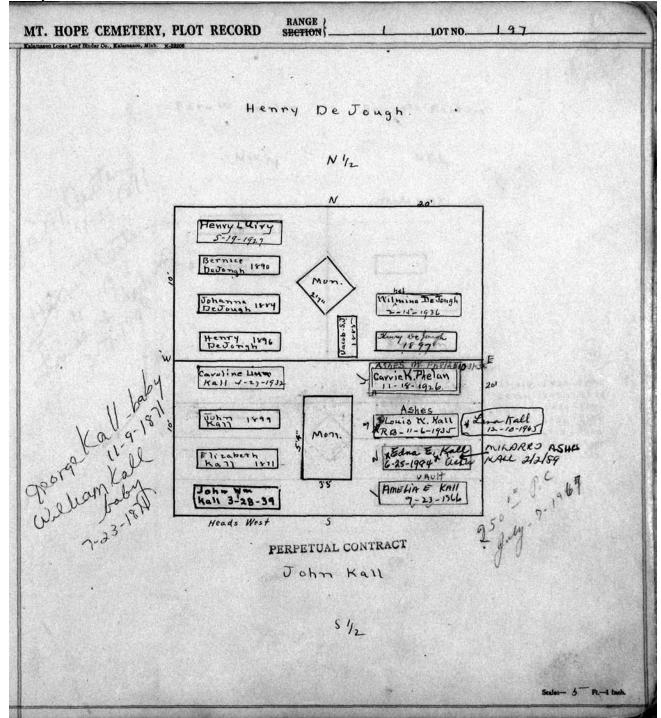
going no		
LOT	PART	SURNAME
269	SE 1/4	Kershaw
269	NE 1/4	Bridgeford
268	All	Harris
257	S 1/2	Cone Monument
257	N 1/2	Batterson
256	All	Schmidt
245	S 1/2	Fush
245	NE 1/4	Rickert
244	S 1/2	Vosburgh
244	NE 1/4	Ritter
232	N 1/2	Goeble Monument
221	N 1/2	Hall Monument
221 1/2	NW 1/4	Almstead
220	SW 1/4	Shelton
209	All	Morse
208	SW 1/4	Montgomery
208	N 1/2	McNeil
197	S 1/2	Kall Monument
197	N 1/2	DeJongh Monument

ELM STREET SIDE

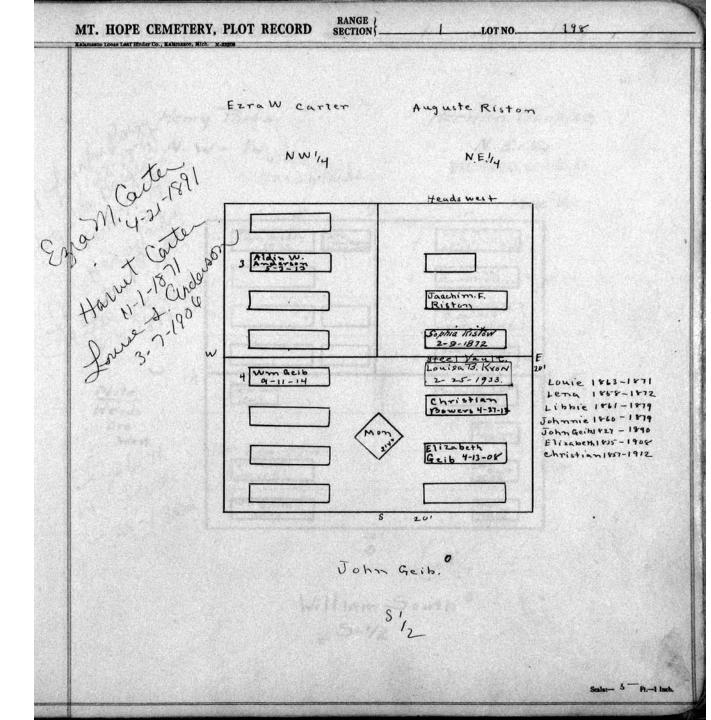
Beginning at Elm and Second Avenues going east on Elm LOT PART SURNAME

	IANI	JOINIAML
280		Corner marker
279	All	W. Field
278	S 1/2	Harmon monument
277	All	Schelter monument
276	SW 1/2	A. Poggendorf
275	SE 1/4	L. Suter
	(1/4 divis	ion marker)

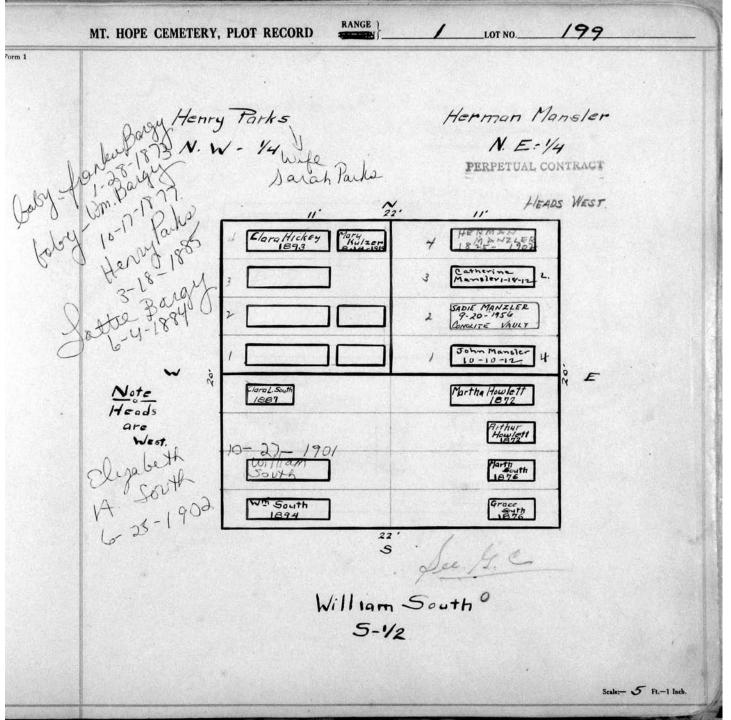
Frank Gillespie rev June 2002 The Friends of Mount Hope Cemetery



© 2009 Mount Hope Cemetery. Published with permission.

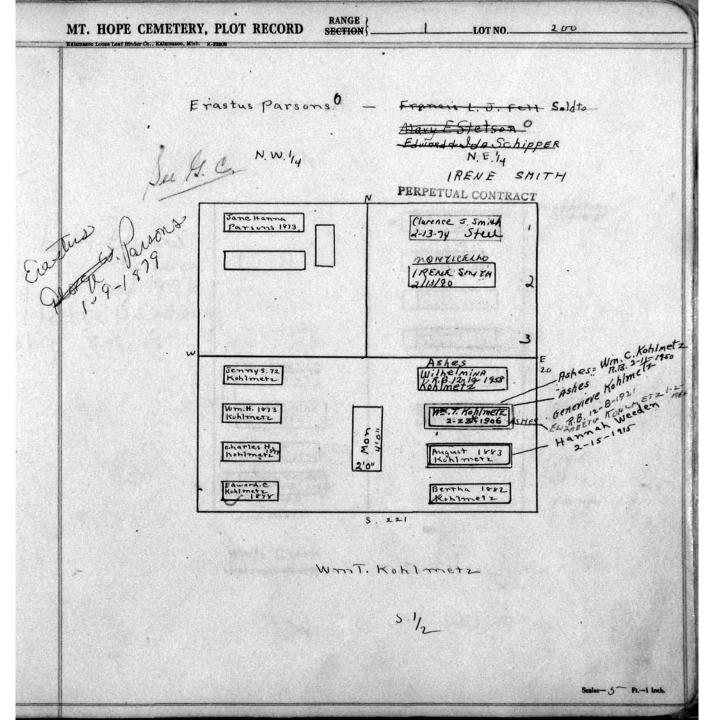


© 2009 Mount Hope Cemetery. Published with permission.



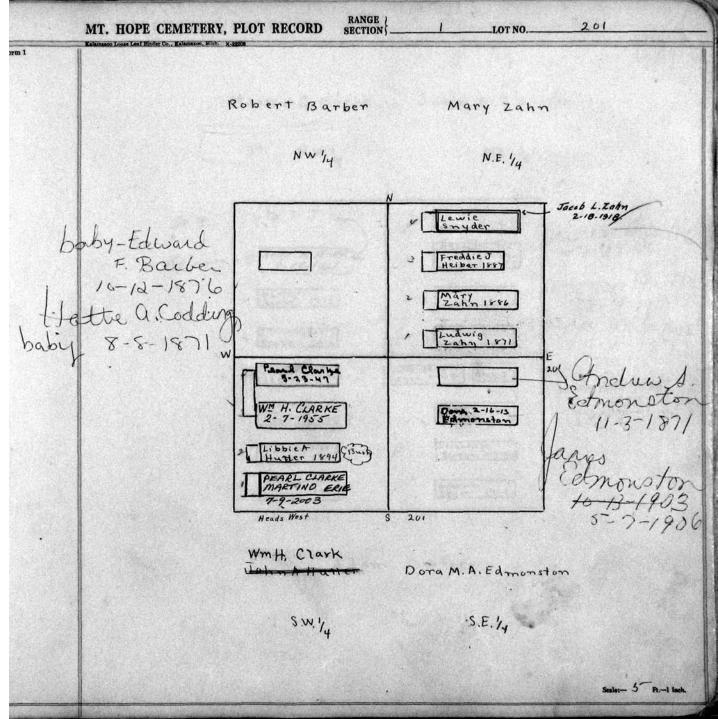
© 2009 Mount Hope Cemetery. Published with permission.

```
Range 1
```

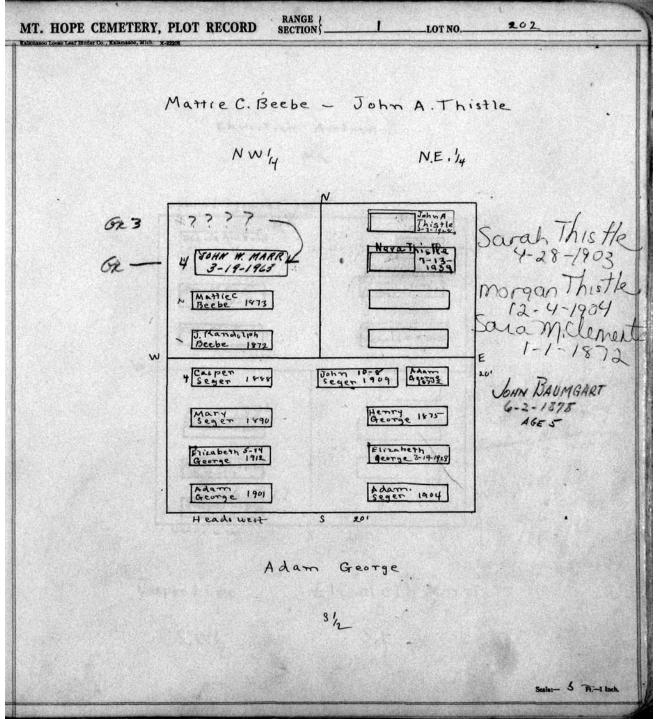


© 2009 Mount Hope Cemetery. Published with permission.

Mount Hope Cemetery

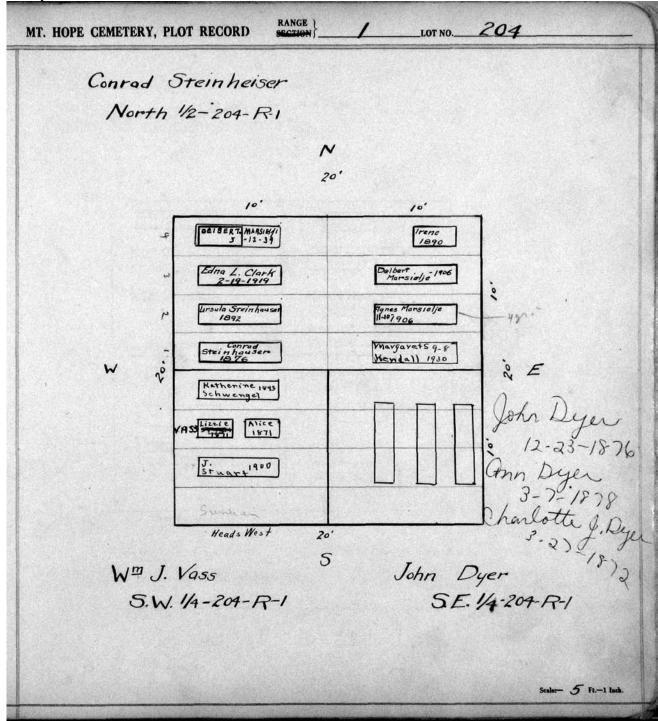


© 2009 Mount Hope Cemetery. Published with permission.



© 2009 Mount Hope Cemetery. Published with permission.

© 2009 Mount Hope Cemetery. Published with permission.

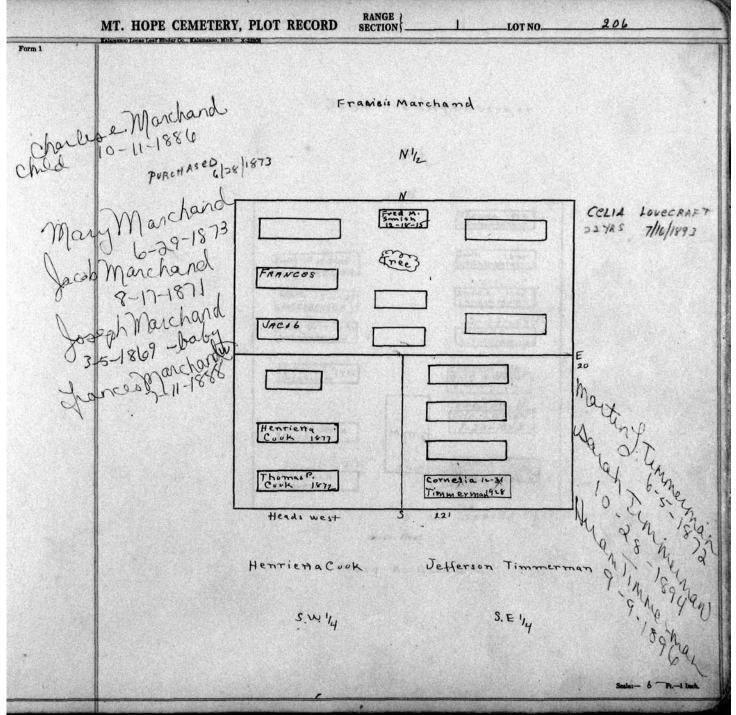


© 2009 Mount Hope Cemetery. Published with permission.

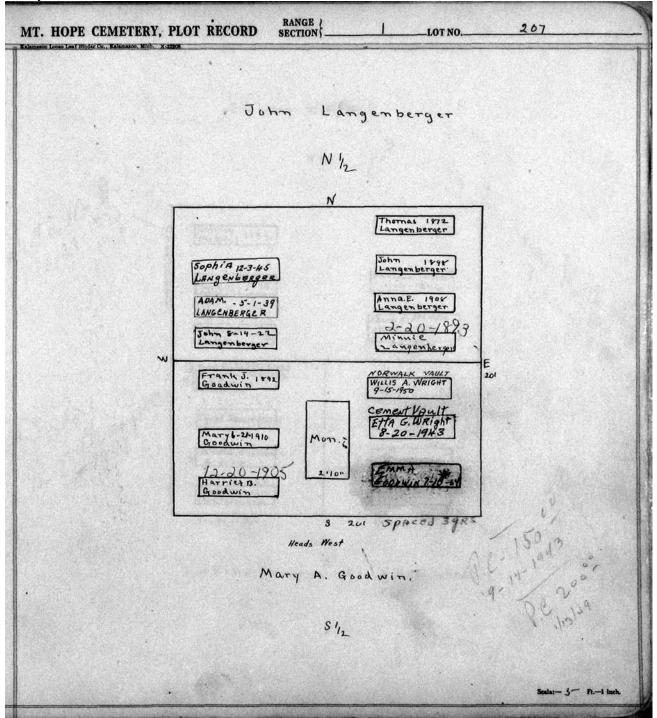
Mount Hope Cemetery

RANGE } MT. HOPE CEMETERY, PLOT RECORD LOT NO. 205 Wm. G Martens O NIIZ Sube Altred 1872 Martens Ida 1876 Mantens AROline (. Chase 4 - 1 - 1941 FLORENCE MARTESS 11-10-70 DSHE THEODORE 5=Phia MARTINS 4-15-39 Martens 1895 W HATTIE DALEY 4-13-1955 Andrew Hart Luther H. Hart 1896 Wm H. Daley H-1- 1947 Heads west Luther H. Hart "Warren Repeguire. S.W14-205-77-1 S.E.14 Scale- 5. Ft.-1 lack.

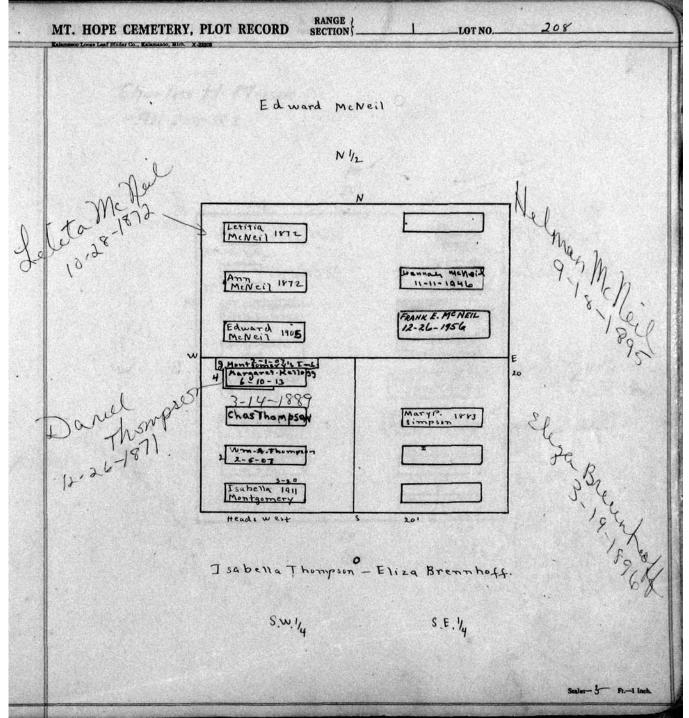
© 2009 Mount Hope Cemetery. Published with permission.



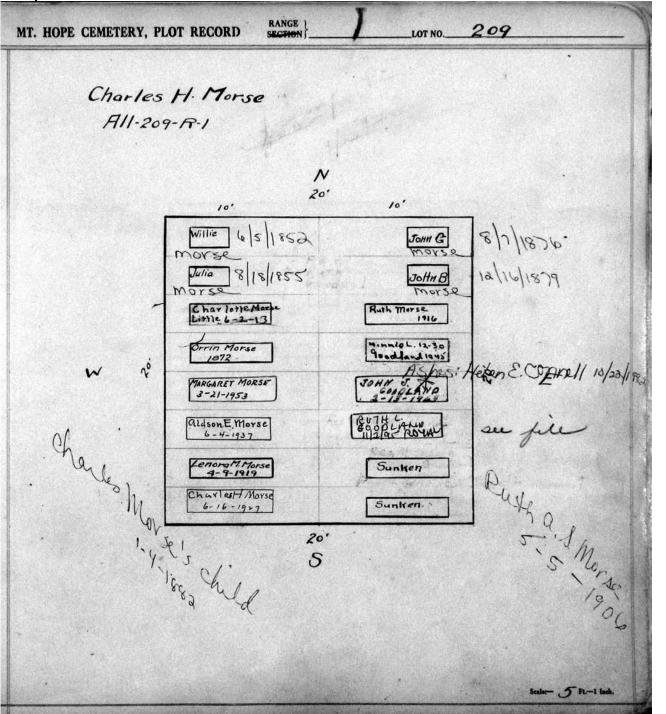
© 2009 Mount Hope Cemetery. Published with permission.



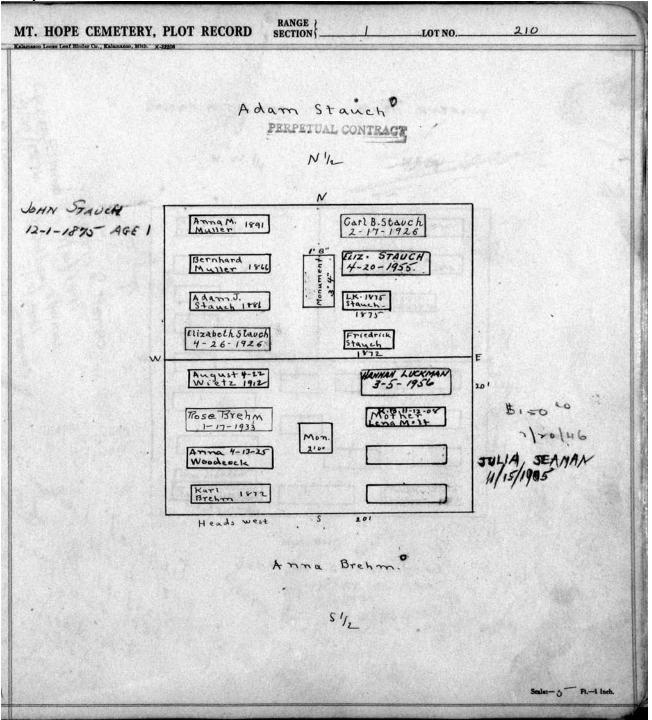
© 2009 Mount Hope Cemetery. Published with permission.



© 2009 Mount Hope Cemetery. Published with permission.

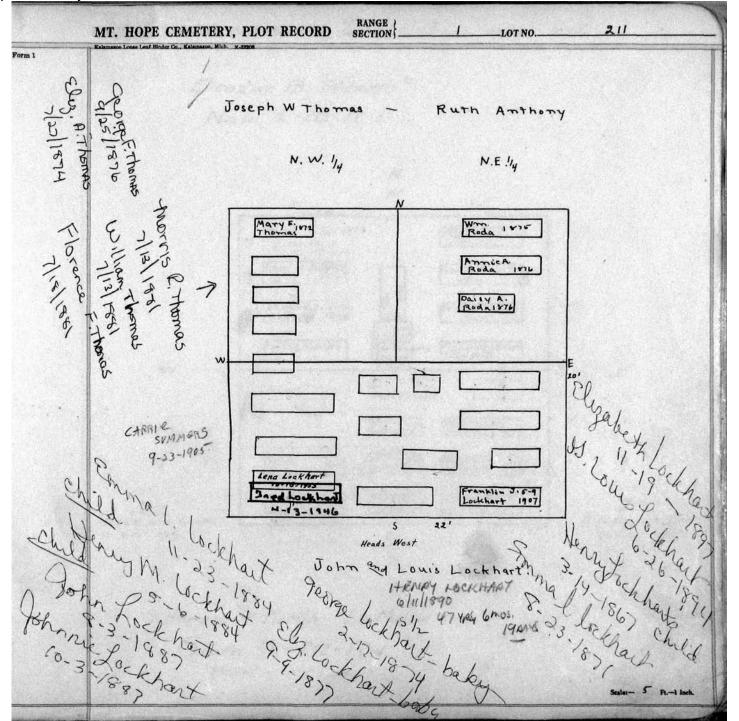


© 2009 Mount Hope Cemetery. Published with permission.

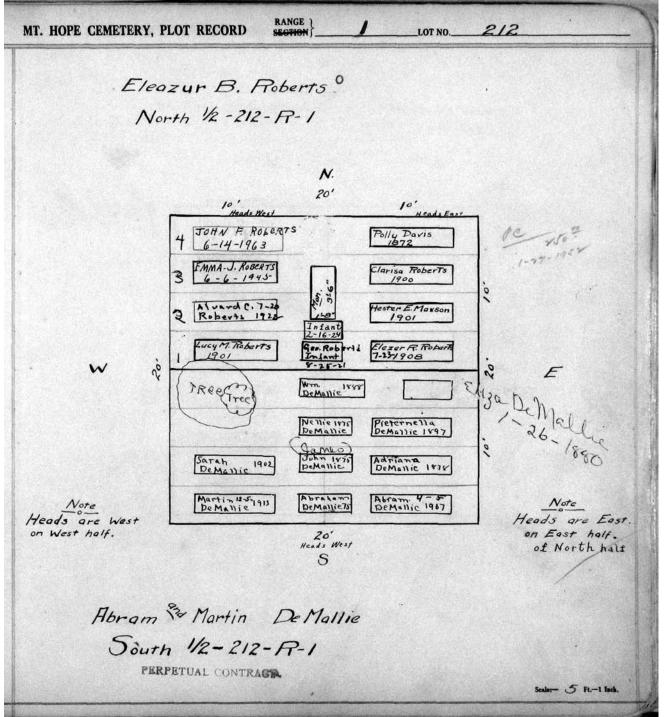


© 2009 Mount Hope Cemetery. Published with permission.

Range 1

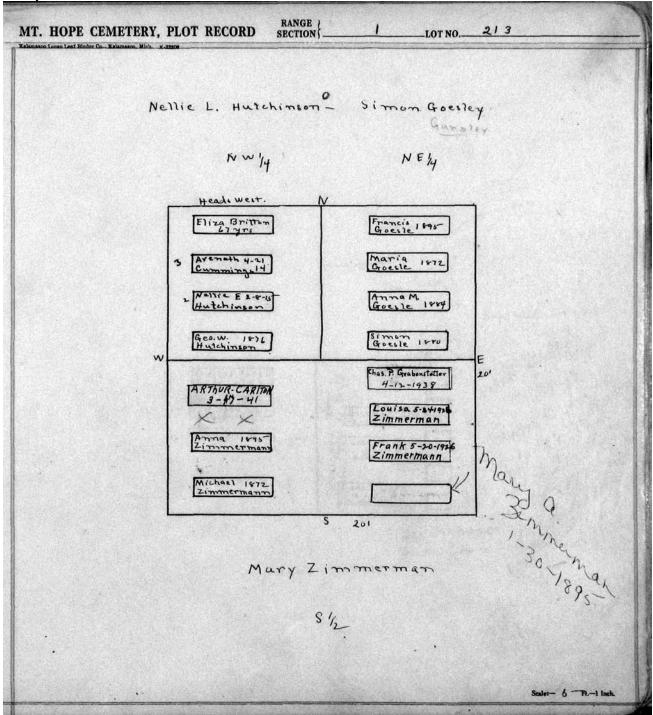


© 2009 Mount Hope Cemetery. Published with permission.

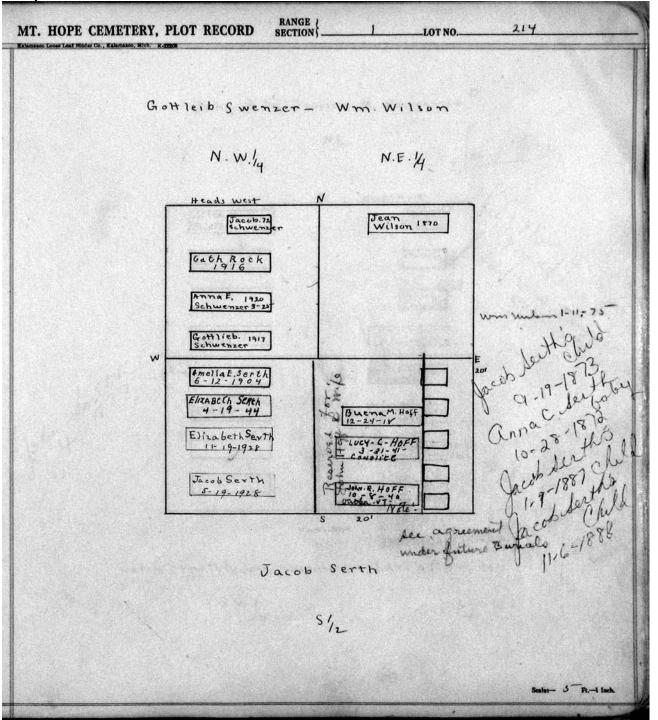


© 2009 Mount Hope Cemetery. Published with permission.

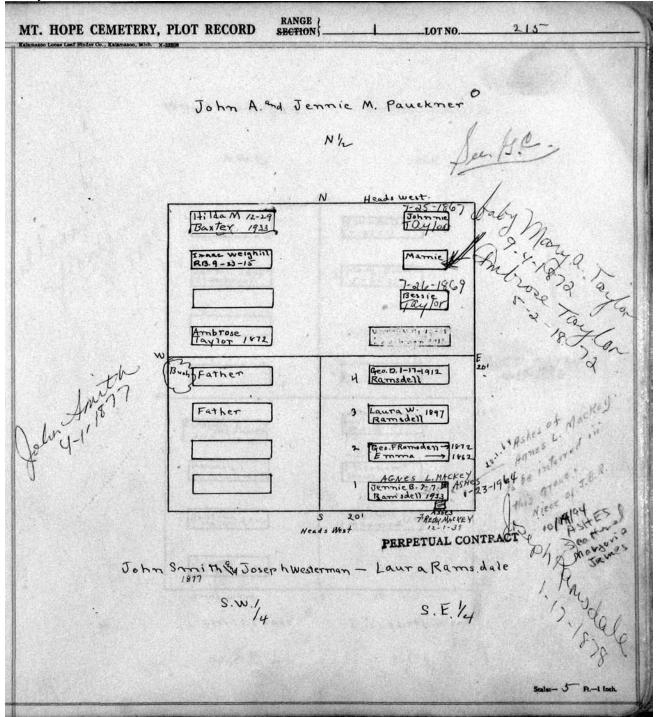
Mount Hope Cemetery



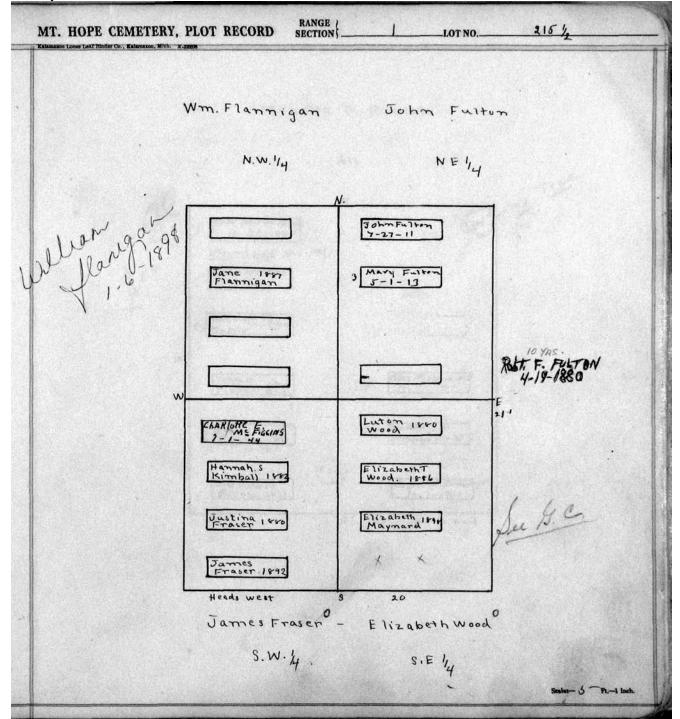
© 2009 Mount Hope Cemetery. Published with permission.



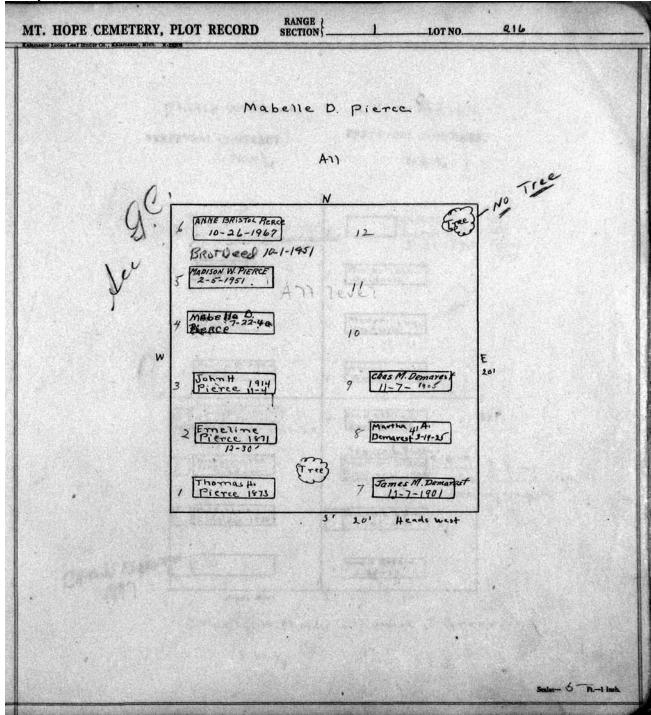
© 2009 Mount Hope Cemetery. Published with permission.



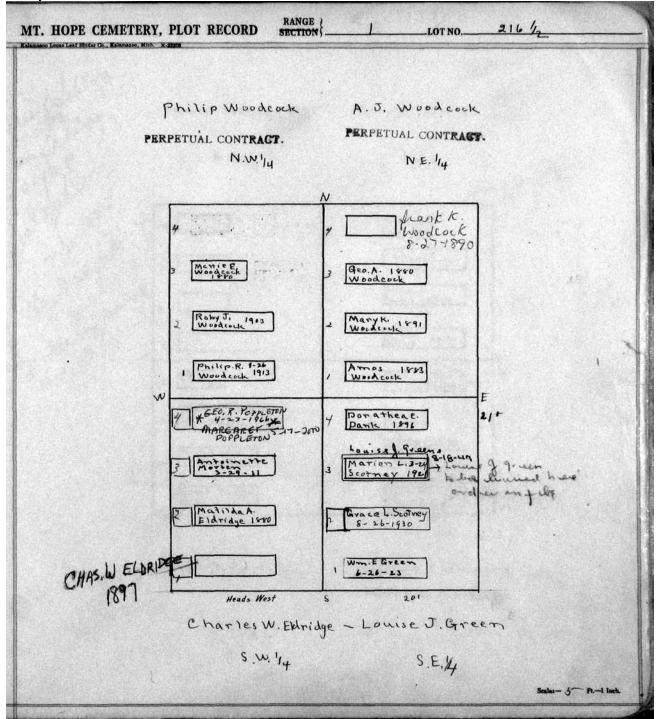
© 2009 Mount Hope Cemetery. Published with permission.



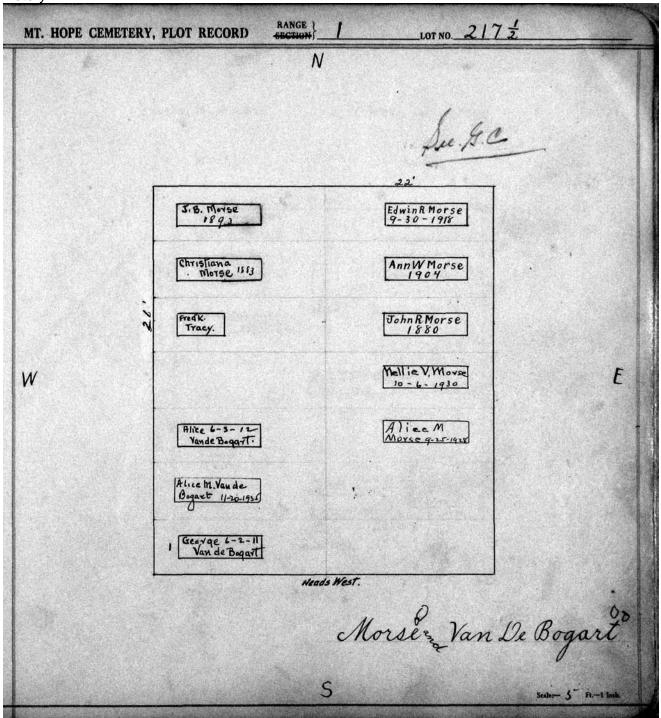
© 2009 Mount Hope Cemetery. Published with permission.



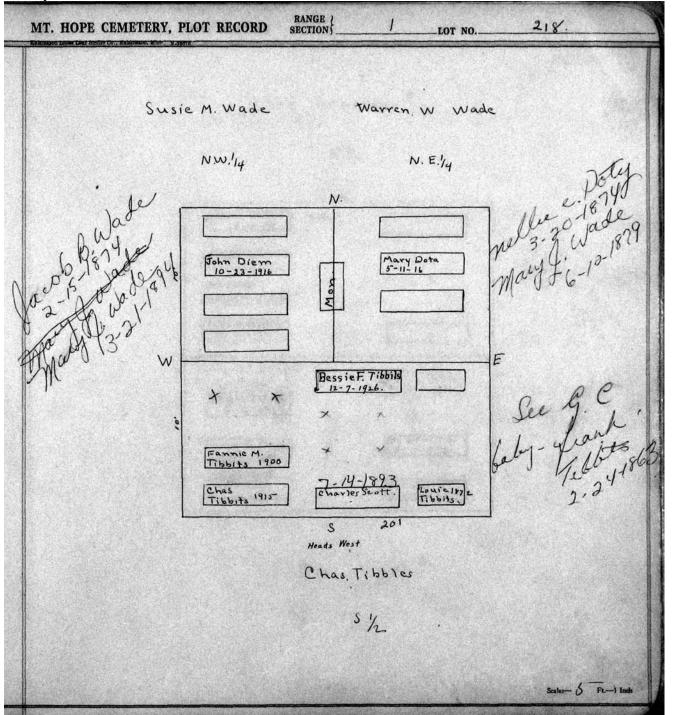
© 2009 Mount Hope Cemetery. Published with permission.



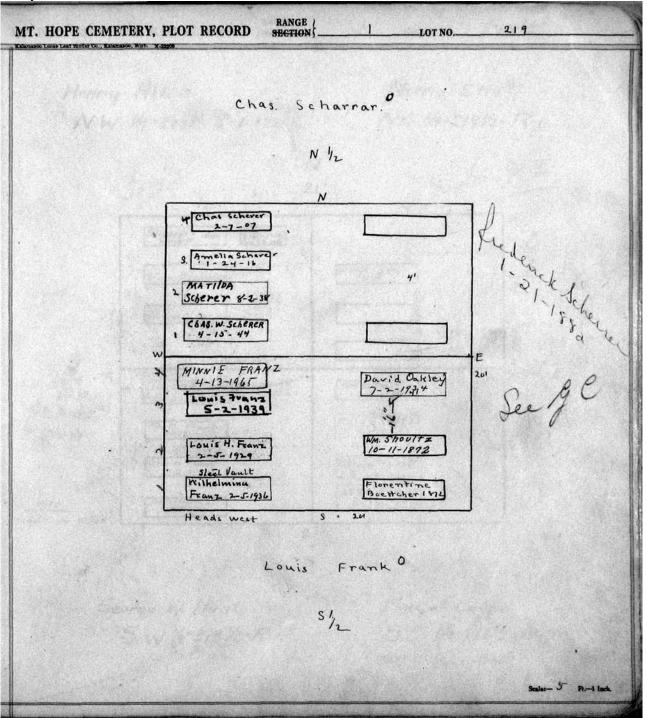
© 2009 Mount Hope Cemetery. Published with permission.



© 2009 Mount Hope Cemetery. Published with permission.



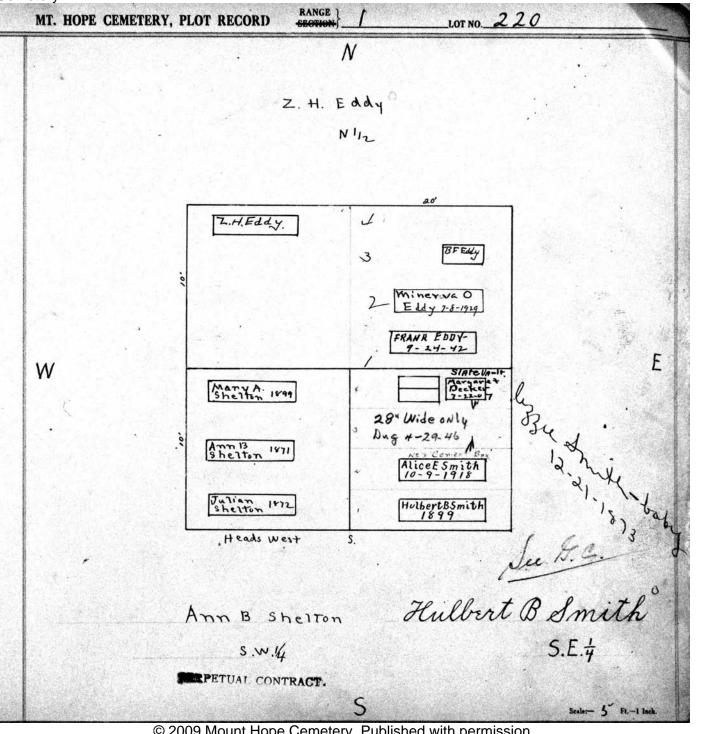
© 2009 Mount Hope Cemetery. Published with permission.



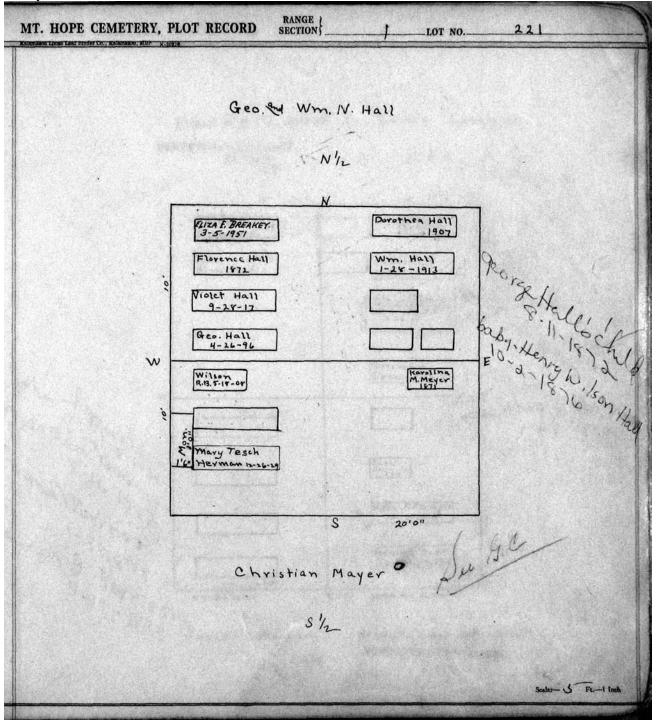
© 2009 Mount Hope Cemetery. Published with permission.

RANGE } 21912 MT. HOPE CEMETERY, PLOT RECORD LOT NO. Henry Allen N.W. 14-21912-R-1+2211/2 Norris Etts º N.E. 1/4-2191/2-R-1 Ja G.C. N 21' 12.5' 12.5' Elizabeth 1880 Wright Anna ck -25-1898 Willie Etts 1879 Elera Wenneer 7-1898 Montrest Win Sol See 3 Ashos in Found FRANCESA, CIAPPIRE, 6-21-58 W.M. D. CIAPPIRE, 10-10-1960 E File W W. Croft. D.C. \$10000 Mary J. Groft 1-23-1926 Ada M. Poppar 1879 1/12/47 Charles Maxwell William W Croft 3-6-1919 8-20-1929 Jenniglast+ 5-13-1946 G.W. Hum 1881 Nore Heads are West 211 S Mary J. Croft George W. Hunt 5. W 1/4-219 1/2-R-1 S.E. 1/4-2191/2- R-1 PERPETUAL CONTRACT. Scale- 5 Ft.-1 Inch.

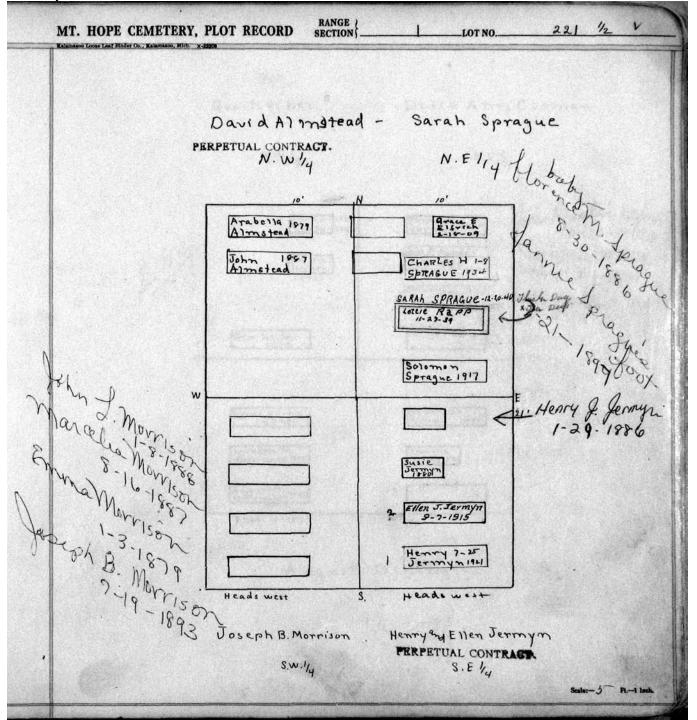
© 2009 Mount Hope Cemetery. Published with permission.



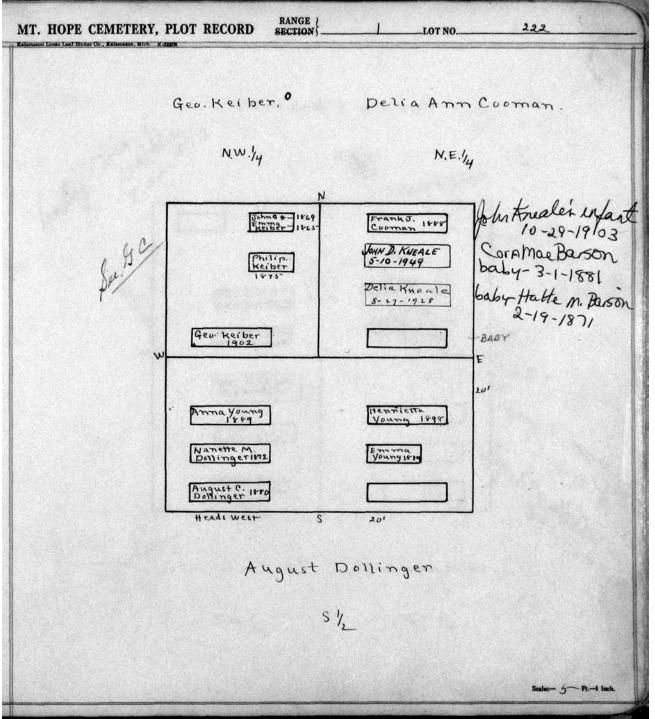
© 2009 Mount Hope Cemetery. Published with permission.



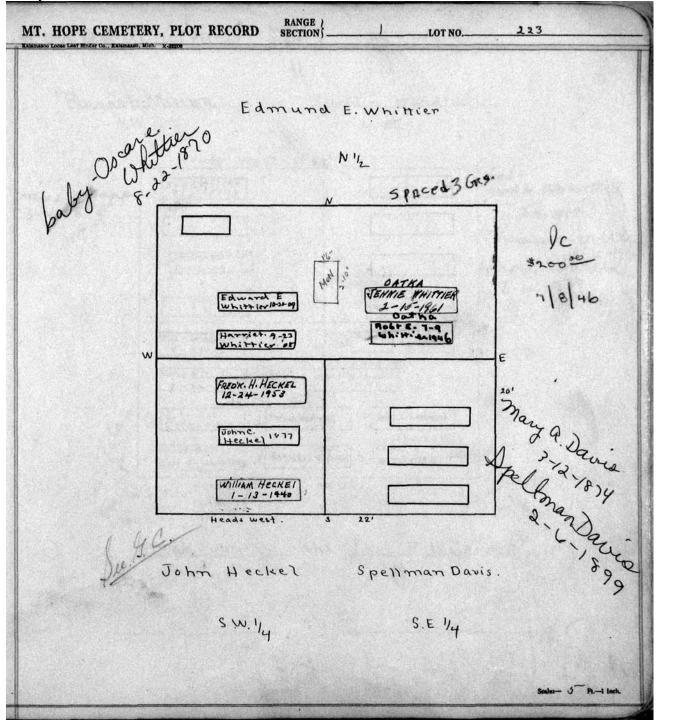
© 2009 Mount Hope Cemetery. Published with permission.



© 2009 Mount Hope Cemetery. Published with permission.



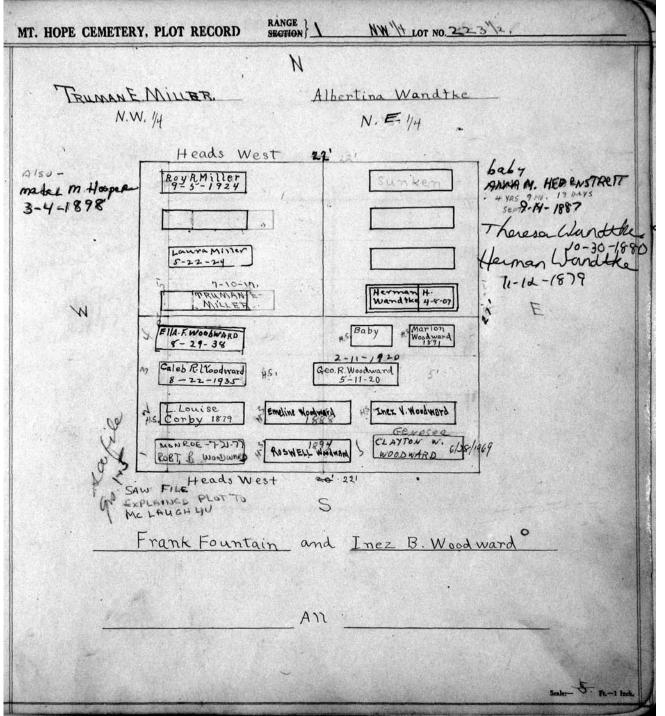
© 2009 Mount Hope Cemetery. Published with permission.



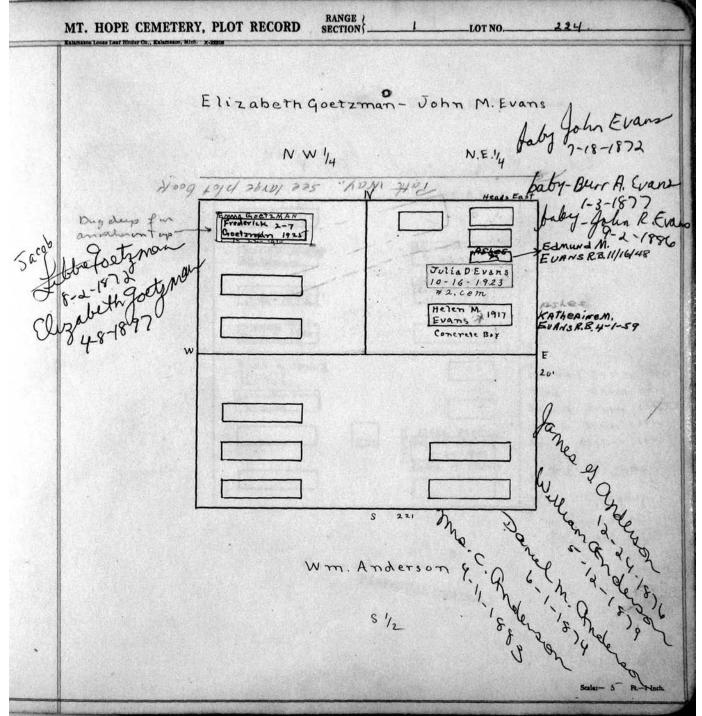
© 2009 Mount Hope Cemetery. Published with permission.

Mount Hope Cemetery

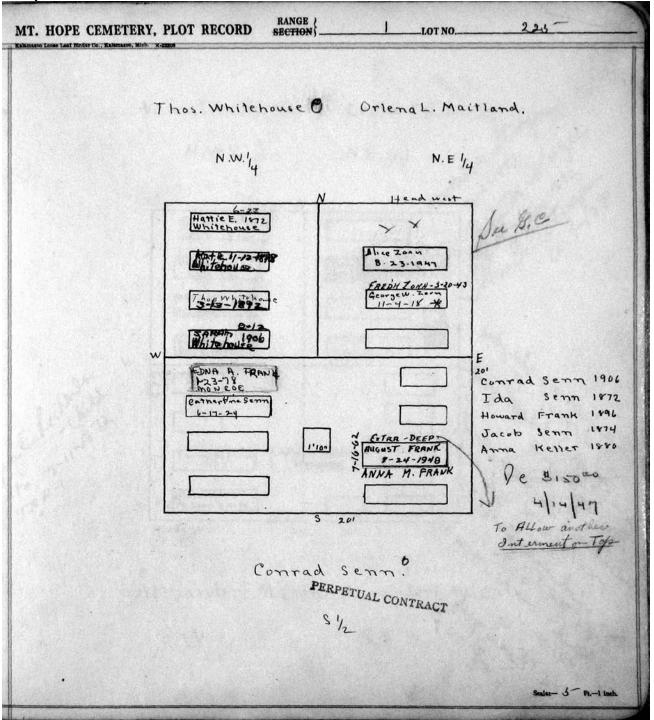
Range 1



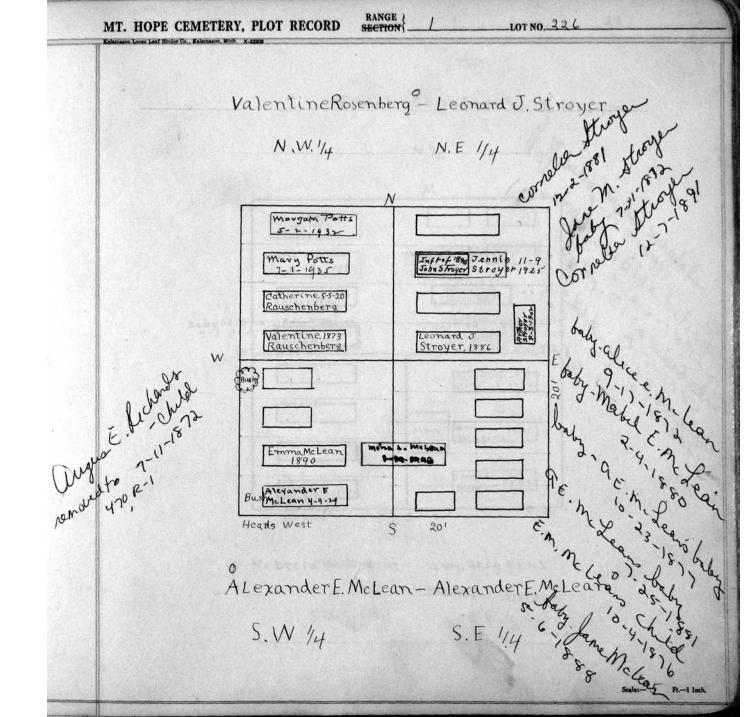
© 2009 Mount Hope Cemetery. Published with permission.



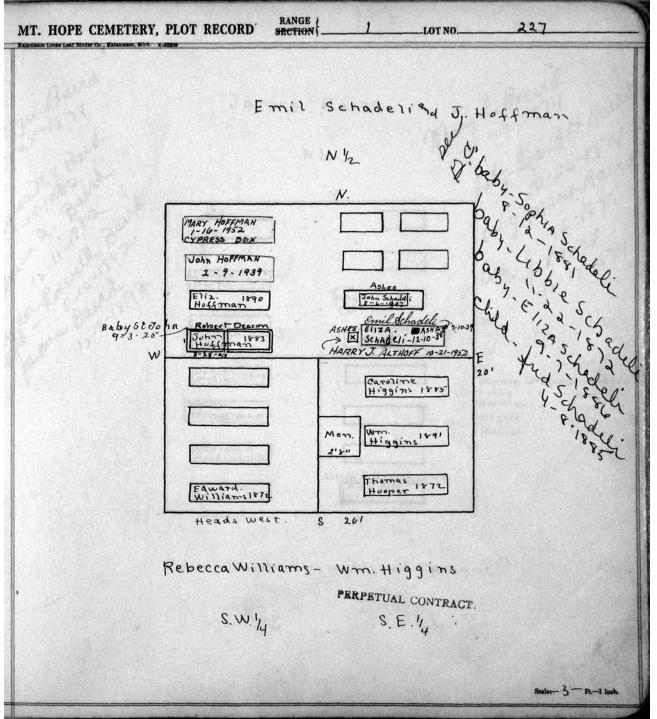
© 2009 Mount Hope Cemetery. Published with permission.



© 2009 Mount Hope Cemetery. Published with permission.




© 2009 Mount Hope Cemetery. Published with permission.

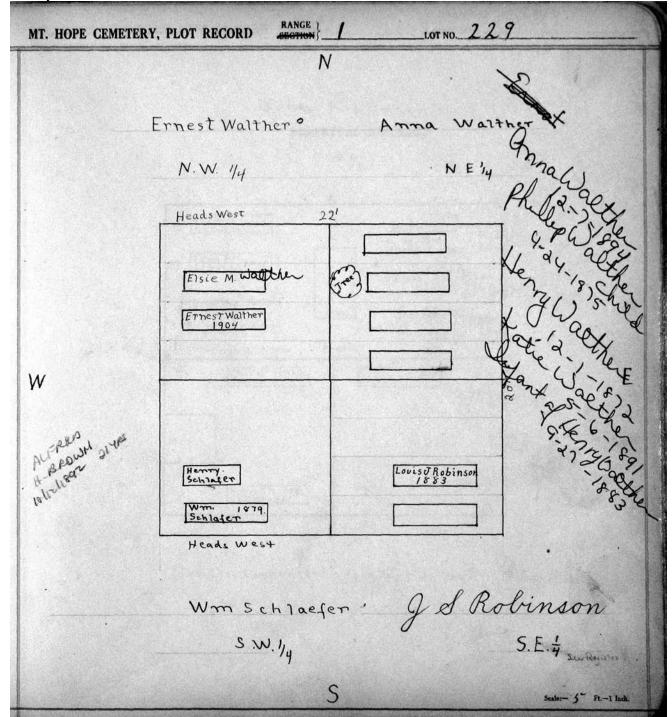


© 2009 Mount Hope Cemetery. Published with permission.


Range 1



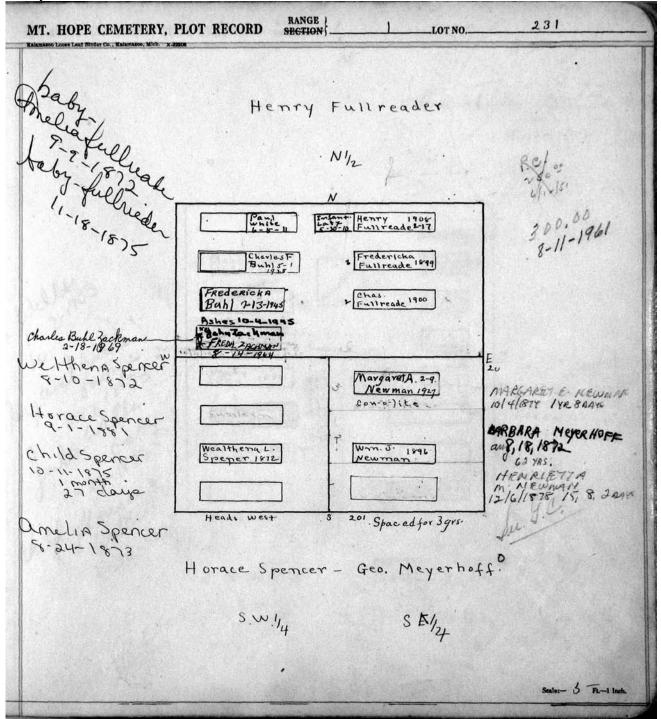
© 2009 Mount Hope Cemetery. Published with permission.



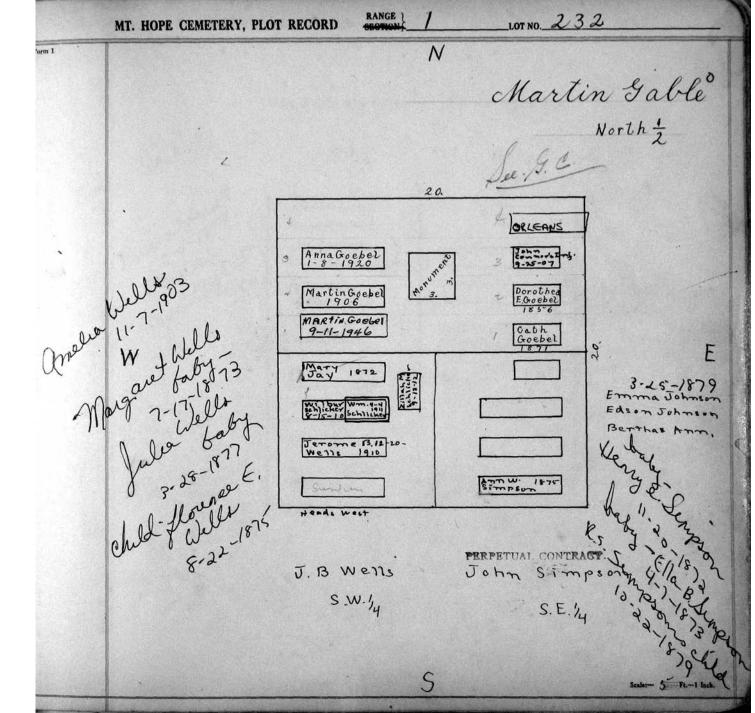
© 2009 Mount Hope Cemetery. Published with permission.



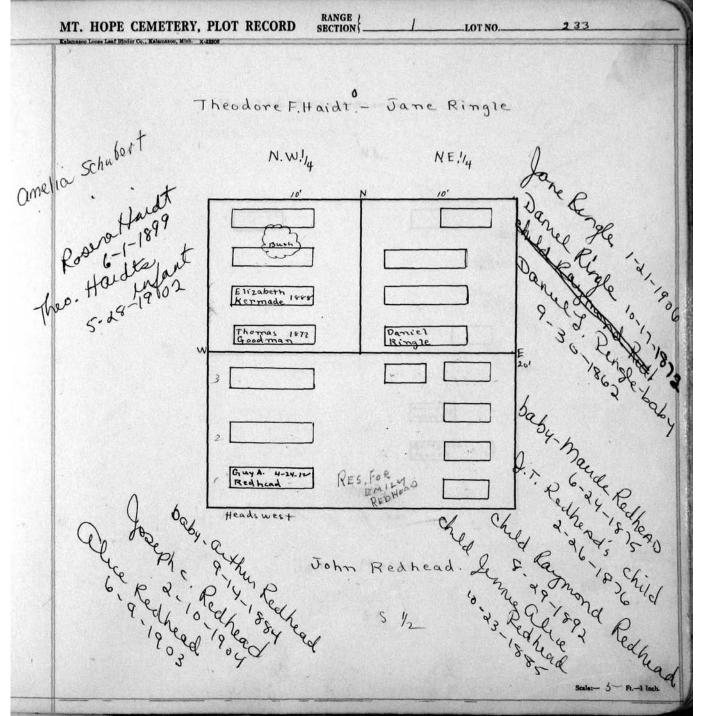
© 2009 Mount Hope Cemetery. Published with permission.



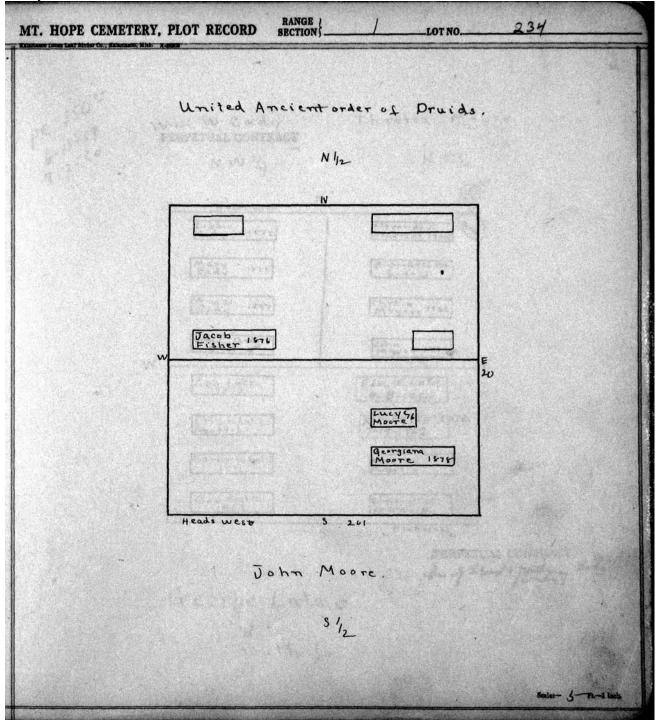
© 2009 Mount Hope Cemetery. Published with permission.



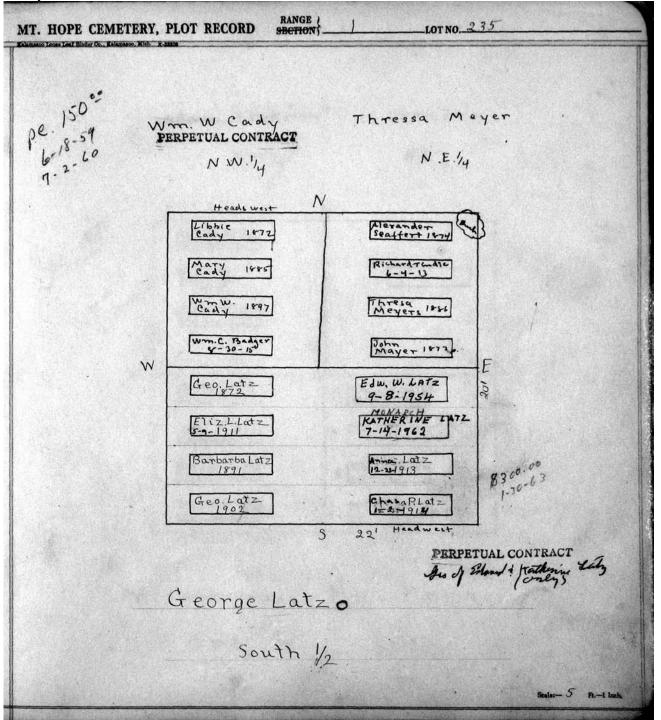
© 2009 Mount Hope Cemetery. Published with permission.



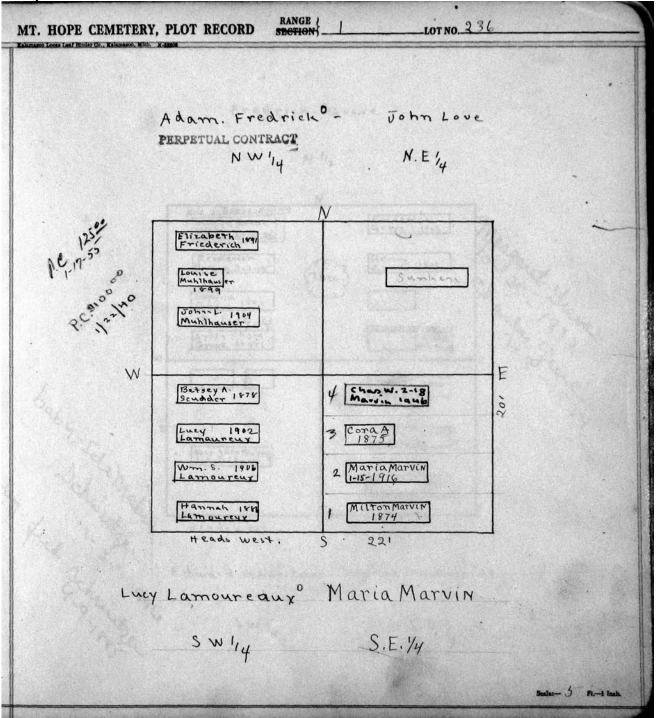
© 2009 Mount Hope Cemetery. Published with permission.



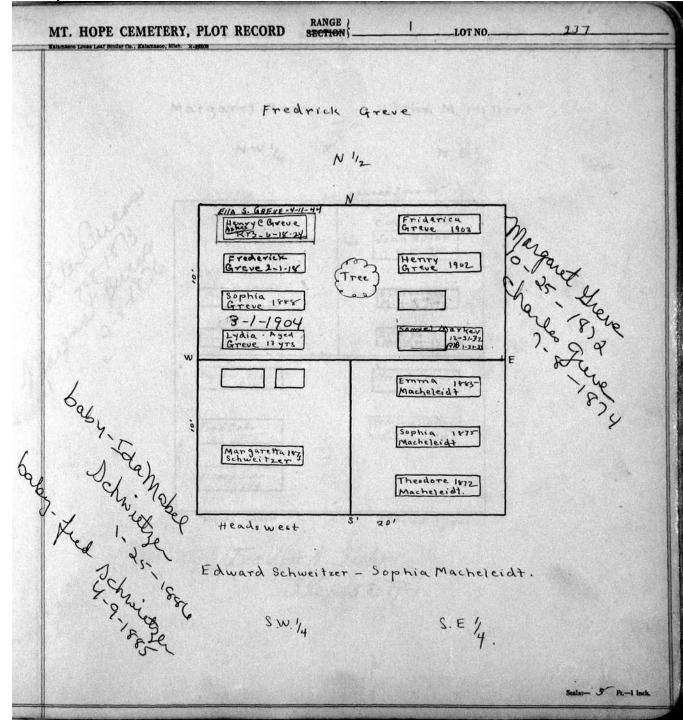
© 2009 Mount Hope Cemetery. Published with permission.



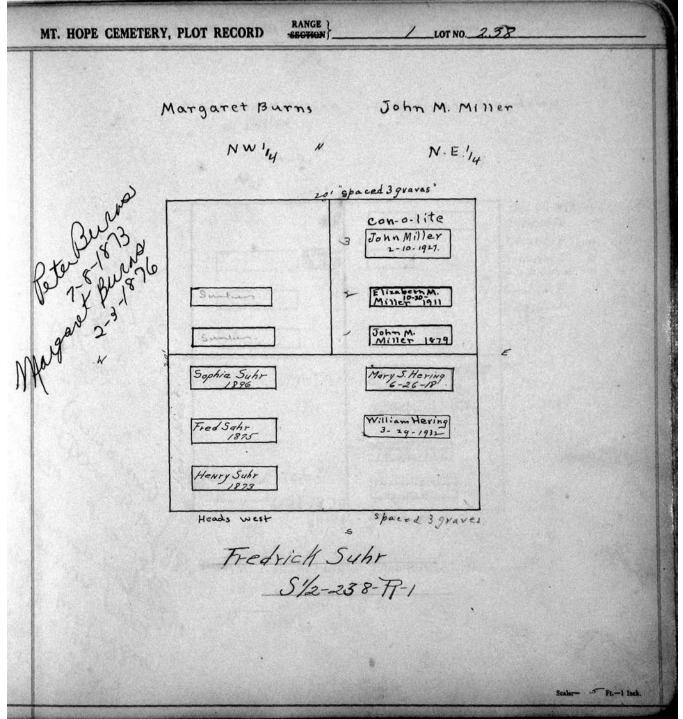
© 2009 Mount Hope Cemetery. Published with permission.



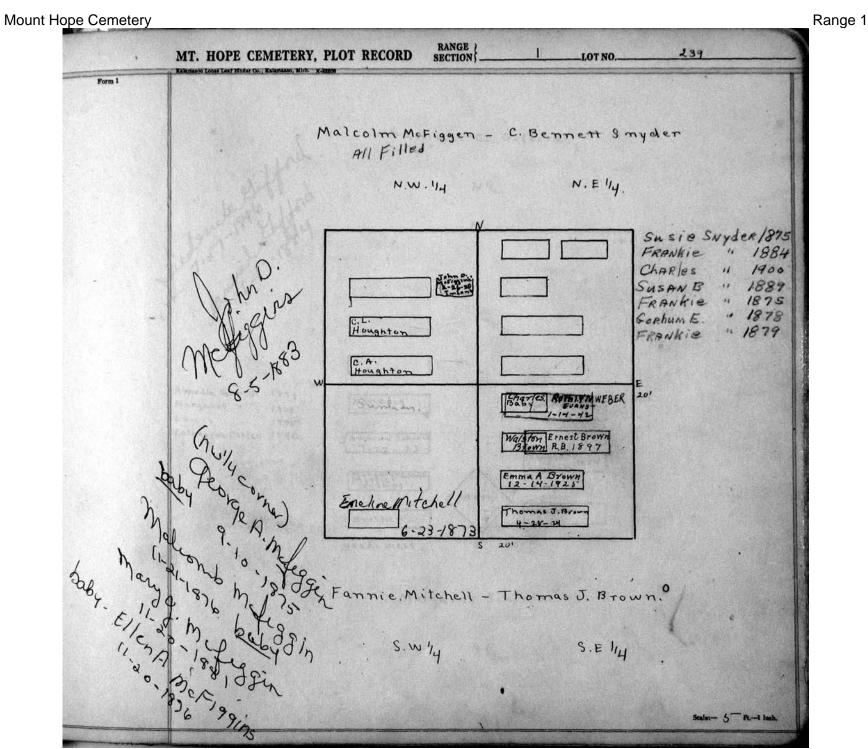
© 2009 Mount Hope Cemetery. Published with permission.



© 2009 Mount Hope Cemetery. Published with permission.

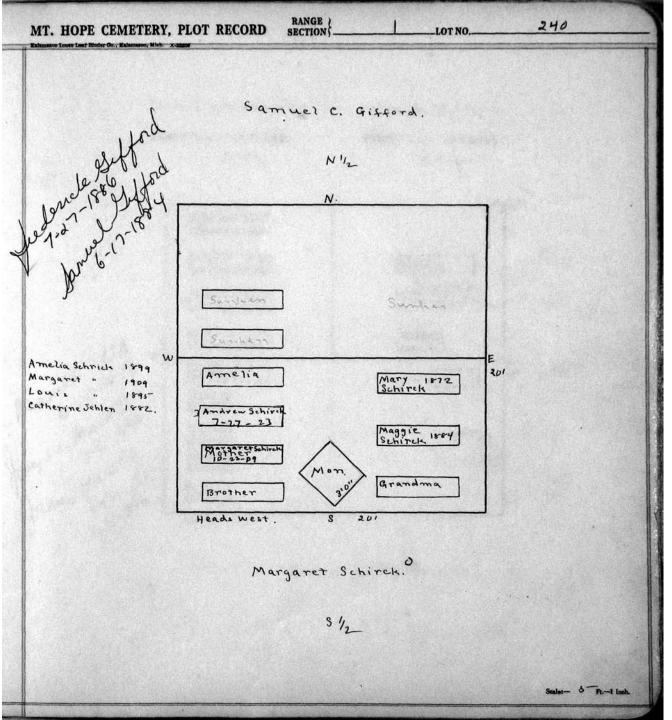


© 2009 Mount Hope Cemetery. Published with permission.




© 2009 Mount Hope Cemetery. Published with permission.

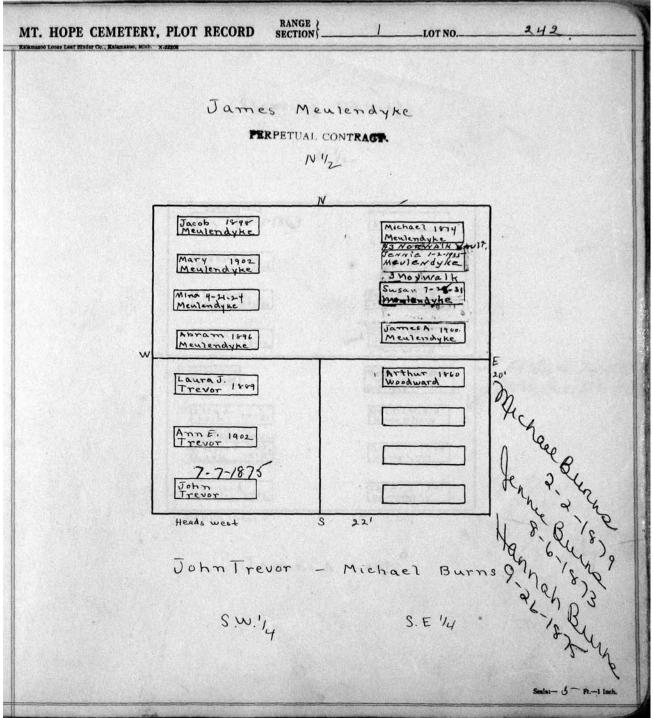
Range 1



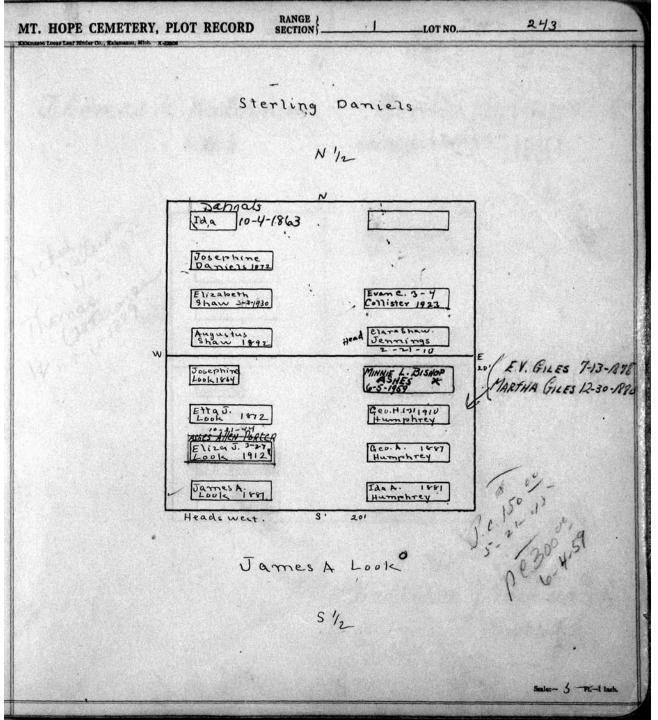
© 2009 Mount Hope Cemetery. Published with permission.



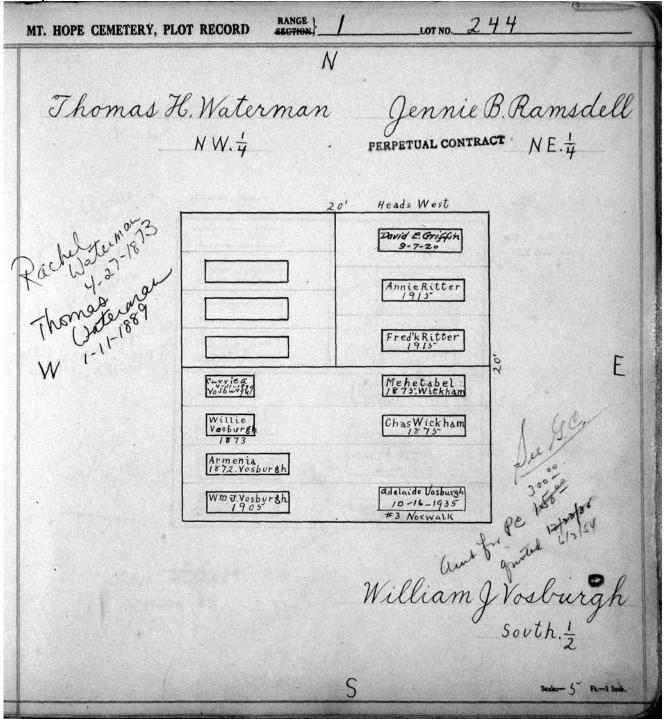
© 2009 Mount Hope Cemetery. Published with permission.



© 2009 Mount Hope Cemetery. Published with permission.



© 2009 Mount Hope Cemetery. Published with permission.

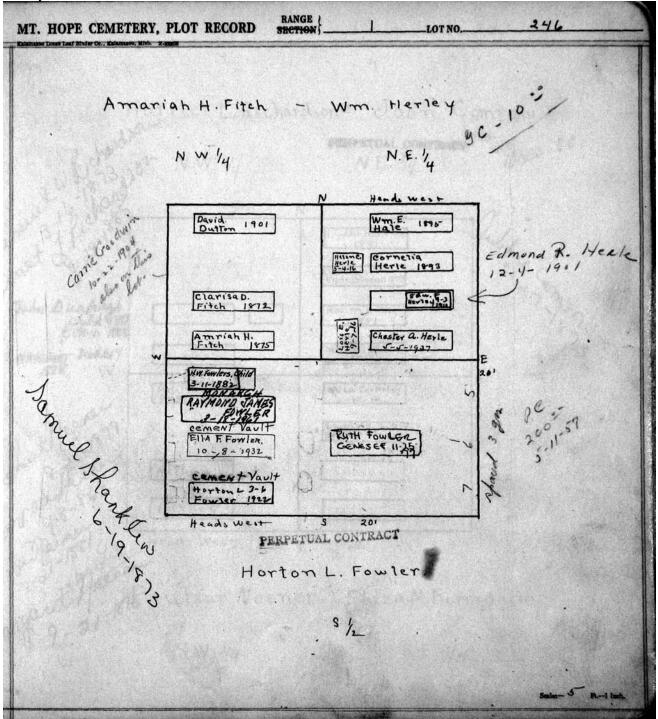


© 2009 Mount Hope Cemetery. Published with permission.

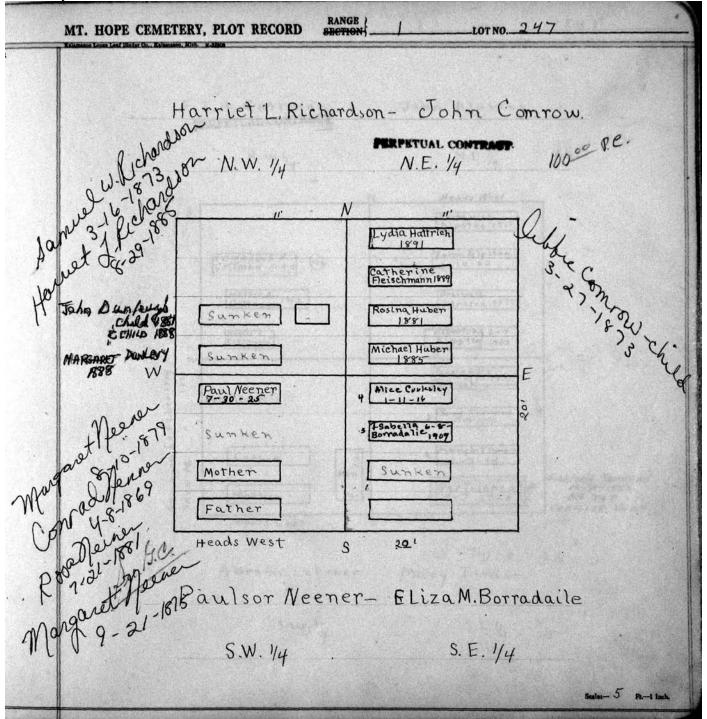
Mount Hope Cemetery

RANGE 245 MT. HOPE CEMETERY, PLOT RECORD LOT NO. J.E. Applin N. W 1/4 John Rickert O N.E. 1/4 Qpplin Weby - 1-1878 Jaby - 1-1878 Ella y. applin Ella y. applin 1-14-1875 Horene applin Horene applin Horene - 3/22/1875 Heads. West. N 20' 101 Louisa 1878 Rickert 3 Julia Applin 10-27-20 Laura INTE Sec. nma Maria Rickert 182 John E S-16 Applin 1921 John Iroy Richert E 20 4 Koepke JOHN FUCAS 3 - 18- 41 -AUGUST L HUSS 3-1-1966 B. Hy Huno Derethea Fuchs 2 11-3-1947 1899 Daniel Fucks 5 John Koepke 1-4-1908 20' 5 John Fuchs^o South V2 Scale- of Ft.-1 Luch.

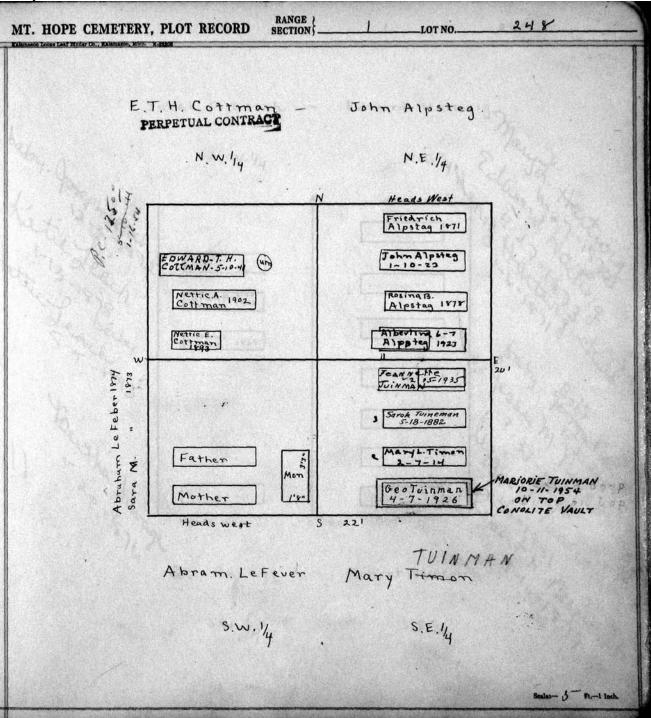
© 2009 Mount Hope Cemetery. Published with permission.



© 2009 Mount Hope Cemetery. Published with permission.

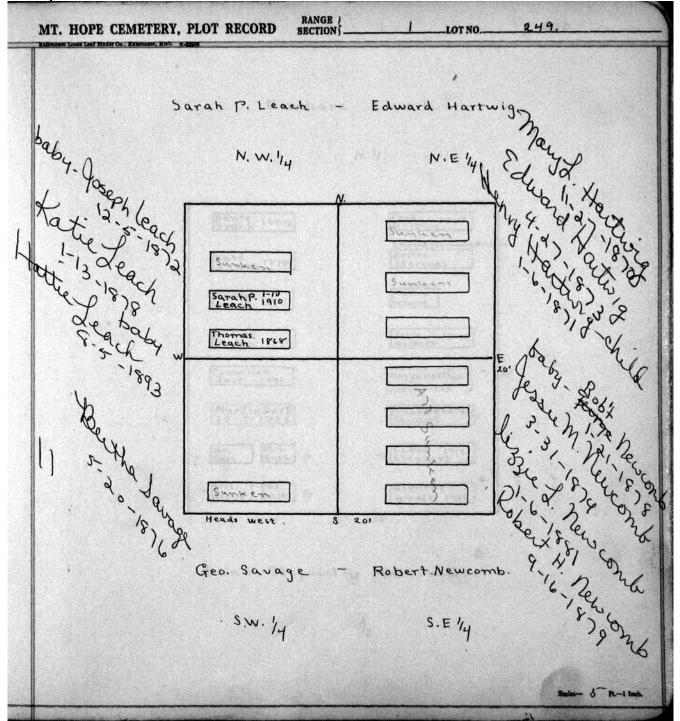


© 2009 Mount Hope Cemetery. Published with permission.

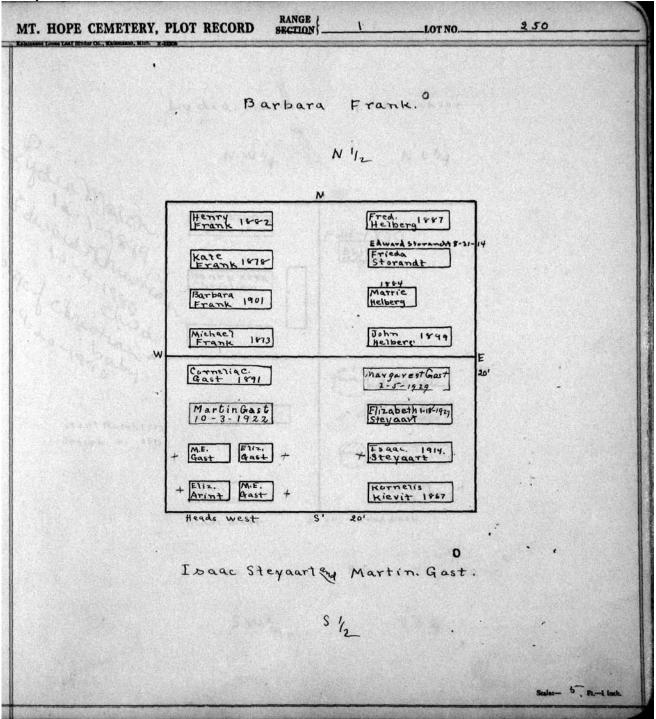


© 2009 Mount Hope Cemetery. Published with permission.

Range 1

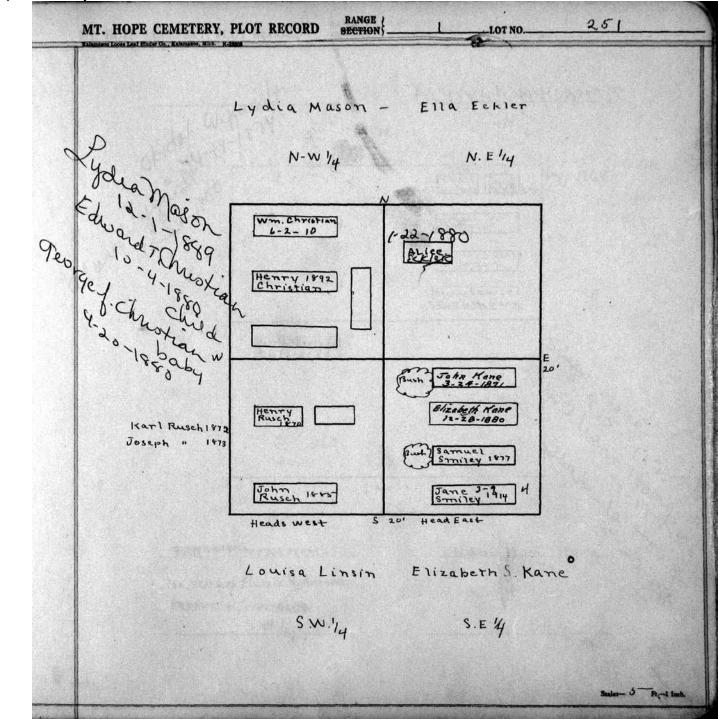


© 2009 Mount Hope Cemetery. Published with permission.

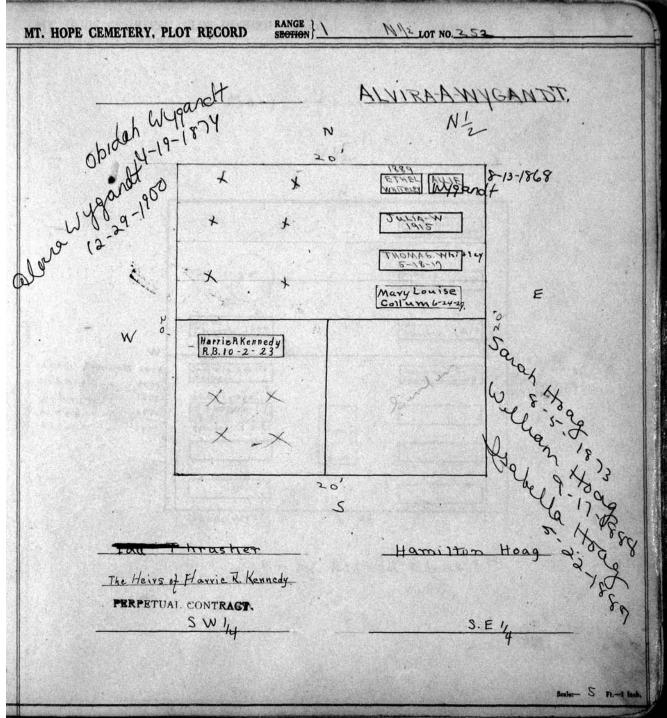


© 2009 Mount Hope Cemetery. Published with permission.

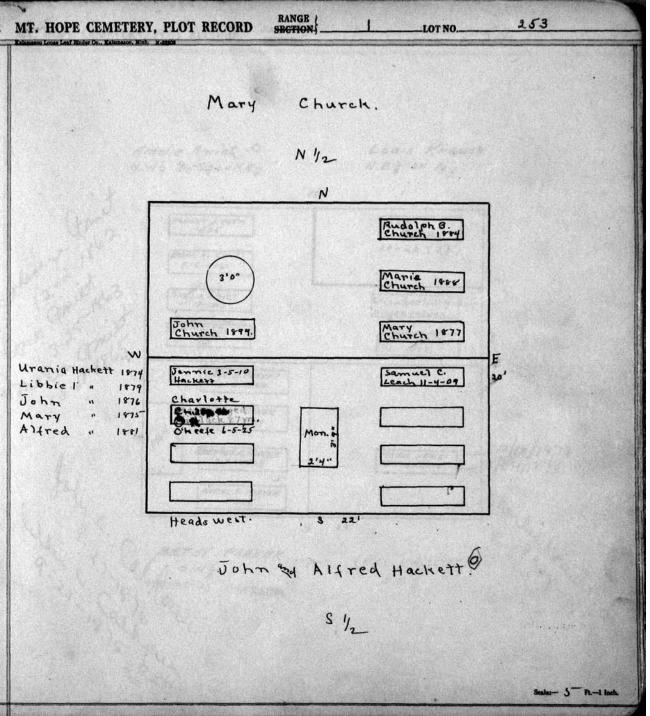
Range 1



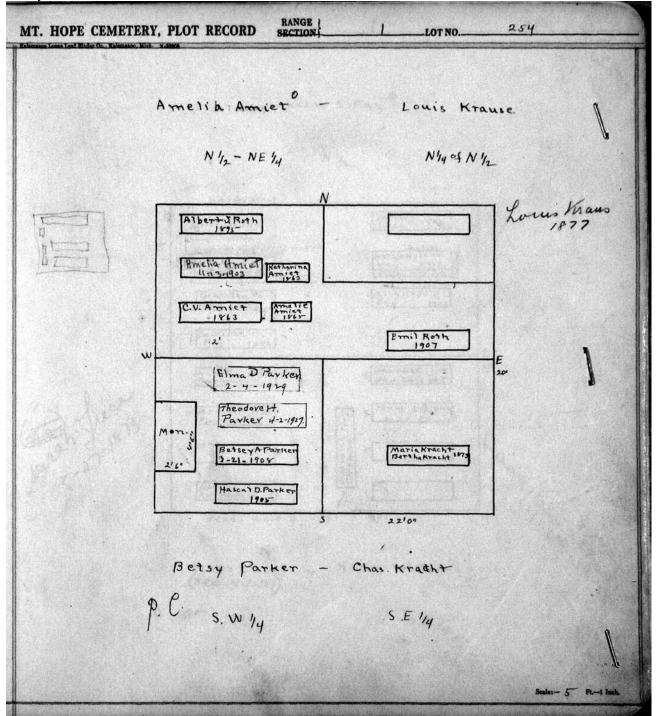
© 2009 Mount Hope Cemetery. Published with permission.



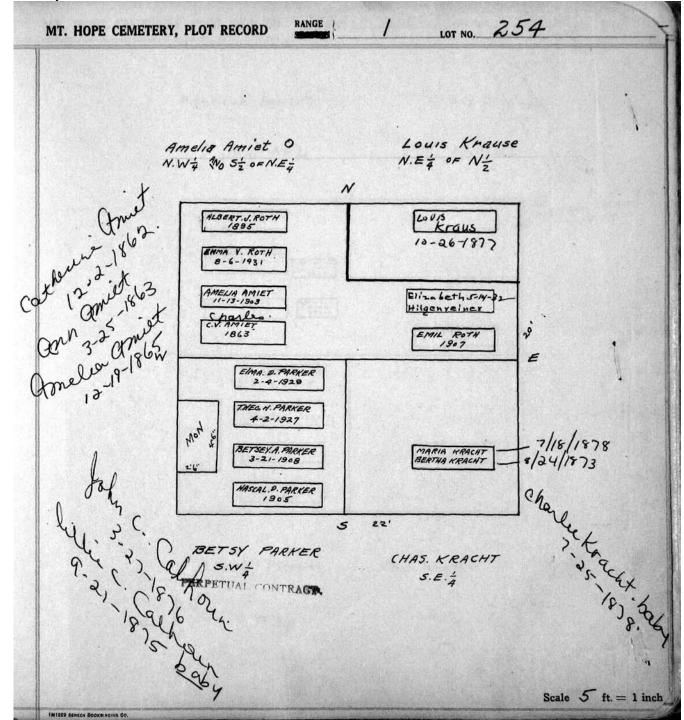
© 2009 Mount Hope Cemetery. Published with permission.



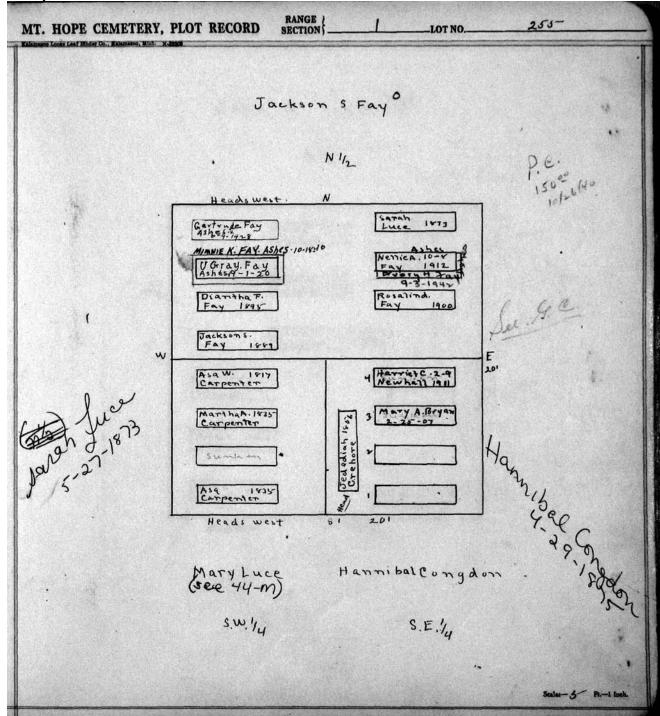
© 2009 Mount Hope Cemetery. Published with permission.



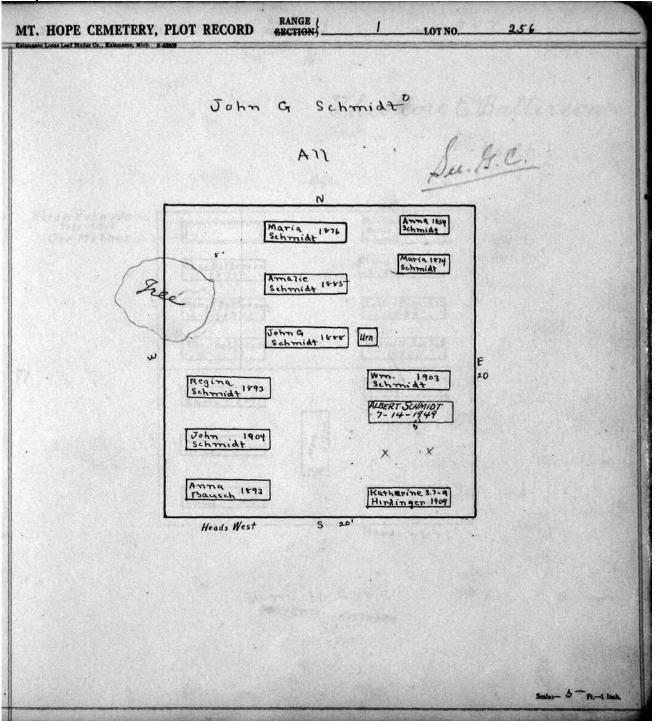
© 2009 Mount Hope Cemetery. Published with permission.



© 2009 Mount Hope Cemetery. Published with permission.

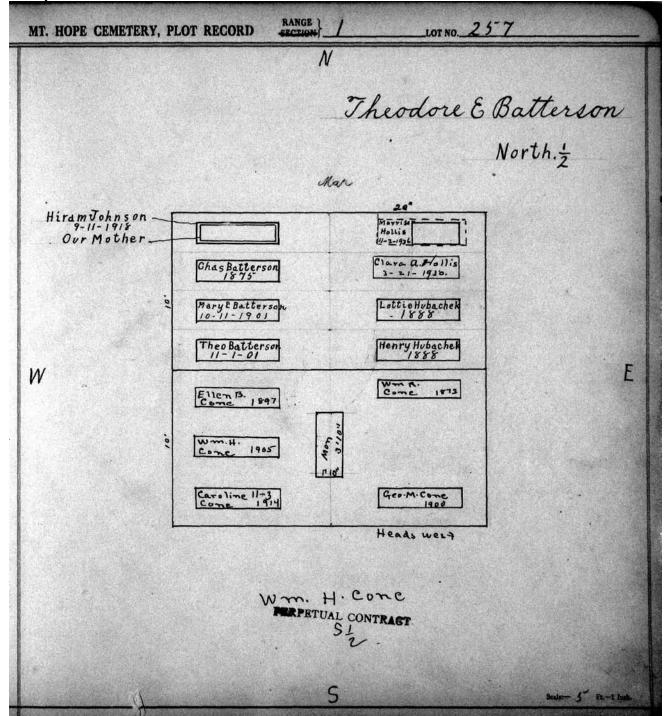


© 2009 Mount Hope Cemetery. Published with permission.

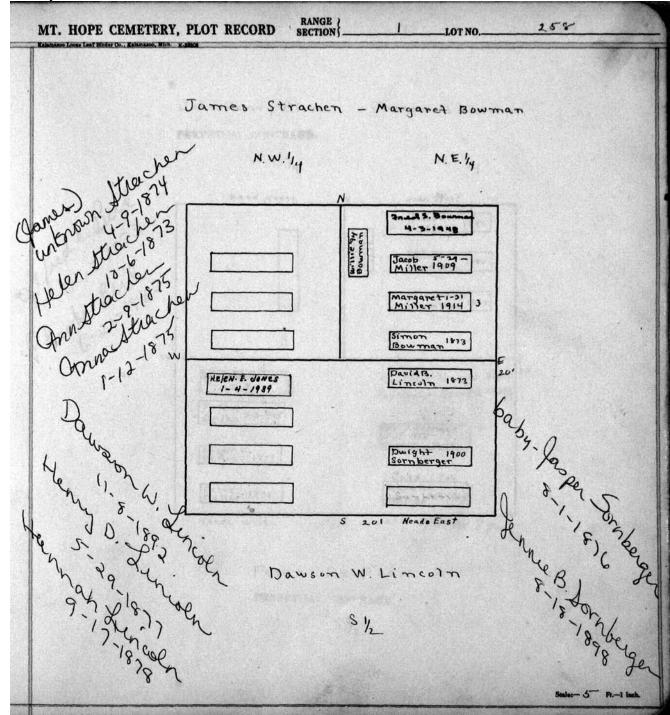


© 2009 Mount Hope Cemetery. Published with permission.

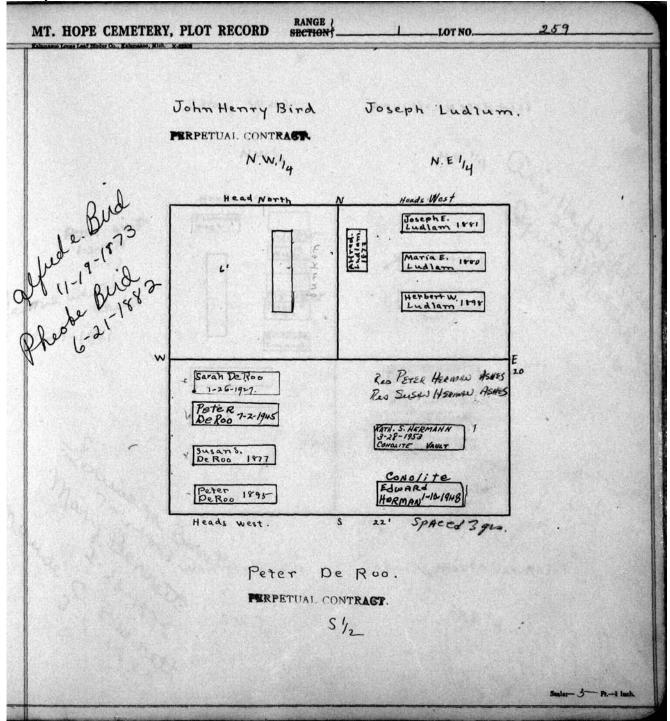
Mount Hope Cemetery



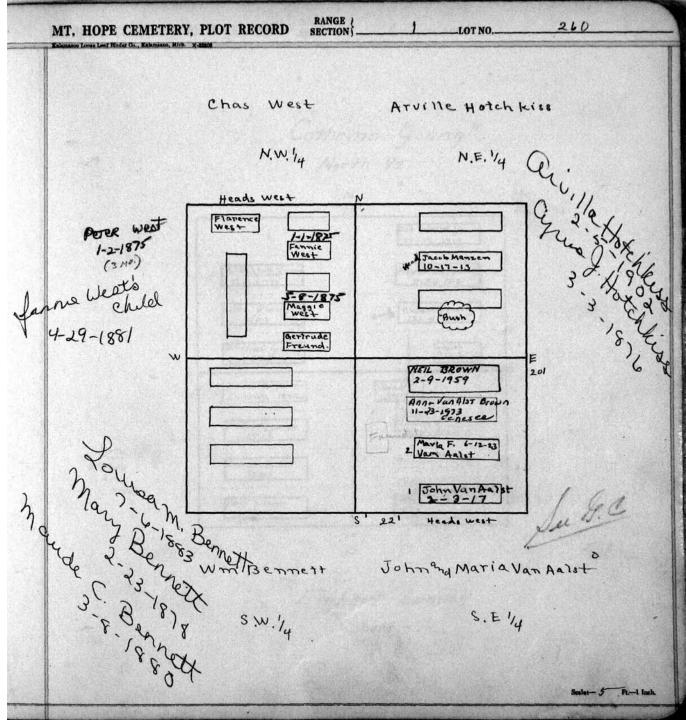
© 2009 Mount Hope Cemetery. Published with permission.



© 2009 Mount Hope Cemetery. Published with permission.



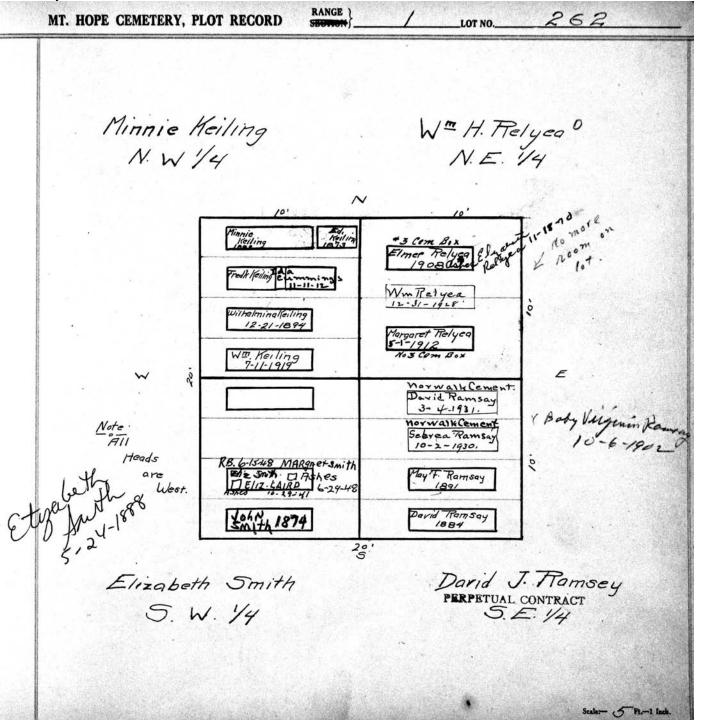
© 2009 Mount Hope Cemetery. Published with permission.



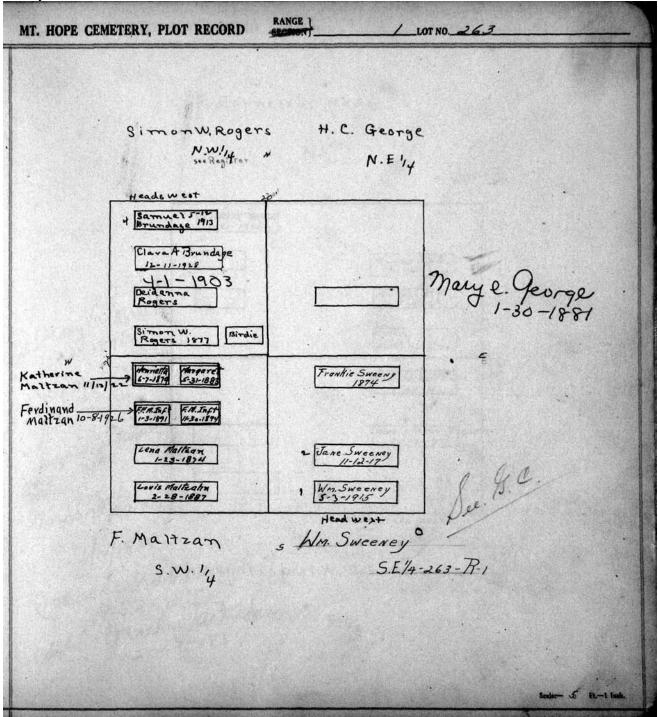
© 2009 Mount Hope Cemetery. Published with permission.

RANGE 261 MT. HOPE CEMETERY, PLOT RECORD LOT NO._ Cathrina Young " North 1/2 N 20' Cathevine Young Got - 10 - 14 Frederick Young 0 Lana young 1 Chas M. Young 11-4 Gottlieb young ANDW . E Anna A 12-7 Lusink 1922 Jannie Lusink Eleel Vault James H. Lusink Embert Lusinks Note Tonneke Lusink 1885 BERTHA A. LUSINK Heads 0 are ONOLITE West. 2-29-1 Denk Lusink 1864 Nilbus Lusink 20' 5 Embert Lusink South - 1/2 Scales- J Ft.-1 Inch.


© 2009 Mount Hope Cemetery. Published with permission.



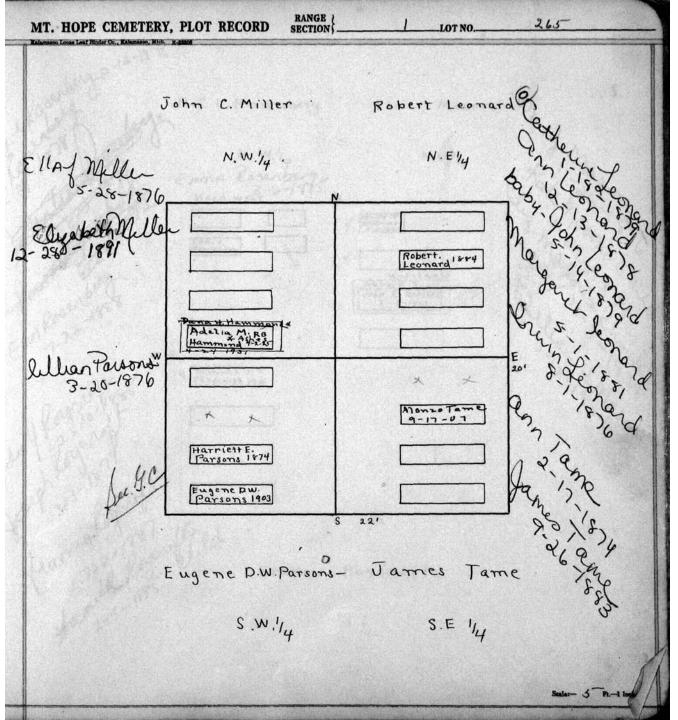
© 2009 Mount Hope Cemetery. Published with permission.



© 2009 Mount Hope Cemetery. Published with permission.

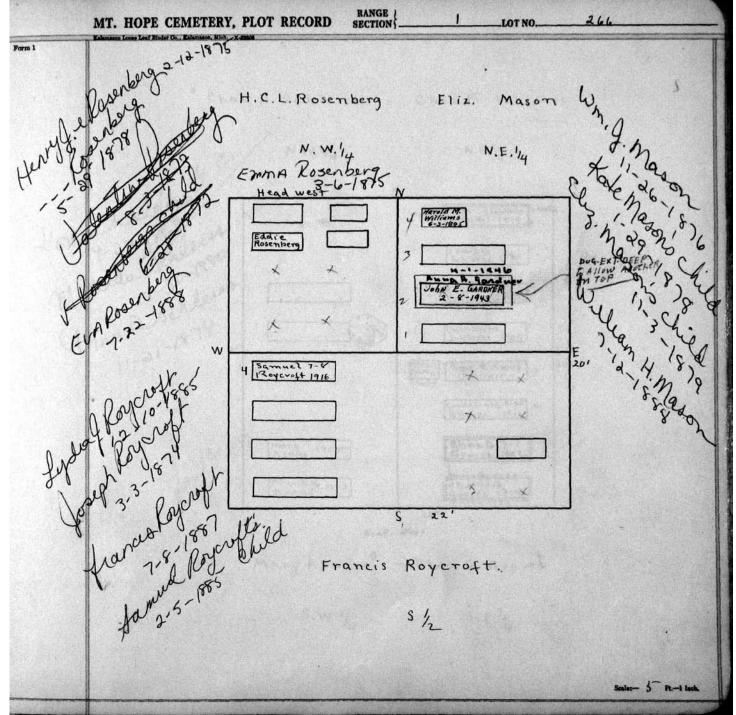


© 2009 Mount Hope Cemetery. Published with permission.

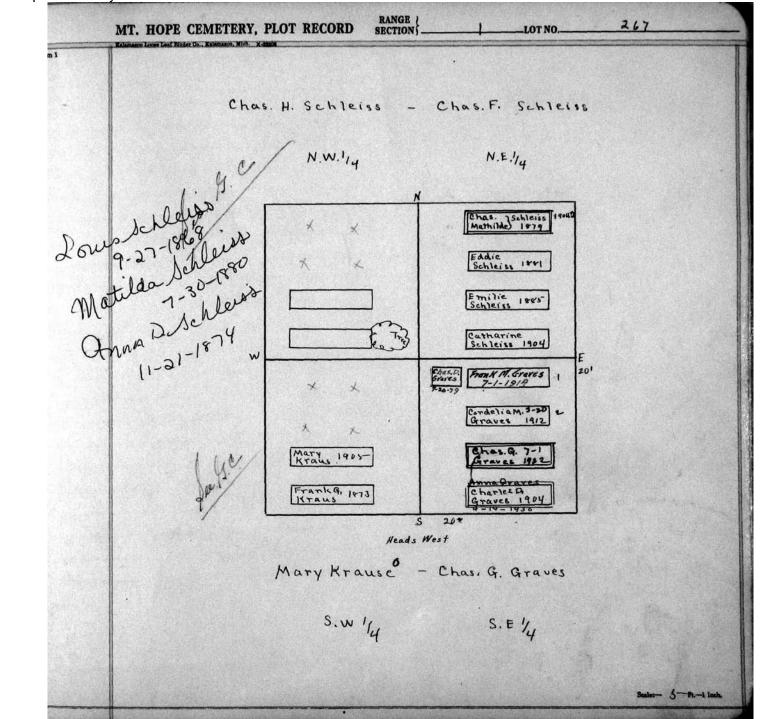


© 2009 Mount Hope Cemetery. Published with permission.

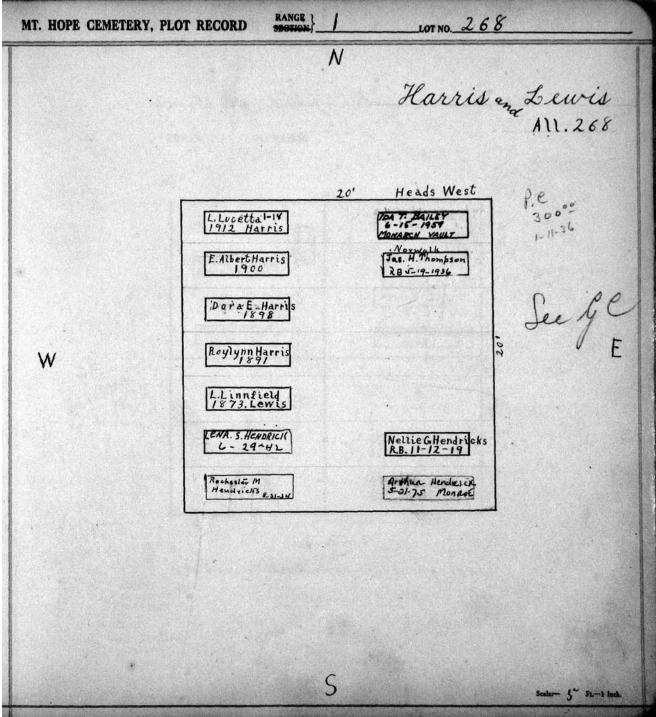
Mount Hope Cemetery



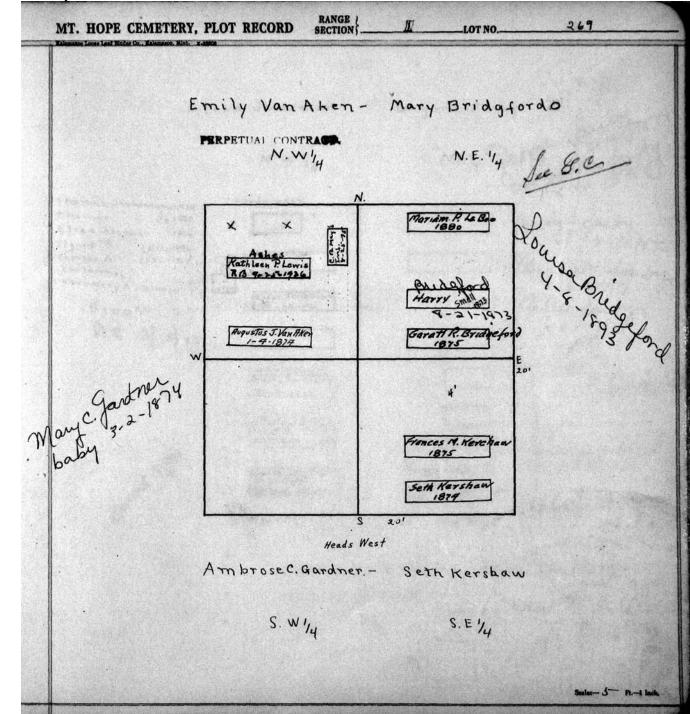
© 2009 Mount Hope Cemetery. Published with permission.



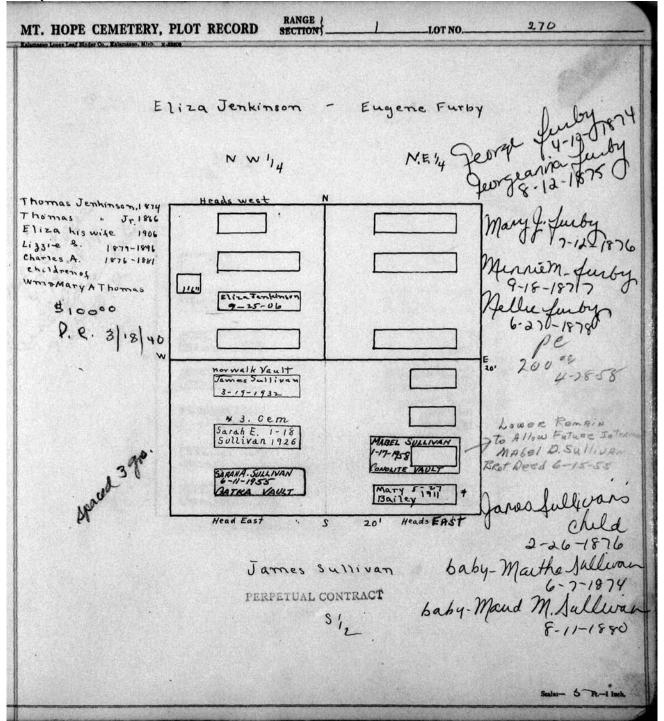
© 2009 Mount Hope Cemetery. Published with permission.



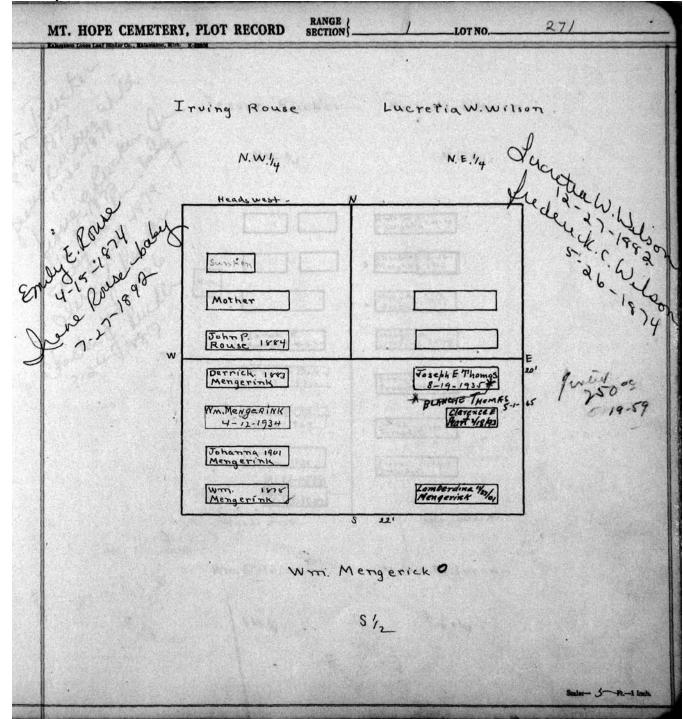
© 2009 Mount Hope Cemetery. Published with permission.



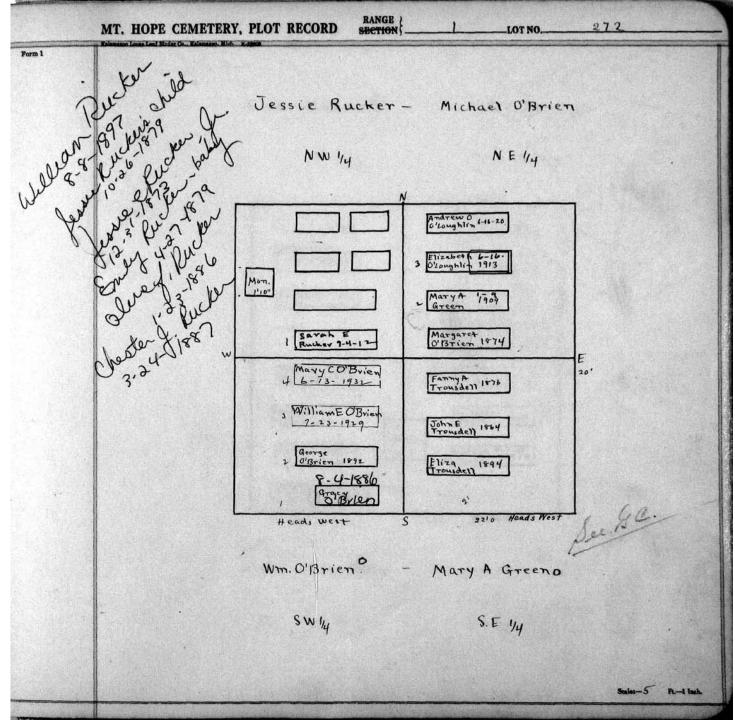
© 2009 Mount Hope Cemetery. Published with permission.



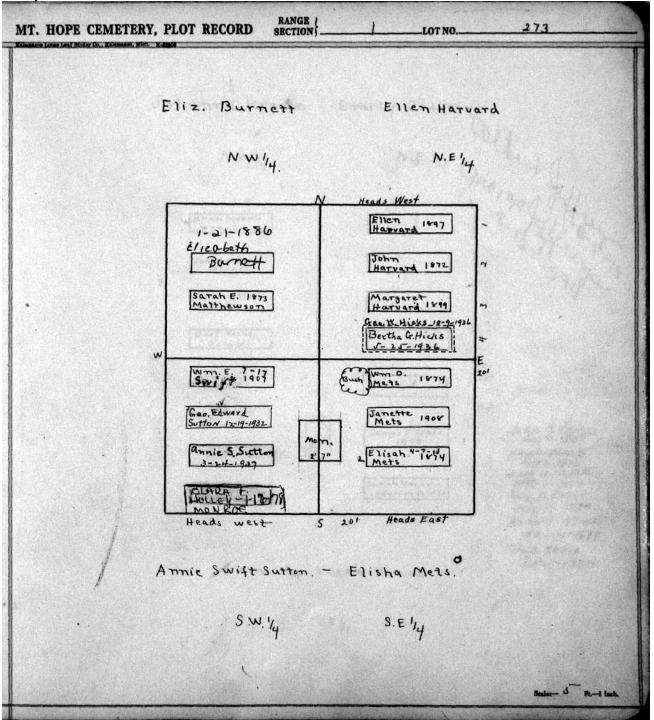
© 2009 Mount Hope Cemetery. Published with permission.



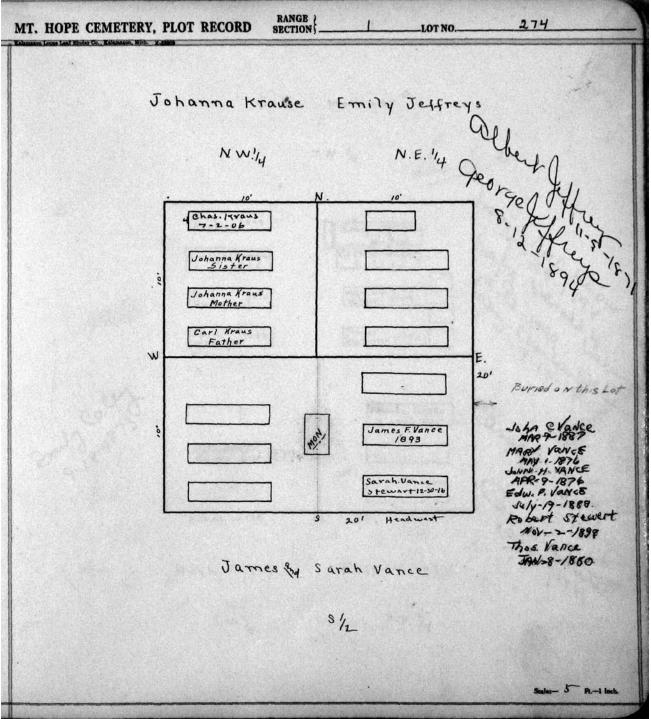
© 2009 Mount Hope Cemetery. Published with permission.



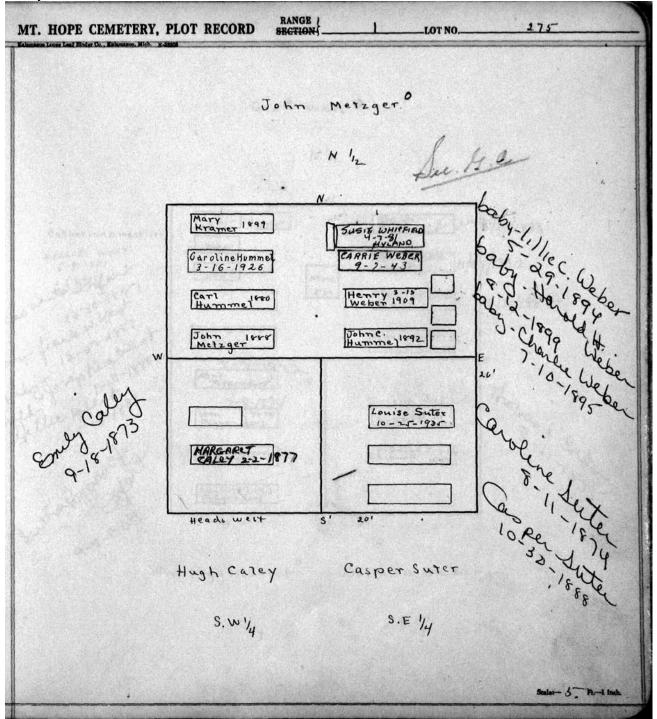
© 2009 Mount Hope Cemetery. Published with permission.



© 2009 Mount Hope Cemetery. Published with permission.

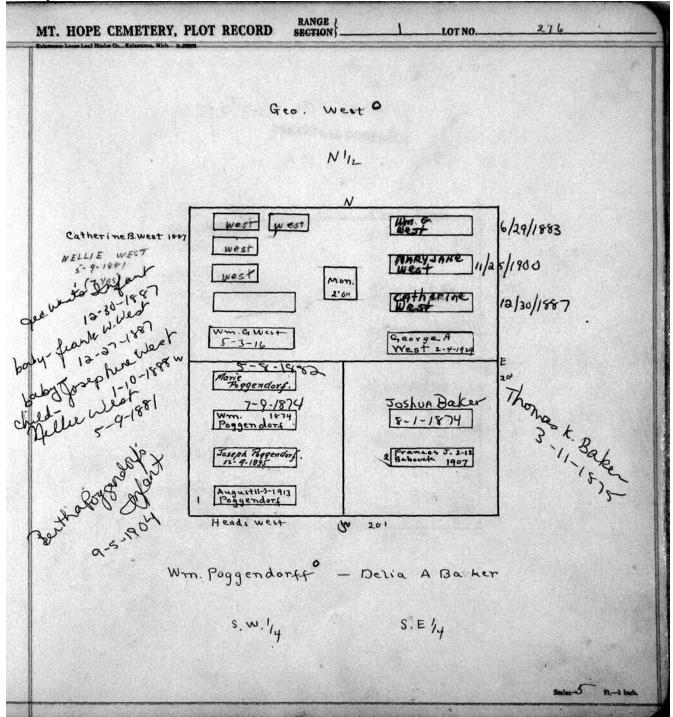


© 2009 Mount Hope Cemetery. Published with permission.

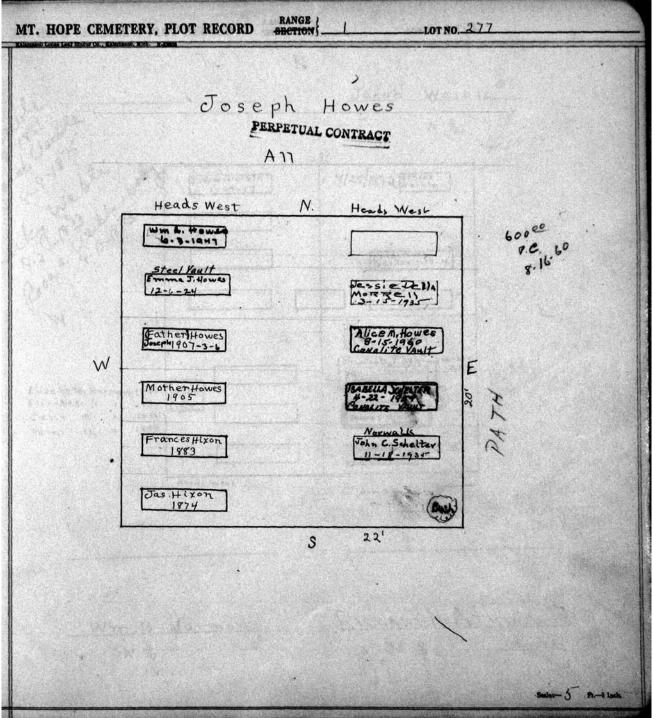


© 2009 Mount Hope Cemetery. Published with permission.

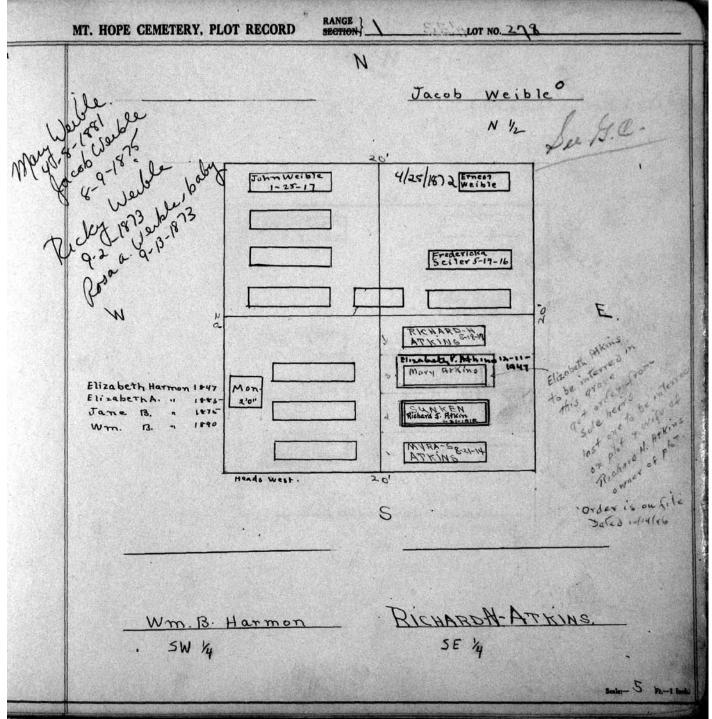
Range 1



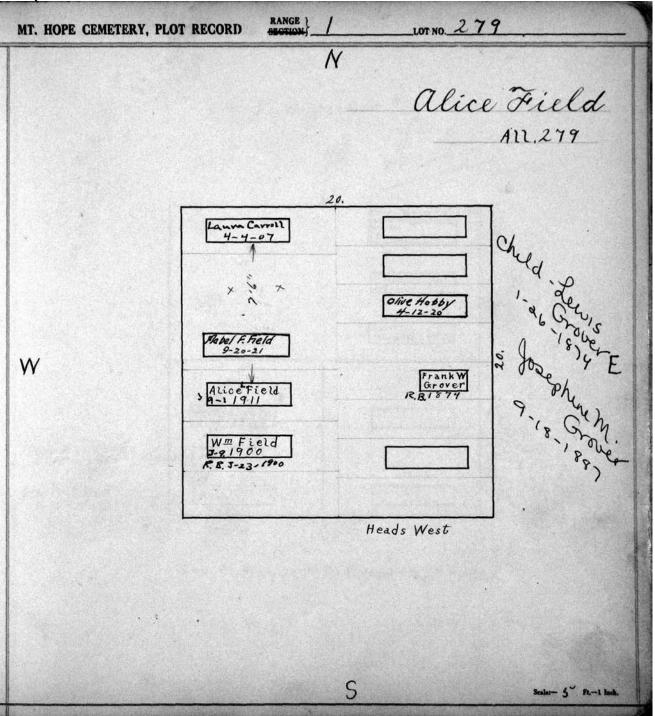
© 2009 Mount Hope Cemetery. Published with permission.



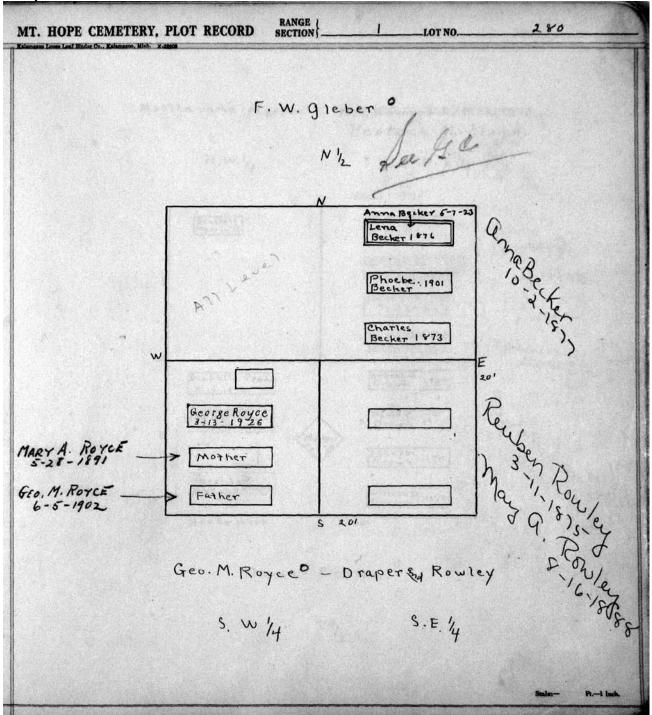
© 2009 Mount Hope Cemetery. Published with permission.



© 2009 Mount Hope Cemetery. Published with permission.



© 2009 Mount Hope Cemetery. Published with permission.



© 2009 Mount Hope Cemetery. Published with permission.