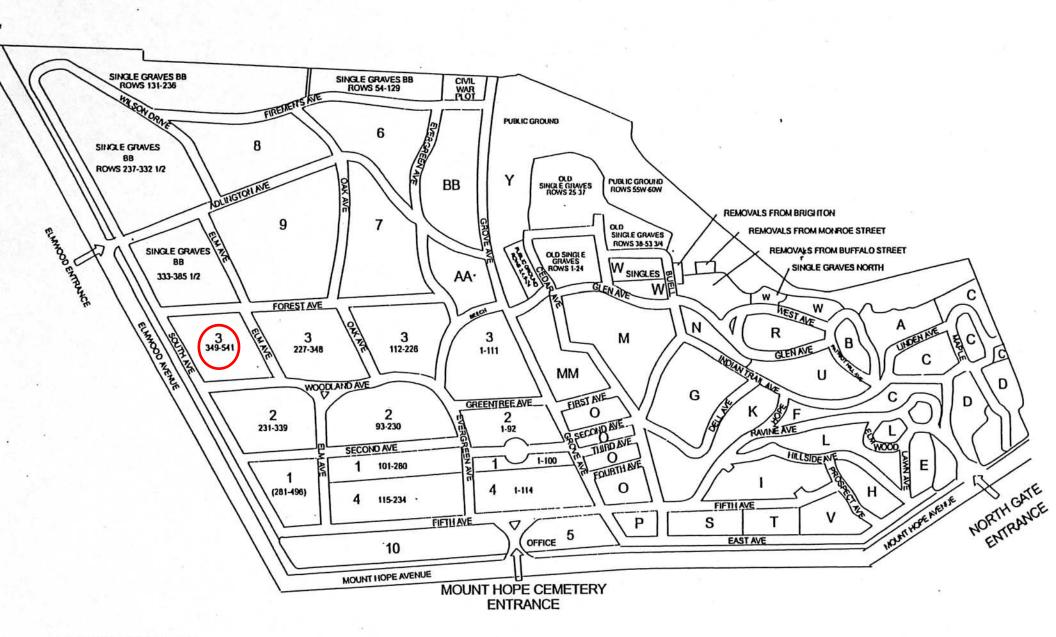


MOUNT HOPE CEMETERY 1133 Mount Hope Avenue Rochester, New York 14620

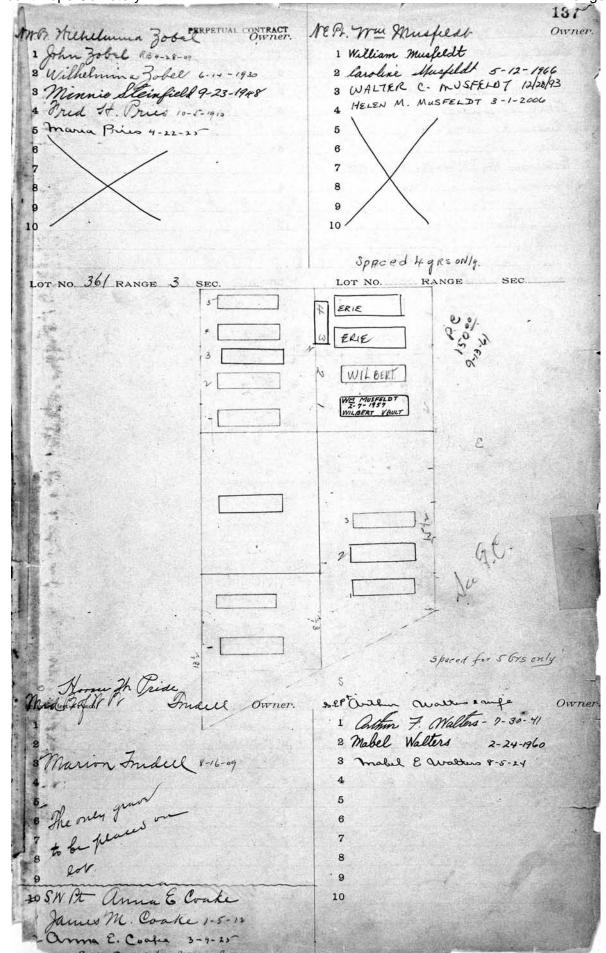


				FC	ORES	T AVI	ENUE	1									—N	1	→	
(541	540	539	538	537	536	535	534	533	532	531	530	529	7/		\				
1/	528	527	526	525	524	523	522	521	520	519	518	517		515						
	1	514	513	512	511	510	509	508	507	506	505	504	503	502						
1	1	501	500	499	498	497	496	495	494	493	492	491	490	489	488	\	/	\		
/	(487	486	485	484	483	482	481	480	479	478	477	476	475	474	1	EN			
	1	7/	473	472	471	470	469	468	467	466	465	464	463	462	461	=,//	EMPL	<u>r</u>	\	
		05/	460	459	458	457	456	455	454	453	452	451	450	449	448	447		The second	1	
		SOUTHAN	1	446	445	444	443	442	441	440	439	438	437	436	435	434	- /	ν.	1	
		1	1/2/	433	432	431	430	429	428	427	426	425	424	423	422	421	420		= -	
			1/20	1	419	418	417	416	415	414	413	412	411	410	409	408	40	-		
			1	/	406	405	404	403	402	401	400	399	398	397	396	395	394	393		\
					1	392	391	390	389	388	387	386	385	384	383	382	381	380		S
					/	379	378	377	376	375	374	373	372	371	370	369	368	367	366	
				4 2 3		11	361	360	359	358	357	356	355	354	353	352	351	350	349	7/
	RA	NGE	3		1	/	365	364	363	362	7.	- A						- 1		
	Lots	349-	-541								WOO	DLAN	VA DI	ENUI	Ε					
The		llespie July Mount Hop		ry		1														_

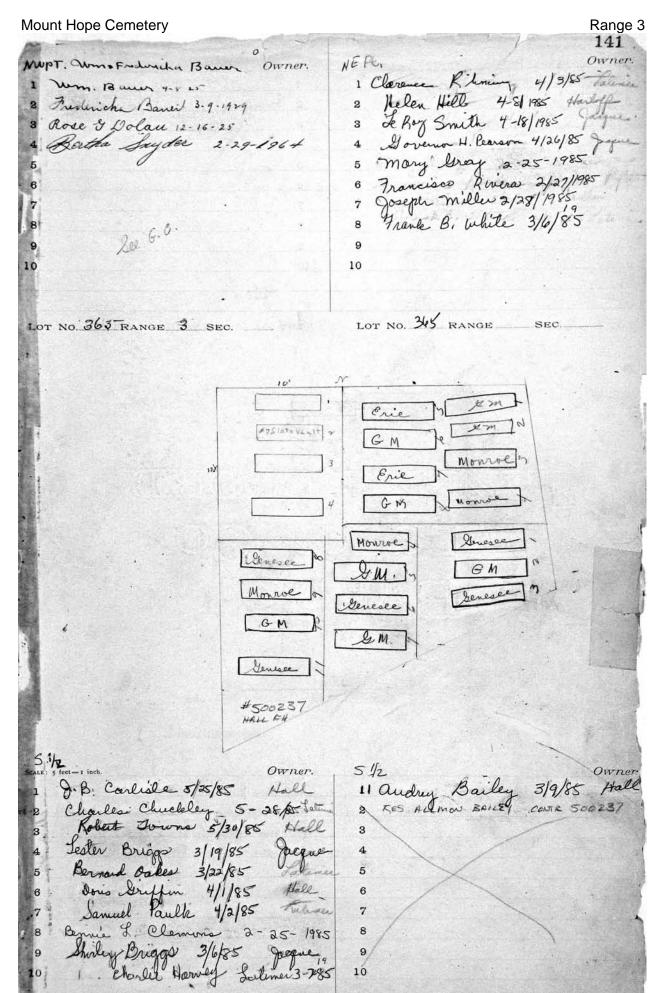
RANGE 3 Lots 349-541

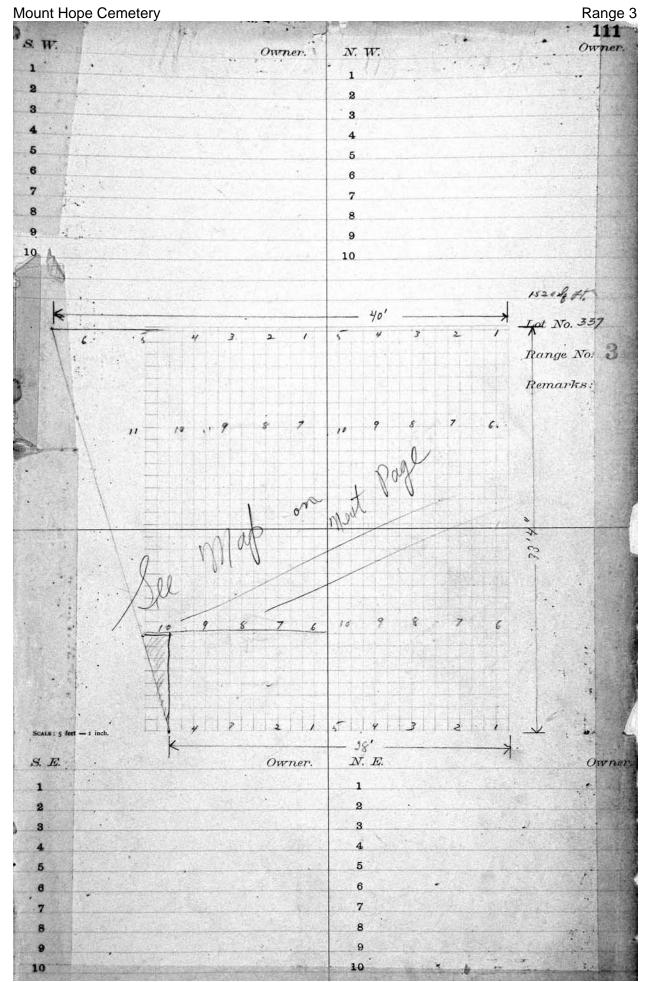
		Forest and Elm going			beginning at Woodland
		est(consider reversing direction)			ve going west
-	T PART	SURNAME		PART	SURNAME
	3 SW pt		365	S 1/2	Griffin
528	NW pt	Billington monument	365	S 1/2	Bailey
527	7 SW 1/4	W. & K. Lawson	361	NE pt	Musfeldt
527	7 NW 1/4	E. & W. Massman	361		
	SW 1/4		379	E pt	Silliman
	NW 1/4		379		
538			392	SE pt	Hanning
537		A. Doerflinger	392		
536		M. Groetsch		SW pt	
536			406	E pt	England Monumemt
		E. Davis	406	W pt	Leusch
535		H. & A. Dreger	419	SE pt	VanAalst
535		J. & L. Steffer	419	SW pt	Buchin
534		W. Langpap	433	E pt	McKitterick
534		W. & B. Schieven .	433	W pt	Sintzenich
533		Klein monument	446	E pt	Blakeslee
533	N 1/2	Vanstallen monument	446	W pt	Flewett
532	S 1/2	J. Klein	460	E pt	Wolters
532	N 1/2	A. Bostwick	460	W pt	May
531		Weibel (4 stones)	473	SW pt	Zuhlke
530		L. & C. Doud	487	W pt	Harding
530		Winans (5 flat stones)	501	SE pt	Eaton
529			501	SW pt	
529					Manzek
529	N 1/2	Grosshaus monument	514	SW pt	Leonard
			528	NE pt	Schwing
		REET SIDE	528	SW pt	Mulholland
		beginning at Woodland			
		West on Elm			LAND AVENUE SIDE
LOT	PART	SURNAME	Begin	ning at S	South Avenue going
349	NE pt	Schmidt	north	to Elm	
366	NE pt	Lee	LOT	PART	SURNAME
366	W pt	Lattin	365	NE pt	L. Smith
380		Coheen	364	SE pt	E. Neiner
380	Control of the contro	Kiellack	363	SE pt	F. Radtke
393		Brooks		SE 1/4	E. & A. Drews
393		Peck	357	SE pt	Weckherlen (3 old stones)
407	NE pt				
407		Kellogg	356	SE pt	Engler monument
		Suhr	355	NE pt	C. Weckherlen
420		Hastings	355	SE pt	C. & W. Kerber
420	W pt	Hanford	354	E pt	T. Baumann
434	NE pt	Young	353	NE pt	W. Pearce
434	NW pt	Wahl	352	SE pt	A. O'Loughlin
447	E pt	Bogart	352	NE pt	F. Eilinger
447	W pt	Liese	350	SE pt	Bain (3 stones)
461	NE pt	Burckhardt	350	NE pt	J. Dunklee monument
461	NW pt	Patterson Monument	349	NE pt	Rosenzweig monument
474	All	Croft			
474	All	Fleig			Frank Gillespie rev June 2002
488	E pt	Flansburg			name and the second
488	Wpt	Billington			The Friends of Mount Hope Cemetery
515	All	Coats			
515	All	Schindler Canada Manuscant			
529	N 1/2	Grosshans Monument			
	200				

A. The Committee of the	133
niver Charles N. Hilts owner.	0 2 . 2 11 . 1. 1
nweek Charles M. Hills owner.	
1 Charles W. Hilts 5-12-1954	1 Margaret D. Michals 6-1-1947
2 Izalina a. Hilts 11-29-1956	2 Notes Michels 7-2-19.0
8	3 Elizabeth Wichols 5-10-15
4 John M. Nally 88 mine	4
5 Charlotte Mc hally	5
e so with the my starty.	
	Quine Mett Margaretha & albert O. Elletz
Su. L.C	\$1 Claus A. Fril. 2-18-16
9 Du.N.	2 Margaret Feil 7-13-1922
10	103 Carrie G. Hamm 7-22-1937
	4 Frederick G. Wartin 12-49-16
	"Spaces for 4 Eus only"
367_ 2	LOT NO BANGE SEC 3
LOT NO. 357 RANGE 3 SEC.	LOT NO. RANGE SEC.
	<i>N</i> .
10.0	0°N
a []	
3	
	• • • • • • • • • • • • • • • • • • •
, i i	
w	
# 7 L	
# 1	
3	
	3 .
MONARCH .	
Space H Boo	PERPETUAL CONTR.
PERPETUAL CONTRACT	
MIN PERPETUAL CONTRACT	20 0 0 0
SCALE: 5 fect = I inch. Pobert J. Smy. Owner.	. Mid Pry So Pt Herman Exichs Owner.
1 Kate Smy. wier	1 Thomas Hicks 2-28-08
2 Robert J. Smy 11-29-1954	2 Harriet a Hickel 9- 23-63
2 1000 of printy 4-23-1963	3 Green Oticke 4-13-1929
3 Mabel Surey 4-23-1963	
	4 gracem. Olant 5-16-1930
5	5
6	BENEFITIAL CONTRACT
7	Quoner, Eliz Mekhulen SEPt.
	1. Of 1. mars 1
	1. Charles Mickelen 10-14-12
10	V. John Weckherlein 11-8-1930
	3. Christina Ders 9.13.18
	4. Charle Michherlen Suft 1-11-1932



ount hope demetery	Itali
140 hrs 1. 1.	WER Sense Christian Own
Mit - Sophie Schwader Owner	r. N. IT string Whistian
2 Erecka D. Dehwader 8-27-19	2 Mary Christian 5-23-1936
3 lmma Schwader Seffery 4-12-1	
4	4 Lee File
5 See G.C.	5
6	6
7 Spaces for oney 4 grans	7 Spaced for 4 graves only.
8	8
9	9
10	10
LOT NO.364 RANGE 3 SEC.	LOT NO. RANGE SEC.
	r
	1-10
	WilberTVault 13
	# H _ # H
	1
	73
	S
	ue e - A
It back in William Baner owner	n. SEPt Bertha Anyder Own
1 6mma Gross 6-5-19	1 higgie Neiner 5-17-1913
a Dorothy V. Grossi 6-2-17	2 Frieda Rich 4-11-25
3 anna Achmun (-27.1,3	
4 Elfreda Baner 3-28-1910	4 200 G.C.
5	5
·	6
of Spaces for only 4 graves &	7
8	8
9	9
0	10
	Note, Spaul for 4 graves may.



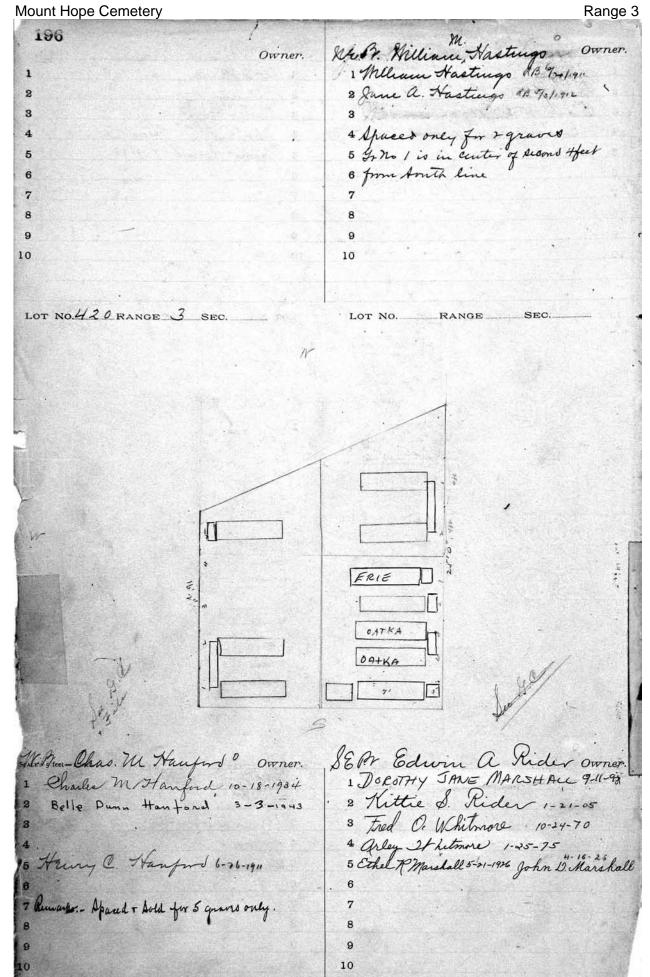


10

mount repo Cometery	i taligo (
Hulda Schaffer Mitthen. 1 John N. Schaffer 10-29-99 20 Hulda Begker 11-29-12 3 A. M. Schaffer R 3-2+0- 4 Rose M. E. Filton 7-7-09 5 6 7 8 9 10	Sole to Geograms Blishfalls 175 William H. May Navar 16 Wheter. 1 William H. Kewer - 8-30-44 2 5. man Mc Gaeren 1-13-1941 3 Corpe F. Bielefeldt 2-13-1963 4 Anna Bielefeldt 5-28-1958 5 6 7 Magrain + Van Knun fodies moors to 8 M/ 220 R4 1978/09 + lof sole 9 10
200	
LOT NO. 399 RANGE 3 SEC.	LOT NO. RANGE SEC.
	N
	2 .
	Cared
	m Spaced horsonly
, F /	HORA
	· · · · · · · · · · · · · · · · · · ·
	WILLEGE !
	HI NOTE:
	* 3 Princled Remains of
	Kathen + Candith
	The same of the sa
	Cortant. 4-15-59.
	L L
	Wood Control of the C
	Y F
	PERPETUAL CONTRACT
	& E/4 Owner
Scale & marie F Schulick SW/16 wner.	SEH - Owner
, 1 Ernest H. Leiblee 4-5-04	1 Leither M Cason 11-17-1964
2 Grorgiana Grok 8-31-03	2 Ella Caron - 8-17-79 Corbett
3 Marie M. Schulik 5-9-1953	3 Jacob Contiant 4-200
4 Cornelius Schulek 4-9-1956	Space & Contant & 8-45- Ashes 3 facob Contant 4-30 ashs of MASSINATHLESN CONTANT 7-31-1860 Clared & 23-8
5 Melin J. Schulick 1717-32,	· 5 Jennie a hum Stelle Ing.
6	5 % Kathleen blicquennoi 2 15 24
7	7
8	8
9	9
10	10

March Bar W. Mir	PERPETUAL CONTRACT 181
NWH Eliz + Kate Milson Owner.	n4.14 Cornelius M. Williams Owner.
2 Elizabeth Wilson 11-1-11	1 Comelius M. Williams 5-2-1933 2 Mary Williams 9-3-1957
3 Charles Henry Koekler 10-16-1950	3 Harold Williams 11-12-1952
	그게 하는 내가 있다. 그는 사람들은 사람들은 사람들이 가장 하는 사람들이 얼마나 하는 것이 없다.
4 Kate W. Kophler 12-13-1954 5 Just E. Ma Brine 11-14-23 xxx Jug	5 Wildud C. Williams
sacro Marchine 11-17 D xxx Jug	5 Willaud C. Millaud
7	
8	
9	9
.0	10
LOT NO. 405 RANGE 3 SEC.	LOT NO. RANGE SEC.
Genesee xyy De Rulessee Deluye	up .
Rulester Delingle	10 69
	CONOLITE 2 P.C. 2-7-58
h ·	3-7-58
	Buny Henry # muents Grave #1 per ple
	Grave d' ser ple
	conolite 2
	F. 200
	OATKA 3
	Monter 5 This Grave Bug xxx Buy to Allow Another Thire meet
	Monter 5: 10 High the Con Tok
- - - - - - - - - -	
Su. G.C.	
pu.	· 一个一个一个一个一个一个一个一个一个一个一个一个一个一个一个一个一个一个一个
	He Wilhelmina Mulins Owner
Missinewa L. Wagant Owner.	1 Frederick Muens 5-9-1905
1 William S. Wragant 12-1-08	Theduck mich
2	2 wighelmina e. Muena 5-5-1947
8	3 George Muens. 9-27-1960
	A Uma Muens 12-28-1960
	Adolphine e. Muens 10/22/25
	6
	7
8	8
	9
	10

© 2009 Mount Hope Cemetery. Published with permission.



10


3 John J. Drews - 10-15-40 4 Augusta Drews 9/11/14 Augusta K. Farnett 4-15-1946 5 anna Drews. 1-2700 Baby Drews War- ST 5 Mary Rudolph 7-15-1947

10

Mount Hope Cemetery	Range 3
NW/4, Otto Greinke Owner. 1 Otto Greinke 11-14-1949 2 Combin heinke 1-8-39 3 Usie Greinke 12-19-1 Edit Male wing 4 Otto a Freda Frinke heiner 14-18-5 5 August Frunke Milland St Grinde 10-14-18 6 7 8 9 10	5 Res Gerald Extrans 4 14 Now (ple) 6 7 8 9 10
LOT NO. 425 RANGE SEC.	LOT NO. RANGE SEC.
Winter CONOLITE CONOLITE CONOLITE CONOLITE CONOLITE	ITYPOLITY SINTE WH CONONTRIVE S OT S S S S S S S S S S S S S
SCALES Ald 44 inch. Milhelin Michbrodt Owner. 1 William Weichbrodt 7-30-1956 2 Louise Weichbrodt 3-22-1949 3 4 5 Vialla Weichbrodt Viewers 4/7/03 6 7 18	SE4 Barl Horn Owner. 1 Carl Horn 10/13/13. 2 Hansta Hom - 3-9-45 4 Frank Hom: 8-3-44 5 August Micklei 1227-02. 6 7 8 9

10

9



218	is a second			
NW. W Henry Hammerle Owner.	NE/4 Isaballe M. Havill Own			
1 Ella M. Hammerle 11-25-03	1 1 1 1 1 1 1 1 1 1 1 1 1 1 1 1 1 1 1 1			
2 Henry M. Nammerle 7-15-53	2 Rose E. Harill "-9-03			
3 Adelin of Hammele 7-1-71	3 mabel m Denel 3-4-1931.			
4 Frances A Hammele 7-1-71	4			
5 Louise Hogle 3. 23. 26	5			
6	6			
7	7- 4-18			
8	8			
9	9			
10	10			
LOT NOHH2 RANGE 3 SEC.	LOT NO. RANGE SEC.			
n				
F				
x Ashes				
e arm eric				
MONARCH.30"				
Monarch.30				
tulli "				
13 MONARCH 2				
THO WARCH				
36				
State of the state				
THE				
PERPETUAL CONTRACT				
PERPETUAL CONTRACT				
son Wifet inch. Ida Lidwig owner.	DE/4 Kate L. St. John own			
1 John Ludwig J-2-64	1			
2 Oda m Ludwig 4-16-1934	2			
3 Wm Ludwig 7-19-1965	3 nancy J. Hong 11-28-03			
4 Edith Q. Ludwig 10-31-85.	4			
5	5			
6	6			
7				
8	7			
	7 8			
9	8			

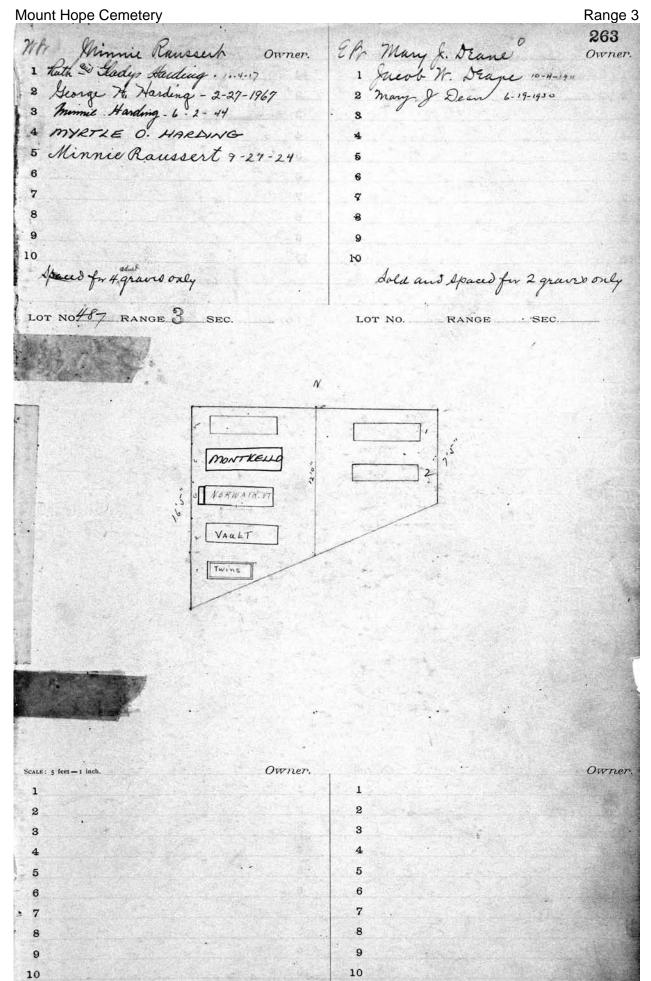
ount Hope Cemetery			Rang
Att. Sarah Flewitt Owner.			Own
He, Parah Elewitt Owner.			
	1		
	2	* 5	
3	3		
4 (A) (A) (A) (B) (B) (B) (B) (B) (B) (B) (B) (B) (B	4		
5	5		
3	6		
- 6	7		
	8		
	9		
	10		
LOT NO. HH 6 RANGE 3 SEC.	LOT NO.	RANGE S	EC
17701- 34			
is Gel. Ye Susset pay I clause in deck.			0.194
		E) *	
		1640	
		100	
		4	North
\ \ \ \ \ \ \ \ \ \ \ \ \ \ \ \ \ \ \			
		w 10	
		477 E	
		Conolite	
\ s 7 2	5 4 3	, la	
	25'	PERPETUAL CONT	RACT .
		15t. + 2-d. B	io.ong.
	٤		
() ()			
est Pf. alice Blakislee. Owner.			Own
Right of Be 4 - 100 1-9-1927	1		
Ruept L. Blakeslee 1-9-1957 Alice Blakeslee 4-26-1951	2		
	3		
	4		
	Annual Control of the		
	5		
	5 6		
	6		
	6 7		

© 2009 Mount Hope Cemetery. Published with permission.


10

Mount Hope Cemetery	Range 3
NW 4 Geo. Hot many E. Eighine. Owner. 1 George H. Eighne 8-31-1935 8 Neary E. Eighne 9-23-1936 8 George L. Eighne 8-2-1946 4 Florence Eighne 11-7-1929 8 9 10	Welle L. Johnston Owner. 1 Seo Francisco Johnston RB 6-7-1955 2 Lottie Johnston 7-16-1912 3 Henry m. Donald 3-5-1721 4 Adelbert H. Flynn 4-11-06 5 James Green 2/20/5
LOT NO. 45-9 RANGE 3 SEC.	LOT NO. 45 9 RANGE 3 SEC.
Spaced + Fraves Proposition of State Yauth 3	** -
	CONOlite -
Le go	<u> </u>
scal Webt in John Bauerle Owner. 1 John Bauerle 7-29-1911 2 Rose S. Bauerle -5-9-1939 3 Hithelin Bauerle 3-8-06 4 Johanna M. Elliot 11-19-1956 5 Ernest Fernhaber, 12-16-15- 6	FERFETUAL CONTRACT SE/4 Jos Con Rellie G. Stottle Owner 1 Nellie Grace Stottle 11-5-1951 2 amor. J. Stottle - 5-13-42 3 Louis St. Stottle 4-22-13 4 Mary Stood Stottle 1-15-13 5 Noah Stottle 1-21-05 6 7
9	9

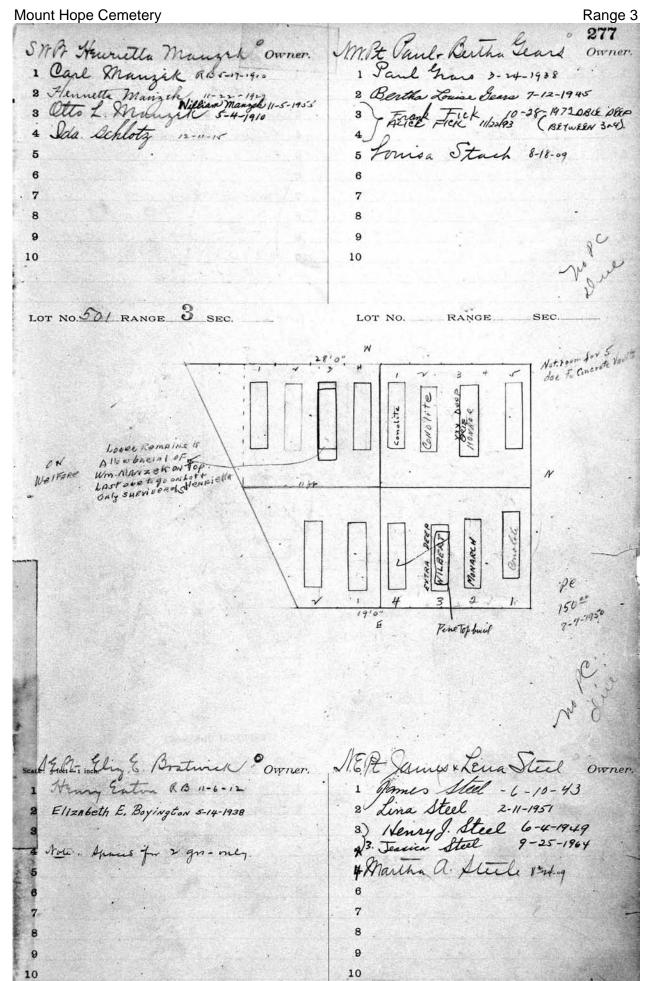
Mount Hope Cemetery			Range 3
all, Haak Price - Diler	y Owner.	All, Haak, Price, Witeox	Owner.
1		1	
2		2	
3		3	, Ç.
4		4	
5		5	
6		6	
7		7	
8		8	· 4 %
9		9	2.5
0		10	
LOT NO. 41 RANGE 3 S			
LOT NO. 4 RANGE 3 SI	EĊ	LOT NO. RANGE SEC.	
	N		
		10/	
		Edna Strabb .	
		\p\	
		LEON CROFF	
		· <u> </u>	
	2-16-1953	CONDUITE VALLET	
₹6,	JOSH MORTAUGH 3-11-1942	Alberts (13)	
1 40	NAME OF TAXABLE PARTY.	0 %	
327	HENRY PRICE	Mary Haak	21 5
Par W	Sarah Alma 12-18 Murtaugh 1925	i le '	0 5
6 11		×3 × 1° p	15 %
	Price 5-1-22	y Sec	Or A
· ·	Altheda Rot 12-23-07	Frederich L. S.C.	1,0
		Stejialeuk	
	ROSE PRICE 6-16-43	12-19-14-1929.	Nop
	ی		
Ell of Howark Price + Wil	evy Owner.	all Haak Price - Hileox	Owner.
		1	
		2	
		1.4	
<u>.</u>		5	
		5	
4 5 6 7 8		5 6	
8 7		5 6 7	



Mount Hope Cemetery		Range 3
264	001 0	6 0 m 121 10
Mast Pt. Charles	L. Kunn Owner.	East Ot Margaret Plansburg Owner.
1 Chas. L. Warner	3-6-25	
2 May Manner	/ 6-1 9 -1411	3 Margaret Handling 1-25-1246
		3 Margaret Hangling 1-25-1246
4 .		4
6		, v/
7		6 7 8
8		8
9		9
10		10
Sold - Spaces for	2- Gris only	Spairs for 3 gro only.
	Children Co.	
LOT NOH88 RANGE	SEC.	LOT NO. RANGE SEC.
	*	·
		- j
SCALE: 5 feet—I inch.		
1	Owner.	Owner.
2		2
3		3
4		4
5		5
6		6
7		7
8	1	8
9		9
10		10



wount nope Cemetery	Kange
268 PERPETUAL CONTRACT	PERPETUAL CONTRACT
	ne.4. nw./4 Lewis a. Stong owner
Mit ne / Lewis a. Hong owner.	1 Charles owner
	1 Lewis a. Hoag 5-28-1956
3	3 Margaret & Hong - Ermin Hong 51149
3	3 Margaret & Stong 5-6-07
	4
5	5.
6	6
7.	7
8	8
9	9
10	10
LOT NO 49 X RANGE 3 SEC.	LOT NO. RANGE SEC.
	ETUAL CONTRACT
	CONOLITE .
	- VIOLITE -
	Shire 1
5	
" Vilbert	
	× .
	*
	S. C. M. A. R. L. MARINE
	5
	1/
An heathboury Stubruranch Owner.	18/4 Caroline Magne O " Owner
	1 General Con Trion 1 2021
1 John A. Stubruranch 10-19-07	1 George Murgan (Amiste Magin) RB 130/07
2 Mary Stubenrauch. 255-17	2 Egisline Magin insin
3 My C. Stuburad. 410-18	3 George Magin . 3-11-1940 .
4 Vera th. Nilson 5-10-74.	4 Christin Marin 3-51001
-Ol Cott	4 Christina Magin 3-5-1951
5 John C. Stubenrod 12-28-1950	5 August Magin 69-1955
6	6
7	7
	•
9	9
10	10



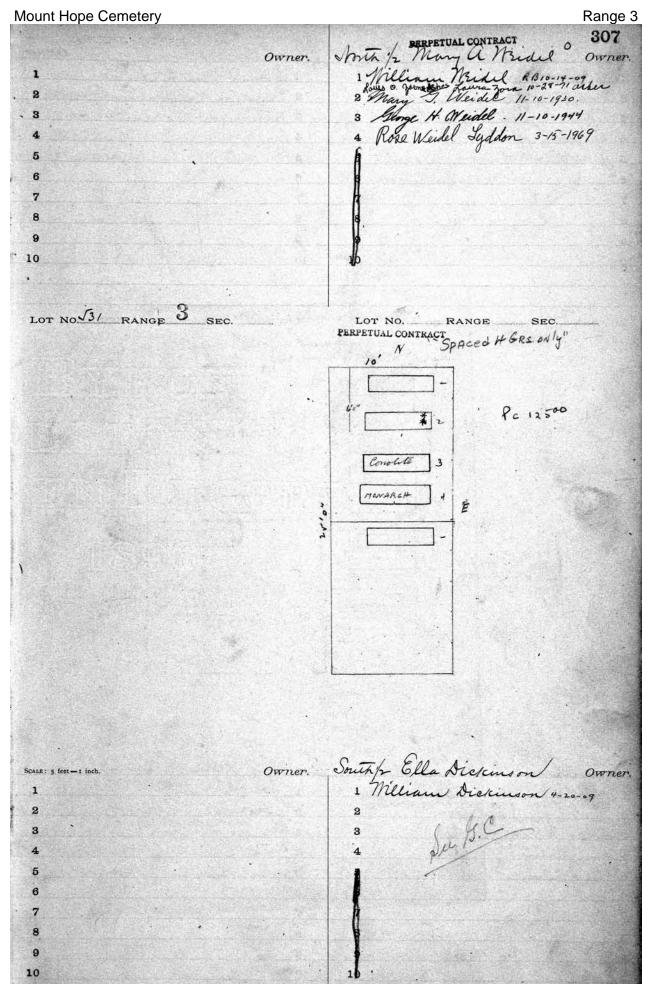
© 2009 Mount Hope Cemetery. Published with permission.

3/2 Hrmy Staits R.B. 1/8/24

10

© 2009 Mount Hope Cemetery. Published with permission.

10



ount Hope Cemetery			Range
			313
	Owner.	alone and a second	Owner
1		1	
2		2	
8		8	
4		4	
5		5	
6		6	
7		7	,
8		8	
9		9	
10		10	
LOT NORANGE	· · ·	LOT NO. RANGE	Sno
LOT NO. RANGE	SEC.	LOT RO. RANGE	SEC.
			al all and a second
SCALE: 5 feet - r inch.	Owner.		Owne
1		.1	
2		2	
3		3	
4		4	
5		5	
6		6	
7		7	
8		8	
9		9	
10		10	