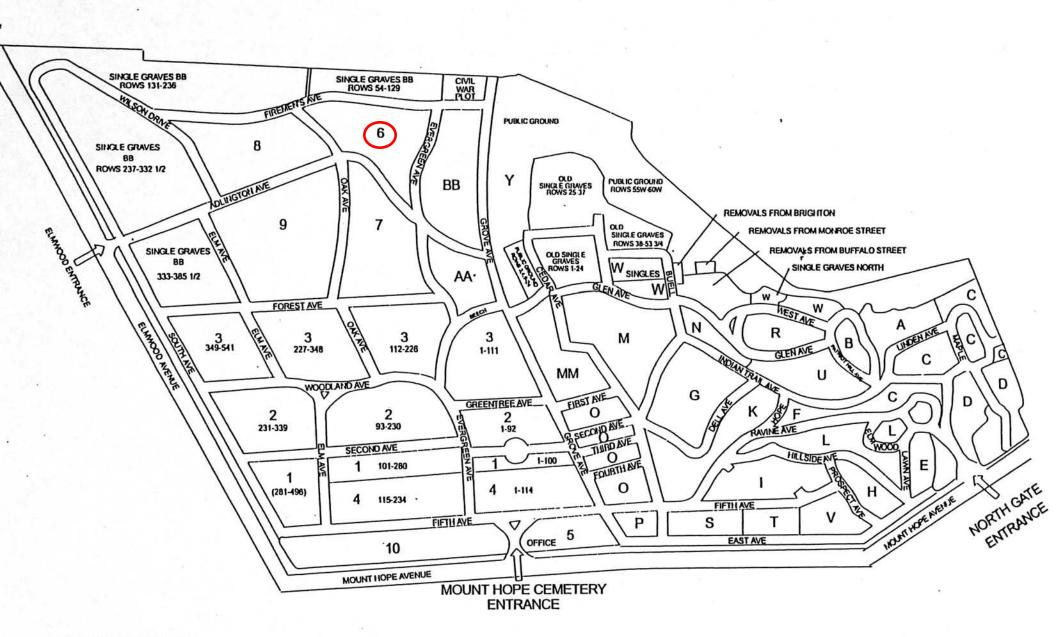
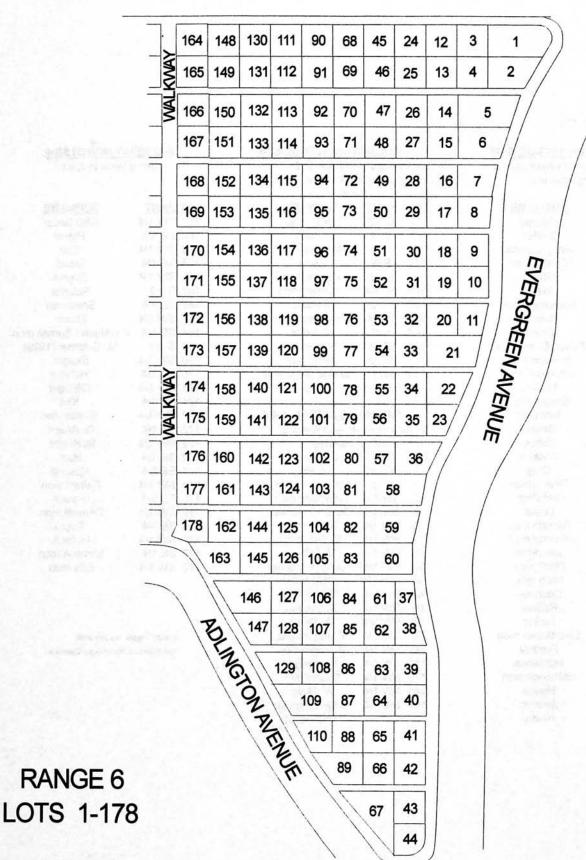


## MOUNT HOPE CEMETERY 1133 Mount Hope Avenue Rochester, New York 14620



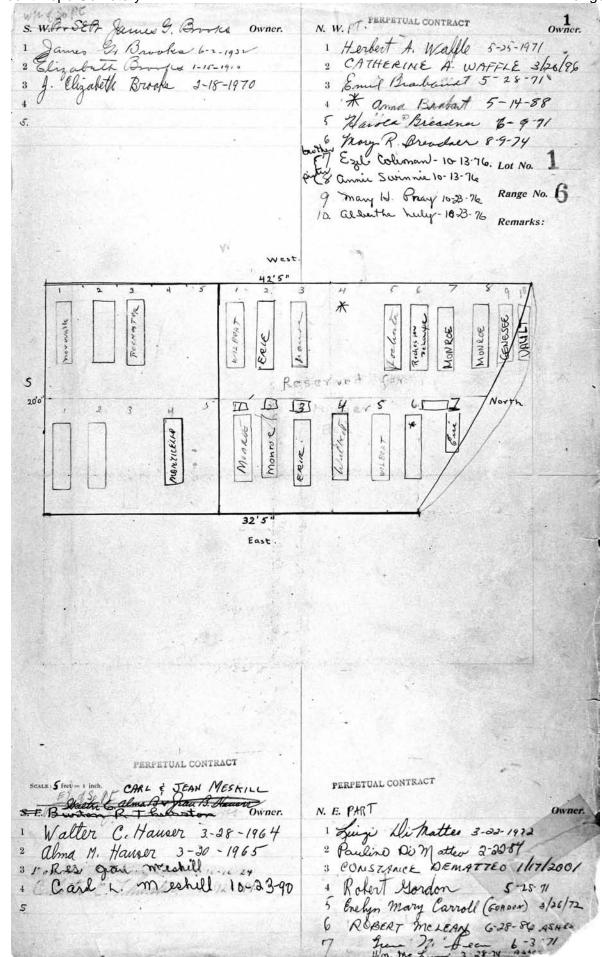
## FIREMEN'S AVENUE



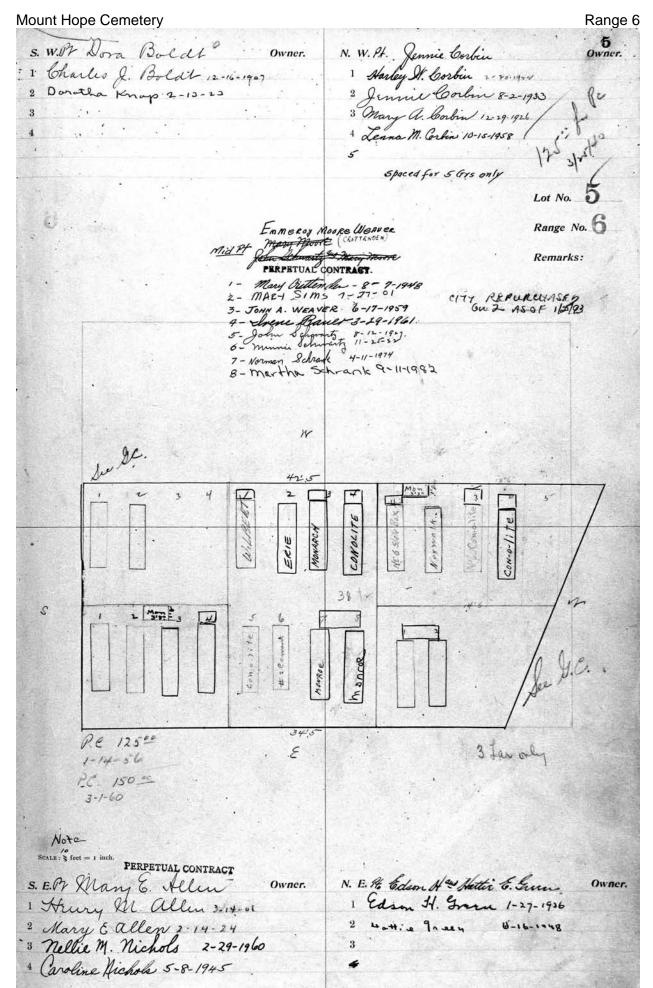
Frank Gillespie October 1999 The Friends of Mount Hope Cemetery

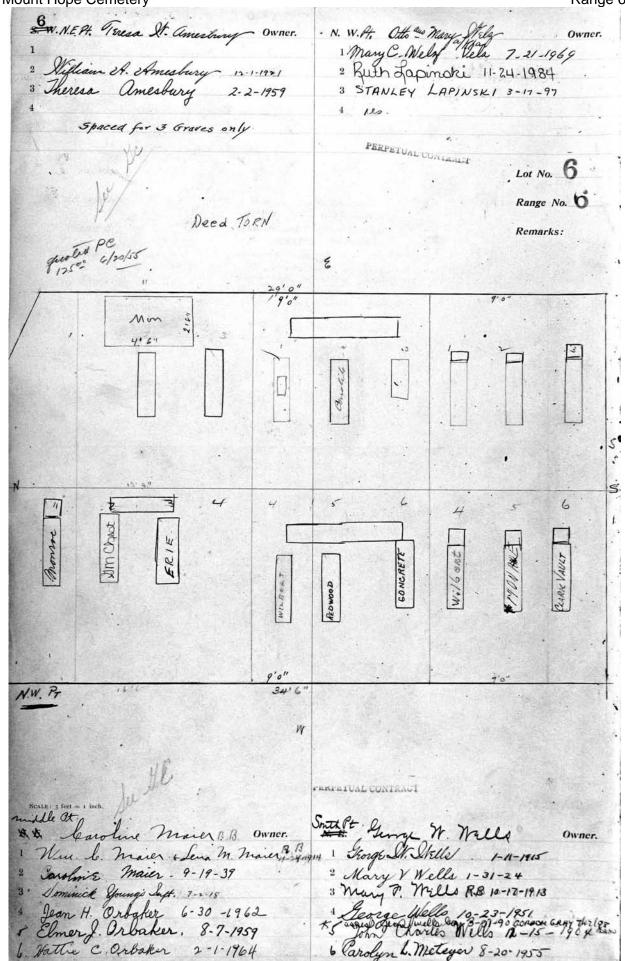
## **RANGE 6, Lots 1-178**

		REEN AVENUE SIDE			STON AVENUE SIDE		WALKY	VAY NORTH SIDE
		remen's Avenue and			Adlington and		Goin	g West to East
		ling East on			ing West on			
Everg	reen				ne walkway			
LOT	PART	SURNAME	LOT	PART	SURNAME	LOT	PART	SURNAME
1	NE pt	McLean	44	E 1/2	Heberling	164	SW 1/4	A&C Bauer
2	NW pt	Steffen	67	S pt	Smith	164	SE 1/4	Pulver
2	NE pt	Anagnotakos	89	N pt	Mickles mon	165	SW 1/4	Epp
5	NW pt	Corbin mon	110	E pt	Rich	165	SE 1/4	Staud
5	NE pt	Green	110	SW pt	Adams mon	166	SW 1/4	Rogers
6	NW pt	Welz	109	SE 1/4	Hanson mon	167	S 1/2	Roberts
6	NE pt	Amesbury mon	109	SW pt	Schlotz	167	SE 1/4	Shewman
7	NW pt	Sparks	129	SE pt	Bandermer mon	168	SW 1/4	Turner
7	NE pt	Crone	147	S pt	Goverts	168	SE 1/4	Peckham - Burnell mon
8	S pt	Sutton/Chase mon	146		Thomas mon	169	S 1/2	M. Gutzmer (1929)
8	NW pt	Stevens mon	163	SE pt	Jacob mon	170	SW 1/4	
9	NW pt	Schroeder mon	163		Attridge (4 stones)	170	SE 1/4	Hohnke
10	NW pt	McCort	178	SW 1/4	Ellis	171	SW 1/4	Ofslager
11	NW pt	Shegur mon				171	SE 1/4	Keil
21	NW pt	Kingston		FIREMA	N'S AVENUE SIDE	172	SW 1/4	Straus mon
21	NE pt	Bevan	Start	ing at Ev	ergreen Avenue	172	SE 1/4	G. Roach
22	E 1/2	Zahos			o walkway		SW 1/4	McKnight
23	All	Watkins	LOT	PART	SURNAME		SE 1/4	Hart
23	All	Gray	1	NW pt	M. Pray		SE 1/4	Kuschel
36	S pt	Zimmerman	1	SE pt	H&M Breadner		SW 1/4	Raikes mon
58	NW pt	Schmidt	3	NW 1/4	Goodland mon	175	SE 1/4	Graves
59	NW pt	Leiser	3	SW 1/4	Streb (3 stones)		SW 1/4	Demuth mon
59	NE pt	Wilferth mon	12	NW 1/4	Baker mon		SE 1/4	Sugru
60	N pt	Schultz mon	12	SW 1/4	E. Streebing	177	SW 1/4	Honeck
37	NW pt	Hendrick	24	NW 1/4	T&S Clegg	177	SE 1/4	Samson mon
37	NE pt	Odell mon	24	SW 1/4			SW 1/4	Ellis mon
38	NW pt	Allen mon	45	NW 1/4	W&M Miller			
38	NE pt	Courtney	45	SW 1/4	P. Vollmar			
39	NW pt	Rathke	68	NW 1/4	E. Stewart			
39	NE pt	Larker	68	SW 1/4	W. Byers			
40	N pt	Lord/Brown mon	90	NW 1/4	F. Jagobowitz		Frank Gilles	pie rev July 2006
41	NW pt	Fogarty	90	SW 1/4	A. Thompson			of Mount Hope Cemetery
41	NE pt	McMahon	111	SW 1/4	R. Weegar			
42	N pt	Kalmbock mon		NW 1/4	Sayers mon			
43	NW pt	House		NW 1/4	W. Oliver			
44	W 1/2	Jermyn	164	SW 1/4	A&F Schinsky			
44	E 1/2	Heatly			(Walkway)			
		THE STATE OF THE S			,			



Charles Writz 5-27-1966





© 2009 Mount Hope Cemetery. Published with permission.

22	
S. W. Owner.	N. W. Own
	1
	2
	3
	4 :
201	
	Lot No. 2 2
	Range No.
	, Range No.
	Remarks:
Despage 377	for this diagram
The state of the s	
P P P P P P P P P P P P P P P P P P P	
	: 1
SCALE: 3 feet = 1 inch.	
E. Owner.	N. E. Ou
	1
	2
	3

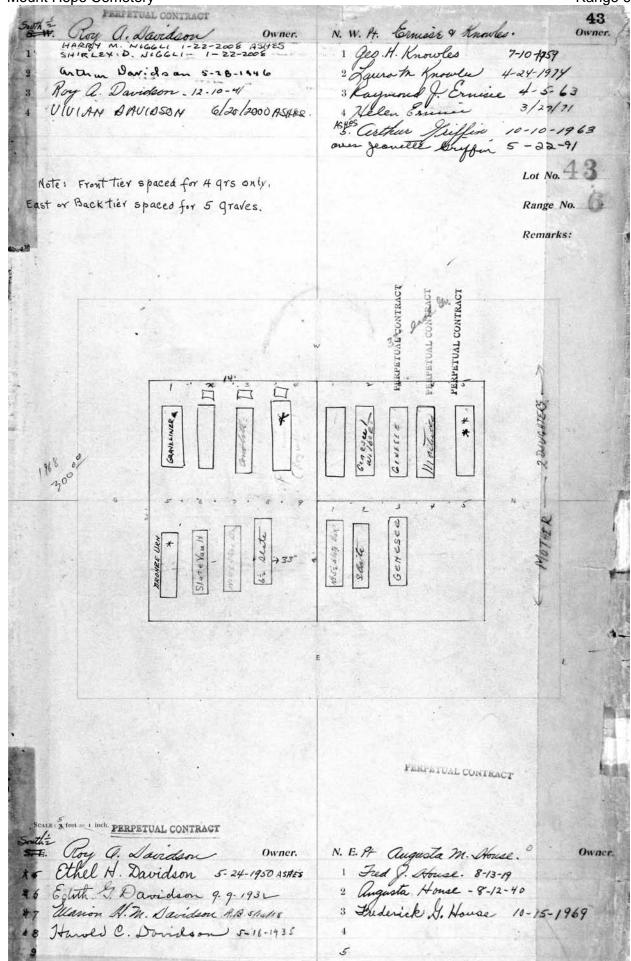
South Jame = 1 just 2 j	5 W 1, 2 P	FEWART D. PROBST  ERPETUAL CONTRACT  Owne	r. N. W./4 Caroline Meyer Wilmin Palus. Owner			
Source of Partial Contract  S. E. H. Ammel Probat Days  Source of Fragor 10-14 fly a first finish probat contract  S. E. H. Ammel Probat 8-20-19-57  2 Evere M. Fragor 10-14 fly a finish probat contract  3 Plant J. Probat 1-32-190 finish probat  2 Respond J. Probat 1-32-190 finish probat  3 Plant J. Probat 1-32-190 finish probat  3 Plant J. Probat 1-32-190 finish probat  3 Plant J. Probat 1-32-190 finish probat  4 Res. Dean Links Day-19185  3 Plant Links Day-19185			1 blara Lockhart 9-24-23			
Lot No. 81  Range No. 6  Remarks:  **  **  **  **  **  **  **  **  **	2					
Lot No. 8 1  Range No. 6  Remarks:  **  **  **  **  **  **  **  **  **	3-		3 John Meyer. 11-9-15			
Range No. 6  Remarks:  4 3 7 1  PERPETUAL CONTRACT  S. E. 1/4 Farmul Probet Owner.  1 Samuel R Packet 8-20-1957  2 Equal N. Probet 1-20-19-19-19-19-19-19-19-19-19-19-19-19-19-	4		4 Caroline Meyer 9-18-20			
Range No. 6  Remarks:  4 3 7 1  PERPETUAL CONTRACT  S. E. 1/4 Farmul Probet Owner.  1 Samuel R Packet 8-20-1957  2 Equal N. Probet 1-20-19-19-19-19-19-19-19-19-19-19-19-19-19-						
Range No. 6  Remarks:  4 3 7 1  PERPETUAL CONTRACT  S. E. 1/4 Farmul Probet Owner.  1 Samuel R Packet 8-20-1957  2 Equal N. Probet 1-20-19-19-19-19-19-19-19-19-19-19-19-19-19-			Lot No. 31			
Remarks:    Self Hamul Ports   Owner						
SCALE I JEMS - I INTEL.  SELY Annual Probest 8-20-17-57  2 ETYREM TRADEST 10-19-19-19 Contract  3 Plany J. Probest 1-72-190 Contract  3 Plany J. Probest 1-72-190 Contract  4 Res. Dave Linds Day - ATHES			Range No. V			
SCARE: 3 feet = 1 inch.  PERPETUAL CONTRACT  S. E. H. Annual Probat Owner.  1 Samuel R. Probat 8-20-1957  2 ETHEL M. Probat 1-33-1964  3 Physic J. Probat 1-33-1969  4 Res. Diane Linde Day - Ashes  4 Clear J. Samuel Reserved.  2 Specifical J. Probat 1-33-1960  3 Physic J. Probat 1-33-1960  4 Res. Diane Linde Day - Ashes  4 Clear J. Responsibility 79, 1960  4 Clear J. Responsibility 79, 19			1674 Remarks:			
SCARE: 3 feet = 1 inch.  PERPETUAL CONTRACT  S. E. H. Annual Probat Owner.  1 Samuel R. Probat 8-20-1957  2 ETHEL M. Probat 1-33-1964  3 Physic J. Probat 1-33-1969  4 Res. Diane Linde Day - Ashes  4 Clear J. Samuel Reserved.  2 Specifical J. Probat 1-33-1960  3 Physic J. Probat 1-33-1960  4 Res. Diane Linde Day - Ashes  4 Clear J. Responsibility 79, 1960  4 Clear J. Responsibility 79, 19						
Scale ; fort = 1 inch.  PERPETUAL CONTRACT  S. E. H. Annual Probat Owner.  1 Samuel R. Probat 8-20-1957  2 ETHEL M. Probat 1-33-190 June Date  3 Pland J. Probat 1-33-190 June Date  4 Ros. Diane Linde Day - Ashes						
SCARE: 3 feet = 1 inch.  PERPETUAL CONTRACT  S. E. H. Annual Probat Owner.  1 Samuel R. Probat 8-20-1957  2 ETHEL M. Probat 1-33-1964  3 Physic J. Probat 1-33-1969  4 Res. Diane Linde Day - Ashes  4 Clear J. Samuel Reserved.  2 Specifical J. Probat 1-33-1960  3 Physic J. Probat 1-33-1960  4 Res. Diane Linde Day - Ashes  4 Clear J. Responsibility 79, 1960  4 Clear J. Responsibility 79, 19						
Scale ; fort = 1 inch.  PERPETUAL CONTRACT  S. E. H. Annual Probat Owner.  1 Samuel R. Probat 8-20-1957  2 ETHEL M. Probat 1-33-190 June Date  3 Pland J. Probat 1-33-190 June Date  4 Ros. Diane Linde Day - Ashes						
SCARE 3 fort = 1 inch.  PERPETUAL CONTRACT  S. E. /+ Annual Probet  Owner.  SAMUEL R. PROBOT 10-14-1964  Third J. Probet 8-20-1957  Think J. Sesse J. Ministry and an inchild 12-3  Think J. Probet 8-25-1957  Think J. Probet 8-25-1959  Think J. Probet 8-25-1959  Think J. Probet 8-25-1959  Think J. Probet 12-3-22  Think J.						
SCARE 3 fort = 1 inch.  PERPETUAL CONTRACT  S. E. /+ Annual Probet  Owner.  SAMUEL R. PROBOT 10-14-1964  Third J. Probet 8-20-1957  Think J. Sesse J. Ministry and an inchild 12-3  Think J. Probet 8-25-1957  Think J. Probet 8-25-1959  Think J. Probet 8-25-1959  Think J. Probet 8-25-1959  Think J. Probet 12-3-22  Think J.						
SCALR: 3 fort = 1 inch.  PERPETUAL CONTRACT  S. E. /+ Annual Probet  Owner.  SAMUEL R. PROBOT 10-14-1964  Third J. Probet 8-20-1757  Third J. Probet 8-33-190  Ros. Diana J. Probet 8-33-190  Ros. Diana Linde Day - ASHES  A Click J. Remiss Gray Flewing Reserved.  A Ros. Diana Linde Day - ASHES  A Click J. Remiss Planing Remiss Remi			:   .   .   .   .			
SCALR: 3 fort = 1 inch.  PERPETUAL CONTRACT  S. E. /+ Annual Probet  Owner.  SAMUEL R. PROBOT 10-14-1964  Third J. Probet 8-20-1757  Third J. Probet 8-33-190  Ros. Diana J. Probet 8-33-190  Ros. Diana Linde Day - ASHES  A Click J. Remiss Gray Flewing Reserved.  A Ros. Diana Linde Day - ASHES  A Click J. Remiss Planing Remiss Remi			\$ £			
SCALR: 3 fort = 1 inch.  PERPETUAL CONTRACT  S. E. /+ Annual Probet  Owner.  SAMUEL R. PROBOT 10-14-1964  Third J. Probet 8-20-1757  Third J. Probet 8-33-190  Ros. Diana J. Probet 8-33-190  Ros. Diana Linde Day - ASHES  A Click J. Remiss Gray Flewing Reserved.  A Ros. Diana Linde Day - ASHES  A Click J. Remiss Planing Remiss Remi	14		4 . 3 2 1			
SCALE: 3 feet = 1 inch.  PERPETUAL CONTRACT  S. E. / + Annual Porbet Owner.  1 Samuel R. Probst 8-20-1957  2 ETWELM. Probst 10-14-1964  3 Pland J. Probst 8-82-1960  1 Ros. Diane Linde Day- ASHES  4 Elice V. Samphear 3-7-1952	9					
SCALE: 3 feet = 1 inch.  PERPETUAL CONTRACT  S. E. / Lannul Porbet Owner.  1 Samuel R. Probst 8-20-1957  2 ETWELM. PROBST 10-14-1964  3 Pland J. Probst 8-32 1960 Parts  3 Pland J. Probst 8-33 1960 Parts  4 Ros. Drawe Linde Day-ASHES  4 Click V. Langhlan 3-7-1952	20					
SCALE: 3 feet = 1 inch.  PERPETUAL CONTRACT  S. E. 1/4 SAMUEL Probet Owner.  1 SAMUEL R. PROBET 8-20-1957  2 ETHELM. PROBET 10-14-1964  3 Pland J. Probet 8-23 1940 South Seed 3 Filling Fairchild 12-3-23  4 Ros. Drave Linde Day-Ashes  4 alice V. Langhear 3-7-1952	do 2					
SCALE: 3 feet = 1 inch.  PERPETUAL CONTRACT  S. E. 1/4 Samuel Porbet Owner.  1 Samuel R. Probst 8-20-1957  2 ETWELM. PROBST 10-14-1964  3 Mary J. Probst 8-32 1960 Sobst  3 Mary J. Probst 8-33 1960 Sobst  4 Ros. Drave Linde Day-ASHES  4 White V. Langhear 3-7-1952						
SCALE: 3 feet = 1 inch.  PERPETUAL CONTRACT  S. E. / Lannul Porbet Owner.  1 Samuel R. Probst 8-20-1957  2 ETWELM. PROBST 10-14-1964  3 Pland J. Probst 8-32 1960 Parts  3 Pland J. Probst 8-33 1960 Parts  4 Ros. Drawe Linde Day-ASHES  4 Click V. Langhlan 3-7-1952						
SCALE: 3 feet = 1 inch.  PERPETUAL CONTRACT  S. E. / + Annual Porbet Owner.  1 Samuel R. Probst 8-20-1957  2 ETWELM. Probst 10-14-1964  3 Pland J. Probst 8-82-1960  1 Ros. Diane Linde Day- ASHES  4 Elice V. Samphear 3-7-1952						
SCALE: 3 feet = 1 inch.  PERPETUAL CONTRACT  S. E. / + Annual Porbet Owner.  1 Samuel R. Probst 8-20-1957  2 ETWELM. Probst 10-14-1964  3 Pland J. Probst 8-82-1960  1 Ros. Diane Linde Day- ASHES  4 Elice V. Samphear 3-7-1952			*   *   \$			
SCALE: 3 feet = 1 inch.  PERPETUAL CONTRACT  S. E. / + Annual Porbet Owner.  1 Samuel R. Probst 8-20-1957  2 ETWELM. Probst 10-14-1964  3 Pland J. Probst 8-82-1960  1 Ros. Diane Linde Day- ASHES  4 Elice V. Samphear 3-7-1952						
S. E. /4 Annual Probat Owner.  1 Samuel R. Probat 8-20-1957  2 ETHELM. Probat 8-20-1964  3 Plyd J. Probat 8-43-1960  4 Ros. Drave Linde Day-Ashes  1 Samuel R. Probat 8-43-1960  2 Alice & Fairchild 12-3-22  3 Flight J. Probat 8-43-1960  4 Ros. Drave Linde Day-Ashes  4 Alice V. Lanphear 3-7-1952		4				
S. E. /4 Annual Probat Owner.  1 Samuel R. Probat 8-20-1957  2 ETHELM. Probat 8-20-1964  3 Plyd J. Probat 8-43-1960  4 Ros. Drave Linde Day-Ashes  1 Samuel R. Probat 8-43-1960  2 Alice & Fairchild 12-3-22  3 Flight J. Probat 8-43-1960  4 Ros. Drave Linde Day-Ashes  4 Alice V. Lanphear 3-7-1952						
S. E. /4 Annual Probat Owner.  1 Samuel R. Probat 8-20-1957  2 ETHELM. Probat 8-20-1964  3 Plyd J. Probat 8-43-1960  4 Res. Drave Linde Day-Ashes  1 Perpetual Contract  Owner.  N. E./4 Horizon  Jakan Satural Contract  Ashes Jessie Francisco  Carlot  Ashes Chast Linde Day-Ashes  4 alice V. Langhear 3-7-1952.	-					
S. E. /4 Annual Portst Owner.  1 Samuel R. Probst 8-20-1957  2 ETHELM. Probst 10-14-1964  3 Plyd J. Probst 8-33-1900  1 Ros: Diane Linde Day- Ashes  1 Ros: Diane Linde Day- Ashes  1 Perpetual Contract  1 Annual Probat 12-3-22  2 Alice & Fairchild 12-3-22  3 Fellian Painchild 17-9-1910  4 Ros: Diane Linde Day- Ashes  4 Alice V. Lanphear 3-7-1952						
S. E. /4 Annual Probat Owner.  1 Samuel R. Probat 8-20-1957  2 ETHELM. Probat 8-20-1964  3 Plyd J. Probat 8-43-1960  4 Res. Drave Linde Day-Ashes  1 Perpetual Contract  Owner.  N. E./4 Horizon  Jakan Satural Contract  Ashes Jessie Francisco  Carlot  Ashes Chast Linde Day-Ashes  4 alice V. Langhear 3-7-1952.						
S. E. / Annual Porbat Owner.  N. E. & Fringer anchila Owner.  Samuel R. Probat 8-20-1957  Lines Tessie Fairchild 12-3-22  Probat 8-23-190  Ros: Diane Linde Day - Ashes  Owner.  N. E. & Fringer anchila owner.  N. E. & Fringer anchila owner.  Ashes Tessie Fairchild 12-3-22  Ashes Charles Charles of Ashes Charles						
S. E. / Annual Porbat Owner.  N. E. & Fringer anchila Owner.  Samuel R. Probat 8-20-1957  Lines Tessie Fairchild 12-3-22  Probat 8-23-190  Ros: Diane Linde Day - Ashes  Owner.  N. E. & Fringer anchila owner.  N. E. & Fringer anchila owner.  Ashes Tessie Fairchild 12-3-22  Ashes Charles Charles of Ashes Charles						
S. E. /4 Annual Probat Owner.  1 Samuel R. Probat 8-20-1957  2 ETHELM. Probat 8-20-1964  3 Plyd J. Probat 8-43-1960  4 Ros. Drave Linde Day-Ashes  1 Samuel R. Probat 8-43-1960  2 Alice & Fairchild 12-3-22  3 Flight J. Probat 8-43-1960  4 Ros. Drave Linde Day-Ashes  4 Alice V. Lanphear 3-7-1952	SCALE: 3 feet =	ı inch.				
1 SAMUEL R. PROBET 8-20-1957  2 ETHELM. PROBET 10-14-1964  3 Plyd J. Probet 8-23-1960 Sensor Barbet 3 Filliam Marchild 12-3-28  4 Res. Drave Linde Day-Ashes 4 alice V. Langhear 3-7-1952		PERPETUAL CONTRACT	N. E. AGRILLAND PERENTUAL CONTRACT			
3 Plyd J. Probat 8-43-1969 Cartat 3 Filian Painchild 7-9-1910 4 Res. Draw Linda DAY-ASHES 4 alice V. Langhear 3-7-1952			1 Rothleen F. Lewis 5-27-1971			
3 Plund J. Probat 8-x3.1910 . S. 3 Filliam Carchild 79.1910 4 Res. Drane Linda DAY-ASHES 4 alice V. Langhear 3-7-1952	2 ETHEL	M. PROBST 10-14-1964 -	2 alice & Fairchild 12-3-23			
4 Res! Drane Linde DAY - ASHES 4 alice V. Lamphear 3-7-1952	3 Hond	J. Probat 8- x3. 1910 James Co	obst 3 Fillian Fairchild 79 1910			
4 pps Dry ant Drie (Cousin)	4 Res! I	Have Linda DAY - ASHES	4 alice V. Lanphear 3-7-1952			
	4,006.	houpont Drine (cousin)				
Richmond, UA 23227.						

© 2009 Mount Hope Cemetery. Published with permission.

GR3+4 THYMESTERIAM 70

THE MALE OSBORNE 10/24/97

40 s. w.		1		
STATE OF THE PARTY		Owner.	N. W.	Owner
1			1	
2			3	
3 4			4	
			Seepage #371 In diagram	Lot No.40
			Veepage 371	. 6
			In wages	Range No.
		0	d-	Remarks:
		O AN		
		all roll		
		/		
~				
4				
				148
SCALK: 3 fee	t = r inch.			
S. E.		Owner.	N. E.	Owner
			1	1
			. 2	
3			3	
			4	



11-14-86-

9 + CLYDE A. HEALY 1-20-3001

10 Charlette Chan Heat 14 3 12 77

CHARLES F. PRAY 11-5-87

\* BEATRICE A PRAY STELLA QUEMMEL

1 Roosel H. Changeney

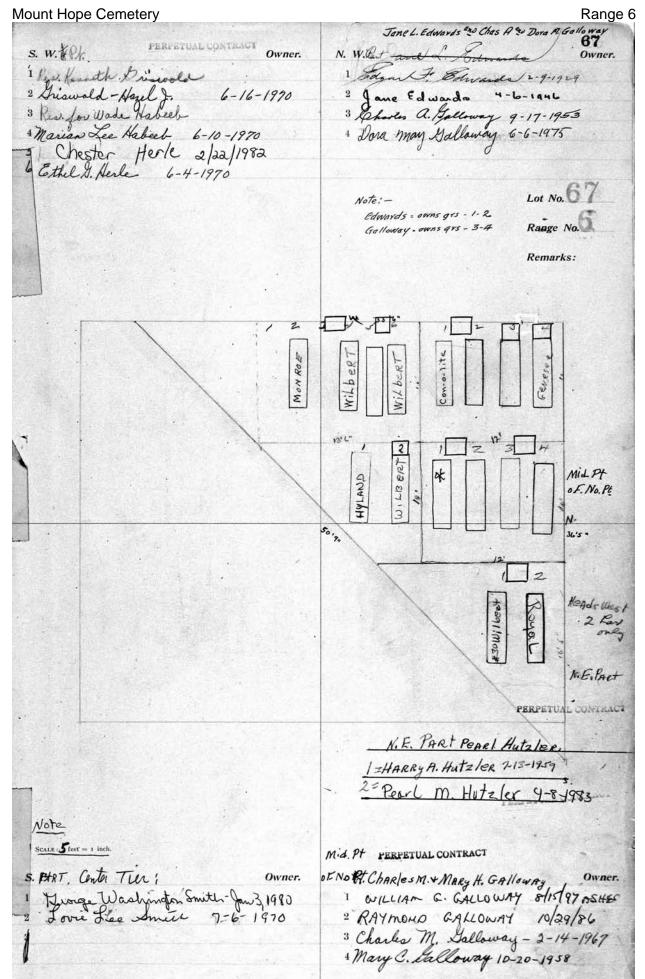
1 Louise Miller 2-11.13

<b>58</b> s. w.			
	Owner.	N. W.	Owner.
1		1	
2		2	
3		3	
4		4	
			Lot No.58
			Lot No. U U
			Range No.
			Remarks:
	A Control of the Cont	Ø. 4	Remarks: his lot are people no 374
		40011	us so ser jugo m of
	eranar - a		
SCALE: 3 feet = 1 inch.			
i. E.	Owner.	N. E.	Owner.
		1	
		2	
		3	
		4	

	e Cemetery		59
s. w.	Owner.	N. W.	Owner
		1	
2		2	
3		3	· ·
4		4	
			Lot No. 59
			Lot No.
			Range No.
			Remarks:
		For this lot arry	pag6 375
SCALE: 3 feet	= f inch.		
S. E.	Owner.	N. E.	Owne
1		1	
2		2	
3		3	
		4	
		The state of the s	

80 . w/4	Owner.	N. W.	Owner.
. w <i>o</i> #	owner.	1	
		2	
		3.	
		4	
	india (1914)		
			00
			Lot No. GO
			Range No.
			Remarks:
<b>《公共</b> 斯》(李宗在十二)		For this lot are	preg 373
		PAGE 8N 373	
		V Au	
		313	
		. 3.	
			200
The state of the s			
5'-1"			
SCALE: 3 feet = 1 inch.			
; E.	Owner.	N. E.	Owner
		1	
		2	
	100	3	
		4	

Mount Hope Cemetery Range 6 S. W./ + Eowin 5 Hongland Owner. 1 Edwin S. Hoagland 3-4-25 - 2 Sara Hoagland 8-31-1911 3 Tredericka M. Schroth 1-28-1933 4 Llola Braty 11. 16-18 Lot No. 65 Range No. Remarks: PERPETUAL CONTRACT SCALE: 3 feet = 1 inch. FERPETUAL CONTRACT 41.1, 244 1 Miliam Purson 10-6-4 Jane Center 18
2 Jane E. Pierson 7-10-1939
3 Joseph K. Prayon 53030 2 Bertha Friedman 1-30-1957 3 Parcival Mitchell 11/14/1981 4 Lana Zapf 1-12-1937 + Blanche E. Van Handon 6-14-79



© 2009 Mount Hope Cemetery. Published with permission.

SCALK: 3 feet = 1 inch PERPETUAL CONTRACT

S. E. + SW/+ David . Louise M. Thompson Owner.

1 Louise M. Thompson 9-10-19

2 Mary Mary 10-16-07

3 Elihu Mary 10-16-07

4 Arthur H. Thompsons Saft & Bio-2-07

N. E./4 Chan D. A. 2 2006 Owner.

1 Charles Onwell Holcomb - 1-18-1943

2 Mary a Stoleonb \*18 4.16.
3 Celia J. Holcomb. 10-27-1948

© 2009 Mount Hope Cemetery. Published with permission.

1 Harriett Dawley 8-27-12

Note - Spaces for I graves only.

an We Lain 6-3-1976

2 anina M. Mc Lain 8-23-12 3 Setrude Bresner 3- 3- 1930 ARRAMS LOWERED 1. Hazel M. Mc Lain. 11-24-1956 Mount Hope Cemetery Range 6 104 Wagner + Wood & W./L Frank Hamat Rose N. W. 12 Frank Jame Post Owner. Owner. 1 Charles J. Magner 4-8-1936 2 Minnie Wagner - 11-9-44 3 Ida St. Wettman 11-01-74 3 Luge & Wood 11-29-1968 4 Lulla S. Wood 7-28-1969 1 Fred C. Dettman 6-5-1970 Range No. Remarks: MONROE F × Paul . 6. Kottlehohn 8-19-18 1 Louise Kettlehohn 4-26-1955

Mount Hope Cemetery Range 6 109 S. W. N. W. Owner. Owner. Seepage # 369 for diagram of this lot. Lot No.109 Range No. Remarks: N. E. Owner. S. E. Owner.

5 W. 4 Charles F. Hudeshitt Owner.  1 George J. Tiefel - 8-10-38  2 Anna Underhill 5-20-1913  3 Charles & Trefel 1818-2-3-1925  4 Ella Tiefel 17-23-1947	N. W. /4 John Yunch 119 Owner.  1 John Yauch. 4-8-18 2 Anna M. Yauch 2-1-1923 3 Katherine R. Yauch 5-28-195-3
	Lot No. 1 19  Range No. 6  Remarks:
The mode to	Coeffect Coeffect Burning
Scalle 3 leet = 1 inch.  S. E. & John J. Morrow Owner.  1 Cather Morrow 6-19-1918  2 Addaige morrow 2-8-13  3 John J. Morrow 2-14-1951  4 John Morrows Lift 1-25-13  Julia morrow 9-1-39	N. E. ag otha and Erhandt Schlenker Owner.  1 Erhandt Schlenker 3-30-1931  2 ag athu Schlenker +- x-19x9  3 wm. Schlenker 6-30-21

unt Hope Cemetery	Ran
120 S. W. /4 Augusta Hitzel @ Owner. 1 Hrung Nitzel 2-4-1913 2 Justine Witzel - 12-20-44 3 Harry Witzel 9-17-1827 4	N. W. 1/4 gao. W. Pourman Owner  1 Name N. Bathett 1-30-74  2 Jatherine Pathett 10-3-25
	Lot No.1.20  Range No. 3.  Remarks:
C	2 C/42/5
	Manument &
	J. Steer Value 17
SCALK: 3 Feet = 1 inch.  S. E./Y Eliz. Burg Owner.  Robert Burg 1-30-12  E lizabeth Burg 8-12-20	N. E. 4 Geo W Porman Owner  1 Anna Porman L-3-1931, 2 Des W Porman Bringary 3 Francos Kirkpatrick & K. 1.19-12
Note-Spaced for a grammanly.	Note - Aprecis for I grave only

& 2 Clarene & Smith 11-27-1968

Note . Spand for a ges. only © 2009 Mount Hope Cemetery. Published with permission.

2 Ottifie L. Spindler 2-27-1956 3 Howard Spindler and Rost a. Spindler R& 10-18-12

nt Hope Cemetery	Range
W. Owner.	N. W. 129 Owner
	1
	2
	3
	4
	Sur Page 370 for diagram Lot No. 129
	age of of a diagram Lot Nor
3. PA Cross	Range No. 6
	Remarks:
	W .
CALE: 3 feet = 1 inch.	
	N. F.
CALE: 3 feet = 1 inch.  Counter: Owner.	N. E. Owne
	1

2 Agnette Monthouse RAVII-1900 2 Henry toy Lusink 9-6
3 Richard C. Monkhouse 7-6-1959 3 Edith But 11/3/95

Mount Hope Cemetery	Range		
S. W. 4 Mm/H Byers Hrus Owner.  1 Miliam H. Byers RB 927/13  2 Harriet J. Byres 1-8-17	N. W. 4 Malthy J. Crumball O Owner.  1 Frank M. Cramball . V= 00-1919  2 Meethy G. Cramball - 1-19-1943  3 Frok M. Cramball 6-16-1913  4 Frank Cramball - 1-12-1944		
	Lot No. 145  Range No. 6  Remarks:		
	-(-		
	J. J. J.		
	Thouse the state of the state o		
	# 4 character		
S. E./4 Caroline & Benedict Owner.  1 Stephen Benedict 6-11-12  2 Caroline C. Benedict - 12-3-1942  3 George Benedict 3-11-1946  4 Ann Catherine Benedict 4-13-21	N. E. 4 alex. Ledlie Owner.  1 Francis C. Teffel. 2-12-1943  2 anna Ledlie V-24-1913  3 Elnes a. Ledlie 711-16  4 Link Crowley 11/25/1981		

Scale: I feet = 1 inch.

PERPETUAL CONTRACT

S. E. W. Sleage thomas Owner.

1 Deorgy Thomas 3/10/25

2 Katina Thomas 9-15-1967

3 COSTAS THOMAS 4-3-98 ASHES

When felt

SW. MART

No. 15.

1 Lladys R. M. Lary 1/22/81 Japodi

2 Reno Washington 6/18/81 Longue

3 Marsie Jaylor 6/12/81 Laturner

4 Elijah Robbins 6/18/81

West

156 5. W. 14 John Sohama Deheick Owner. 1 July H. Deheick 1-4-1936 2 Johanna Deheik 11-12-1948 3 William Scheik 11-12-1948 Emma Scheik 11-6-1968	N. W. /4 E. Ellin Corlett Owner.  1 Edward E. Carlett Sa. 9-2-1950  2 Catherine Corlett 12-29-1947  3 Kathryn Corlett 353-16  4 Lonise T. Corlett 8-21-1913
	Lot No. $156$ Range No. $6$
MONROE F	
KOS MAGEK	Thouse the state of the state o
S. E. 4 John & Johanna Scheick Owner.	PERPETUAL CONTRACT  NE./- Anna M. Daney Owner1 Chas. H. Daney 7-12-18
2 John Carl Scheik 11-18-1948 3 Chap a. Nubity 4 Khas a. Kuhitz Suft. 10-9-16 Ches Kalitz Suft "/soly C. Anna B Kulitz 5-17-22	2 anna M. Dancy 10-3- 125 63 Mildle Town of 19 9 - 26 - 1917 HSHA

5. E. Berie M. Wilkind Owner.

5. E. Berie M. Wilkind Owner.

8 Berie B. Wilkind 10-9-1913

8 Berie altorberg 10-16-1963

2 and Martin altorberg 1-3-1947

Tany M. Palmer 6-1-4929

May L. Deexel 4114/1992

S. W. 4 Down Klein 11-2-1925  2 Natherne Klein 5-16-1913  3 Notat & Ofellensehmidt 11-21-31  4 William Klein 12-9-38	N. W. + Elizabeth Corson Owner.  1 Ehzabeth Corson -1930 2 anna M. Corson -16-19 3 Rue Corson & 7.5/1923 4 Spy Albert Corson 5-1818		
	Lot No. 6.  Range No. 6.		
WILBERT  PESERVET  PRESERVET  SON FILE  SON FI			
Scale: 3 feet = 1 inch.  WE'14 Harry B. Itopwood Owner.  Robert D. Hapwood Enor Only WADE STOTSON HURSE  TANDAU STATESON HURSE  Jack S. Eaglor 11-2-1949  Jack S. Eaglor 10-22-1929.	JEI/4  FN. E. Stury B. Hopwood Owner  1 Plots J. Hopwood 6-45-45  2 Sprah R. Hapwood 6-45-44  3 Jigray B. Hopwood 1-10-1934  4 Reida E. Hopwood RR 27-303		

ount Hope Cemetery			Range
s. w.	Owner.	N. W.	163 Owner
1		1	
	. 1 -	2	
3		3	
		4	
			4.00
			Lot No. 10 e
		Ser Page 376	Lot No. 163
		for diagram of this	et.
	AND AND AND		Remarks:
7.			
	Alexander de la companya de la compa		
SCALE: 3 feet = 1 inch.			
ø£.	Омпет.	N. E.	Owner
		1	
		2	
		3	
		4	14

Mount Hope Cemetery Range 6 1 June P. Ang 3-2-1914 2 France Corg 6-27-1932 3 Hany J. Dorg 5-24-22 Owner. 1 Frederick Ofslager 12.2-16 2 Rad Ofelager 7-31-1928 3 anna J. Ofslager 4. 23-62 4 XXX Edita 8. afslager 10-11-1972 Ella R. Ofelager to go on top Su. H.C. Range No. Remarks: W 5 SCALE: 3 feet = 1 inch. S. E. I Eduard Kril. Owner. Edward of Keil 12-6-1930 1 Ferdinand albucht 42 8 19 Katherine Keil 3 . Julio Keil 3-4-1972 1 Charles 6 Keel 8-23-48

Head and Herry F. Van Auhen 8-1-20

N. E. Walting & Wefred J Barnet Owner.

1 Watter & Barnett 9-8-1931

2 Mary Barnett 8-4-1958

3 Alfred J. Barnett 29-1941

4 Hattie Barnett 8-7-25

© 2009 Mount Hope Cemetery. Published with permission.

Owner.

SCALK: 3 feet = 1 inch.

S. E.

Frank Gillespie rev June 2002 The Friends of Mount Hope Cemetery

	FIREMEN'S AVENUE																	
				<del></del>	334	323	310	297	284	271	258	245	232	219	206	193	179	
	12	356	350	343	335	324	311	298	285	272	259	246	233	220	207	194	180	
362 11	362	357	351	344	336	325	312	299	286	273	260	247	234	221	208	195	181	Ì
366	363	358	352	345	337	326	313	300	287	274	261	248	235	222	209	196	182	
368	364	359	353	346	338	327	314	301	288	275	262	249	236	223	210	197	183	
300	365	360	354	347	339	328	315	302	289	276	263	250	237	224	211	198	184	<
	/	361	355	348	340	329	316	303	290	277	264	251	238	225	212	199	185	VAL.
	OA	HAVE NO		349	341	330	317	304	291	278	265	252	239	226	213	200	185 186	XX
		THE	Nu	1	342	331	318	305	292	279	266	253	240	227	214	201	187	
			1			332	319	306	293	280	267	254	241	228	215	202	188	
					/	33	320	307	294	281	268	255	242	229	216	203	189	
				/	\	1	321	308	295	282	269	256	243	230	217	204	190	
					/		322	309	296	283	270	257	244	231	218	205	191	
					1	\				ADI	ING	TON	1	AVE	NI II		192	
ANGE 6						)			7						10[	7	1	/

@ 0000 Ma....( I

## **RANGE 6, Lots 179-368**

OAK AVENUE SIDE				N'S AVENUE SIDE	WALKWAY SOUTH SIDE			
Beginning at Firemen's Avenue and Oak heading northeast on Oak			The first of the purple the second	at Firemen's Avenue	Going	West to East		
noruie	asi on Oak		going	south on	Firemen's Avenue			
LOT	PART	SURNAME	LOT	PART	SURNAME	LOT	PART	SURNAME
368	SW 1/4	Lunger	179	NW 1/4	Tosch monument	179	NE 1/4	Zinoni mon.
368	NE 1/4	Gaines	179	SW 1/4	Bornkessel monument	180	NW 1/4	Gentle mon.
365	SE 1/4	Nichols	193	N 1/2	Hartleben monument	181	NW 1/4	G. Tomaschke
361	All	Christian	193	SW 1/4	Meyer monument	181	NE 1/4	F. Dreimiller
349	S pt	Walker	206	NW 1/4	Palmateer	182	NE 1/4	H. Schankin mon.
349	Mid pt	McCurdy	219	N 1/2	Schnepf	183	N 1/2	W. Miller mon.
342	SE pt	Anderson	219	SW 1/4	Damaschke monument	184	N 1/2	J. Vanden Bout
332	S pt	Harrington	232	NW 1/4	Doerflinger monument	187	NW 1/4	Van Cott mon.
333	SW pt	Weeks	245	NW 1/4	Banker	187	NE 1/4	C. Losey
321	E 1/2	Kelly	245	SW 1/4	Dailey monument	188	NW 1/4	Zahn mon.
322	All	Clark monument	258	NW 1/4	Steger monument	188	NE 1/4	J. Powers
1			258	SW 1/4	Longbine monument	189	NW 1/4	R. Schropp
			271	NW 1/4	Randolph monument	189	NE 1/4	G. Glaess
ADLINGTON AVENUE SIDE		284	NW 1/4	Marshall	190	NW 1/4	S. Semlinger	
Beginn	Beginning at Oak and Adlington heading		284	SW 1/4	Gucker	191	NW 1/4	M&W Popp
north o	n Adlingtor	n to the walkway	297	NW 1/4	Toates/Sandy	191	NE 1/4	E. Hasler
		and the same of the same of	297	SW 1/4	Louzon monument	192	. NW pt	Sullivan mon.
LOT	<b>PART</b>	SURNAME	310	NW 1/4	Brown (4 stones)	192	Mid pt of N pt	Barker
296	SE pt	Schaefer monument	310	SW 1/4	Rachow monument	192	E pt of N pt	Bartholomay mon.
296	NE pt	Loysen monument	323	N pt	Unterborn			
283	SE 1/4	Douglas	334	grave 7	Collins			
270	grave 1	Glover	334	grave 1	Griffiths			
270	grave 8	Gilbert	343	SW pt	Russ			
257	grave 2	Gray	356	grave 13	Holsey			
257	grave 7	Murphy	356	grave 9	Maxwell			
231	S pt	Fillmore						
231	Mid pt	Johanns monument						
218	NW pt	Schritz monument			Kelsey Carlson rev July 20 2006			
205	NE 1/4	Evans monument			The Friends of Mount Hope Cemetery			
192	E pt	Mackwood						
192	N pt	Hirschmann						
_	<b>*</b>	(walkway)						

SCALE: 3 Feet = 1 inch.

E. 14 Light Silger Owner.

Winglant Dilger 7-20-23

Fossphine Silger 11-20-16

George Dilger 4-19-1949

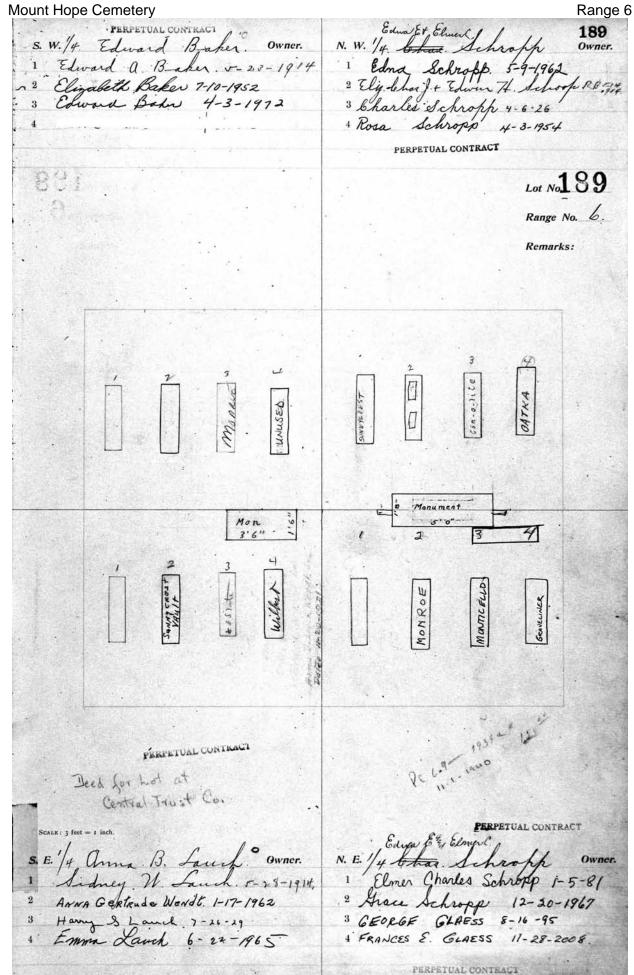
N. E.4 & N.W. Mary E. Van as Owner.

1 James dan des Apriles

2 Mary E Van as - 4-1932

3 William Van as - 12-4-1939

4 Anna B Van Ces 8-10-1937



Sottis Combry 13 11-13-14

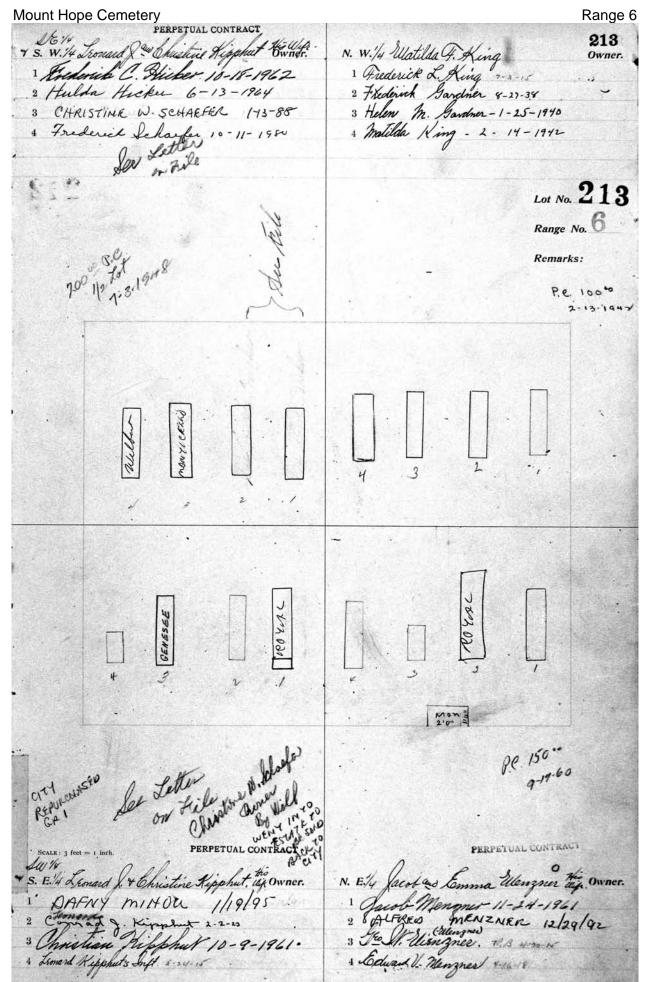
192 s. w.					
		Owner.	N. W.		Owner.
			1		
			2 -		
			3		
			4		
				5	100
1 A 18 A					Lot No.192
			379 for this c	, .	Range No.6
		Der Tagé	379 for this a	tiagram	Kange 110.
					Remarks:
					1 9 1 1 1 1 1 1
/ / /					
		TELL YEAR TO ST			
			,		
SCALE: 3 feet = 1 inch					
i. E.		Owner.	N. E.		Owner
			. 1		
			2		
	13		3		
			F 4		

Mount Hope Cemetery	Range (				
S. W. am & Tilling & Jessin N. Van & Owner.  1 fames R. Tilling R.B. 4. 28 11 Jeannette R. Gills	N. W. Walter T Gates Owner.  2 Janette Gates 3/4/2				
2 ann E. Tilling 7-11-21					
4 Jessie K. Von Vetten 8-15-22	4 Rudolph Augustus Stark 5-24-15				
Su de	Lot No. 199  Range No. 6  Remarks:				
Canaparate to	4 12 1 1 1 1 1 1 1 1 1 1 1 1 1 1 1 1 1 1				
Scale: 3 feet = 1 inch.  S. E. Paras Chamah Strive (40 North, Owner.  1 William Strieve 6-3-1926  2 Margaret Strive 124.6  3 1 Arithur O. Serteliffe 10-26-83  4 Emina M. Eckert-1-9-1969	N. E. Is albert and Bestha Jollway. Owner.  1 Albert Follows 9-7-9-7  2 Bertha Zollway 1-8-1948  3 Alice Jollway 2-3-16  4 Henry St Janey 1-3-16				

Scale: 3 feet = 1 inch.

Scale: 4 feet = 1 inc

Mount Hope Cemetery	Range 6
S. W./4+SE/4 Matilda Schulz. Owner.	N. W.14 Ellabel & Lake. 209 Owner.
1 Carl & dehula 11-21-1961	N. W.14 Mabel & Lake. 2009 1 Harry G. Lake 9-11-15
2 Emma M. Schultz 11-224980 3 Helen E. Jaylor 11-93-1984	2
3 Helen E. Jaylor 11-93-1984	3
4 Edward H. Taylor 7-3-1969	4
than the	Lot No. 209
	Range No. 6
	Remarks:
A CONDUITE & CONDUITE  S. MONROE  S. MONROE	
SCALE: 3 feet = 1 inch. FERFETUAL CONTRACT  S. E./44 SW/4 Matilda Schulz. Owner.  1 Dhrodore Schulz. 10-7-1-  2 Katilda a Schulz 1-20-26  3 Ernest F. Schulz 4-7-23  4 Martha a. Schulz 2-10-1950	N. E. Strakest Mather Owner.  1 Herbert Mather - 9-18-42 2 Emma B. Mathre street 3 Lillian moren 3-13-23



Mount Hope Cemetery	Range	
740 740 0 marc 100 10	231	
Middle Pt John Me Johanns Johanna Owner.  1 John M. Johanns _1-30-1940	N. W. Donald W.+ Genevieve H. Evert . Owner	
1 John M. Johanns _1-30-1940	1	
2 houine Johanno b-18- 1946		
8 Spaced for 2 Grs. only.		
•	4	
South Pt. = Cora L. Fillmore	Lot No. 231	
2- Allison Lestie 12/2/1981	Range No. 6	
ALL - Cosa L. Fillmore 3-15-1952	Range No.	
2- Allison Lestie 12/2/1981  2- Allison Lestie 12/2/1981  Julian Space of or 2 Gres only  No. Space of or 2 Gres only  No. Space of or 2 Gres only	Remarks:	
us plan		
Martin Martin Control of the Control		
P.E. S. P. Leads West.	- 24 <sup>-</sup>	
Per 1 2 1 2	1. 2" 3 4	
#100°		
THORWALS		
T-G. X		
1 1 1 1 1 1 1 1 1 1 1 1 1 1 1 1 1 1 1	· ·	
	o	
· · · · · · · · · · · · · · · · · · ·		
SCALE: 3 feet = 1 inch.		
S. E. Owner.	N. E. Owne	
1	1.	
2	2	
3	3	
4	4	

lount Hop	pe Cemetery	Range 6
5. w/4  1 June 2 June 3	PERPETUAL CONTRACT Pacob N. Martruis Owner.  of W. Martruis 3-21-1936  ie G. Martenis R.B. 8/25/17	N. W. 1/4 Elizabeth Schulmerick Owner.  1 Peter Schulmerich. 8-4-17  2 Elizabeth Schulmerich. 3-9-1939  3 Jessie & blausen 10-18-24  14 Jacob Schulmerich 6-23-1956
2.85	P. 100 1 x 107	Lot No. 235  Range No. 6  Remarks:
	steel Vault	
		3 2 ,
1 John 2 Mar 3 Luri	Shu alvin Sibble. Owner.  2 a. Dibble 5-24-1755  y Libble 82 10/1/12  tla Libble PS 10/1/12  deline of Dibble 9.21.21	N. E. K. Suncan Mc Rax Owner.  1 Duncon Mc Rac 12-30-1967  2 Mande Mc Rac 5-21-1959  3 Russell L. Mc Rax 6:30

Mount Hope Cemetery Range 6 262 5. W. 4 Statter Gimbrich. Own
1 Stone Simbrich 2-15-18
2 Harriet Hatter Jimbrick . 7-15-40
3 Harris W. Zimbrick 4-13-314 Thereau Zembrick 11-18-80 Owner. 2 Mary a. Coon . R.B. 5/3/18 Lot No. 26 Range No. 6 Remarks: Monument WILBERT SCALE: 3 feet = 1 inch. S. E. 14 Albert & Augusta Pagel Owner.

1 Albert & Payel 7-24-1928

2 Augusta Pagel- 9-29-1939

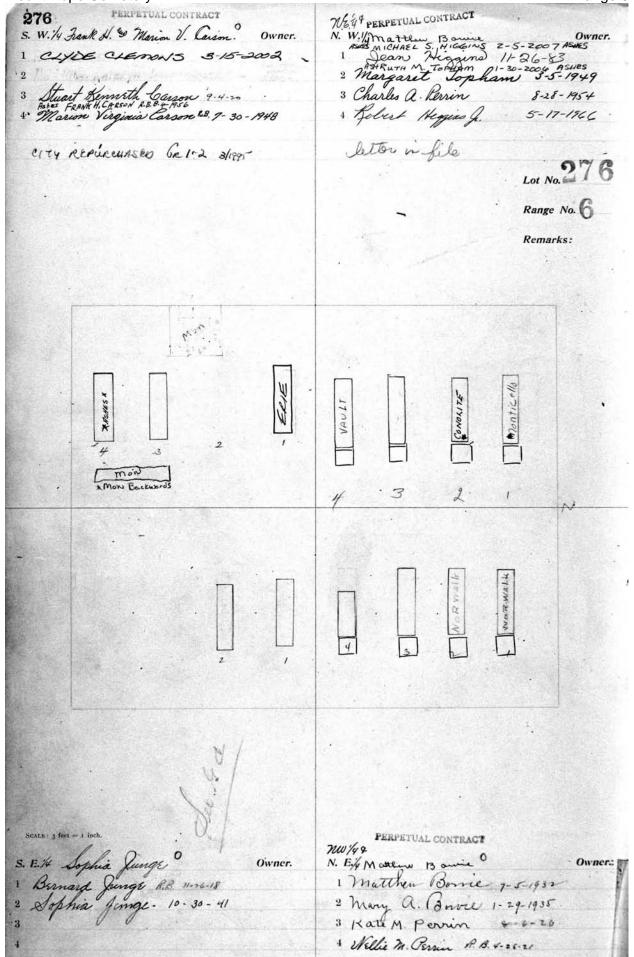
3 Viola & Froth 9 7 24

4 Bernice Foy R. B. 6-12-1951 N. E.1/4 Martin Contant: Owner. 2 Louisa N. Contant 8-3-1950 1 Jane Hisher 4/4/18

© 2009 Mount Hope Cemetery. Published with permission.

11-10-1958

Mount Hope Cemetery  PERPETUAL CONTRACT	Range 6	
S. W./4 Ulemie Oakes. Owner.	N. W. 4 Edward A. Mc Mally Owner.	
1 Stilliam Oakes. 7-6-18	1	
2 Mimil F: Oakes . 7-29-41	2 Julia Mclally 2-31-18	
3	3 Jennie C. Kron 16-29-70	
4 False mound see all. 13 9-16-18	2. Julia M. Mally 2-31-18 3 Jennie C. Kron 16-29-70 4 R. Chandler Kron 5-17-08	
Market Commencer	<b>10</b> 170	
	. Lot N2 73	
	Range No. 6	
	Remarks:	
The state of the s		
	. 3.	
	i n n n	
Poste Mico.		
	MANARCH	
	ر ا	
4 deck		
WILBERT		
Porte.		
1,6,7,4, 1		
	see Oaderon File whall	
	open Minds	
	RACTZ GRS. 1+2 Walls " 3+4	
	Walls " 3+4	
PRDDD		
SCALE: 3 feet = 1 inch. PERPETUAL CONTRACT	PERPETUAL CONTRACT	
S. E. 4 Comily L. Hampton Owner.	N. E./4 anna M. Rartz Mima W. Hall Owner.	
1 alick Hampton 10-14-18	1	
2 Emily L. + Krupton 3-3-23	2 Mildred Walf 10-10-1250	
3 Fred Hampton 12-16-1958	3 Anna M. Raety 6-11-1965	
+ alick Hampton 7-25-1953	4 France Josephine Farty 10-918	



© 2009 Mount Hope Cemetery. Published with permission.

William J. Mc Nally 8-15-1953

1 William B Kalifske 6-2-1931

2 Gertrude Ella Mc Nally 7-11-1950

2 Berbara C. a. Blutan 8-3-193

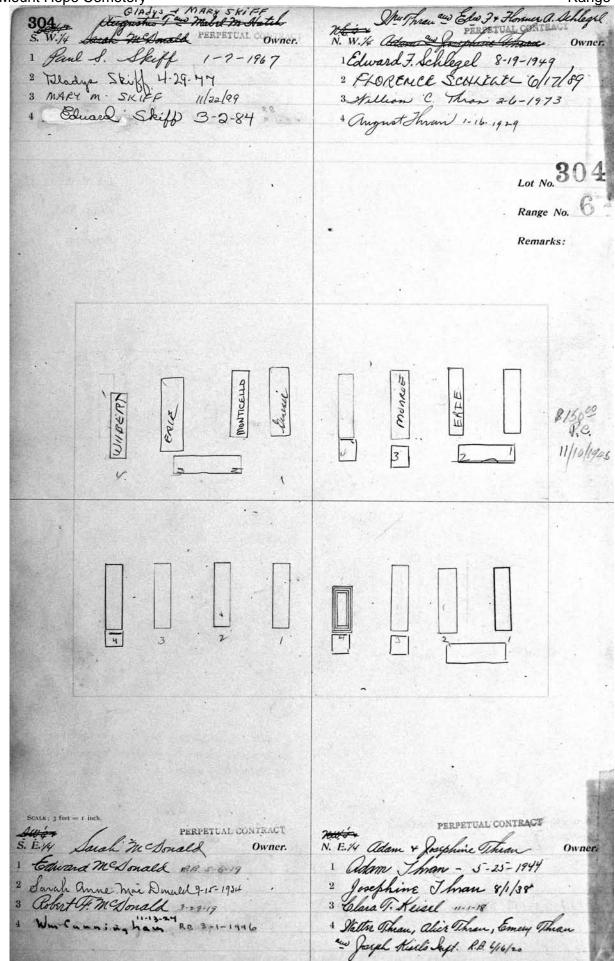
3 Carl G Blutan 5-3-25

4 Elsie T. Mc Mally Laymond & Wally State 4 Barbara Blutan 95-1934

Mount Hope Cemetery	Range 6
S. W. 14 Hagge M. Japp. Owner.	N. W. 14 Skrmine Hahn Owner.
. 1 Horace E. Lapp - 3-4-1944	1 John E. Hahn 1-8-18
2 Ernely Lappo 2.21.2,	2 Josephine Alahn 3-18
3 Stella & app Schulg 12-28-06 18 135-15-1930	2 Josephine Aahn 3 PERPETUAL CONTRACT
4 Jana Parshall 10-10-1961	4
A second of the	
PERPETUAL CONTRACT	Lot No 295 Range No. 6
	Remarks:
11-19-62	
Sheath, the	
	4
	3
	e e
	MoN
	2
	00114
3 2 ,	4 3 2 1
125.00 125.00 11-19-62	
12019-62	
SCALE: 3 feet = 1 inch. PERPETUAL CONTRACT	0/
S. E. /4 Maggie M. Lapp. Owner.	N. E. 4 anna Spooner . Owner.
1 Oscar B. Lapp. 3:5-18	1 Olfad A. Spooner 6-2-13
2 Margaret Miller Lapp 12-1-1958	2. Anna W. Spooner 11-3-1955
3 Emily Lapp 12-5-er	3 Clair Spooner to war
4 - 1 - 1 - 1 - 1 - 1 - 1 - 1 - 1 - 1 -	4 Alford L. Spooner 10-6-1952


Mount Hope Cemetery	Range 6
S. W. 4 Anna Louzon Owner.  1 Peter Louzon 10-4-19  2. Anna Louzon 3-24-1938  Godalade D. Palmateer 2-25-1930  Wellington Palmateer 5-12-1934	N. W. 14 Maude Paplow Owner.  1 Charles N. Paplow 7-5-15  2 Maude L. Paplow 7-2-18  3 Olive Sandry 9-17-23  4 Eliza a. Funter 3-10-1927
Willington Falmatier 5-12-1934	4 Eliza W. Juster 3-10-1927
	Lot No 297 Range No. 6
	Remarks:
SCALK: 3 feet = 1 inch.  S. E. 1/4 Ulimie as Sa Glieve Owner.	N. E. 14 Villiam Holfs . Owner.
2 Minnie Bolgh 3-21-1957 3 Wilhelm Glien +-20-1957	2 Sophia M. Schmidt R.B. 1000 18 3 Caroline M. Walfe 6-7-1969
4 Elizabeth E. Gliews 11-17-1948	4 William & Wills 11-30-1931

unt Hope Cemetery	Range 6
Henry Banks 3-21-23 Amanda M. Banks 6. 12 Talmener O. Banks 4. 11.19	N. W. 14 Blanche M. Holliday Owner.  1 a. Wesley Holliday 19 18 193:  2 Blanche M. Holliday 19 18 193:  3   Pex Clifford Corbett  4 Frederich allow 10-26-83
of the state of th	#34 th bought Lot No.299  Range No.6  Remarks:
Convolite -	
BLESEE P	Compact 18
SCALE: 3 feet = 1 inch.  SEE 300 R-6  E. /4 George B. Abollio Owner.  E melius N. Mitchell 5-16-1966  Marie B. Mitchell 10-4-76  Clare D. Taylor 12-21-1971  Ernest B. Taylor 4-9-1960	N. E. H Liggie a. Scharfer Owner.  1 Henry Sanders 2-10-1950  2 Barbara Shaffer 1-20-1962  3 Sarah a. Kuhno 3-12 g



Mount Hope Cemetery	Range 6
S. W. 4 Famie Knapp. Owner.	N. W. 14 Nette It andrews. Owner.
1 Joseph. Г. Унарр. 8-13-18	
2 Fanne P. Tragg 12-24-74	2 William N. andrews, 10-14-18
2 Famie P. Tragg 12-24-74 3 James Dukelan 5-23-23	3 Nettie andrews 12-16-1937
4 Mary Dukelow 1-12-1928	4
	20 =
	. Lot No. 305
	Range No. 6
	, Remarks:
	PERPETUAL CONTRACT P. C. 1.8
	PERPETUAL CONTRACT
j j	· · · · · · · · · · · · · · · · · · ·
	F3 Niswalk
	No.
\$ 33	
· 3	
83	
Tool Non 6	
3,5,	
1 2 . 4	
	1 2 3 1
enes.	
t the second of	
	lc .
	for 12
	1000 128/31
	10/29
SCALE: 3 feet = 1 inch.	PERPETUAL CONTRACT
5. E. 14 Fannie Anapp. Owner.	N. E. 14 Bertha Sendricks Owner.
Harry Clayton 5-9-1957	1 Robert Hendricks "-21-18
Harry Clayton 5-9-1957  Elizabeth Clayson 9-10-1969  Bobat John Dispelow 4-1-1942	2 Bertha Hudicks 3-15-1937
8 Robert John Dupelow. 4-1-1942	3 Phur L. Hendricks " - 21-18
4 Laura Bell Dukelow 7-18-1969	4 Colus. G. Danger 9-2-1952

N. E. Frances V. Walker Owner of Parances V. Walker 12-19-17
2 Frances V. Walker 5-4-1932
3 John Walker 3-2-1921
4 Mande Walker Jefft 8-15-1945
marion Fefft 7-16-1985 asles

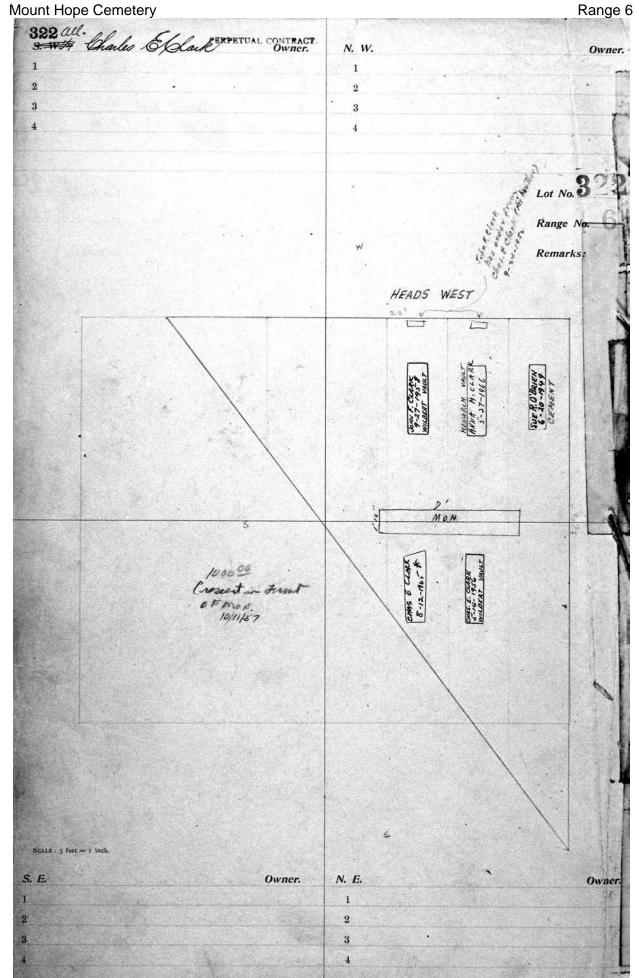


© 2009 Mount Hope Cemetery. Published with permission.

2 Anolia Lunau 4-1-1946 3 Frank Lunau 3-24-1933 2 Gora M. Miller 2-19-1969

S. W. Chillipsin & Sha Board Owner.  1 fourise E. madison 4-19-39 2 Ration & Brown 18/1982 3 ada S. Fay - 2-17-1940 Secretary 4 R. S. Emma a. Shade. 5: 8. 40 Sarahas	N. W. anthony Law Martha a. Shirth Owner.  1 Frances L. Wirth 8-30-1956  2 Clarine & Count 5-10-23  3 alice M. Melntonh 7-3-1947
for first of the	Lot No. 317  Range No. 6  Remarks:
# 3 2 1	
SCALE: 3 feet = 1 inch.  Little S. E./4 Chillein and Mr. Brown Owner.  1 Mr. a Brown 3-5-1936  2 Phillipina Brown 11-17-1942  3 Ma a Brown R.B. 5-8-19  4 Ruth W. Brown 2-20-1953	N. E. M. arthony S. Whatha a. Math Owner.  1 anthony L. Wirth 11-24-1954  2 Martha Wirth 124-18  3 Mary B. Hano. 12-18

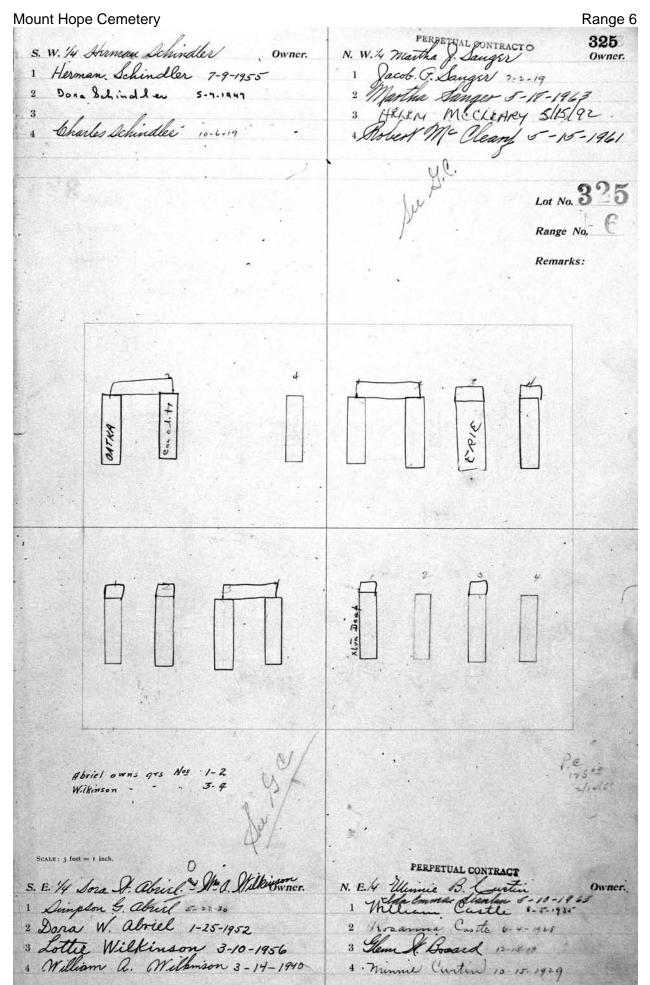
. W. Owner.	N. W.	321 Owner-
		Owner.
	1	
	2	
	3	
	4	
	P	991
		Lot No. 321
		Range No. 6
Der Page	380 for this diagram	Range No.
		Remarks:
	1000 1000 1000 1000 1000 1000 1000 100	
		1
SEALE: 3 feet = 1 inch.		
	1. 9. 00/	
E. Owner.	N. E. H Lillie & Kelly.	Owner.
	1 William Copeland	5-68-18
	2/1///	
	3	



Mount Hope Cemetery Range 6 Owner. N. # Unterborn & Stittenberg Owner.

8/14/8/ Conerce 1 Circl 7. Unterborn 8-27-71

8/18/67 Falinia 2 Minnie H. Unterborn 2-17-1866 4 Frieda Busse 9-4-1962 Range No. Remarks: N. B. Unterborn and Wittenberg 1. Max Wittenberg 3-30-1951
2 Dranch Wittenberg 9.4.78 E'14 Lingles Owner.
Elisabeth Arrighton 7/23/81 Corbeth
Willie Mae Rease Buth 8/1/81
Lerard Ross 8/10/81 Latinus Tellian Demurae 8/12/81 Livera 4



Mount Hope Cemetery	Range 6
s. w. 14, Rachel Connor O Owner.	N. W./4 alics Haidt. Owner.
1 Thomas Common 2-8-19 2 Cligabith Stewart Common-10-8-40 3 Rachel Common 4-12-22	1 MARIE HAIOT 11-3-86 - 2 quin Haist 1-15-53 mother 3 alice Haidt R.B. 5-12-19 haughter 4 ZONA CANTY 5/27/93
· 6/· · · ·	Lot No. 3
4.	Range No. 6
	Remarks:
	1 2 3. W
SCALR: 3 feet = 1 inch.  5. E. 1/4 Schaubert & Raymond Owner.  1 Harold E. Raymond 9.5. 20  ASHES Florice F. Raymond 11-20-1772  3 Amelia M. Schaubert R.B. 6-21-1956	PERPETUAL CONTRACT  N. E. Elizabeth Rebale  Owner.  1 Edward G. Abbule R. A. Sto. / 2  2 Elizabeth M. Habrer b. 10-13-194  3 Mary J. Jones - 1 - 26-1943

4 Ruth G. Magorn 9-23-25

Scale: 3 feet = 1 inch.

S. E./4 C. Raymond Coth. Owner.

1 Hamiet Stade 75.28-1945

2 Sorotty G. Roth 5-1945

3 Treduck W and 5-19-1966

3 Treduck W and 5-19-1966

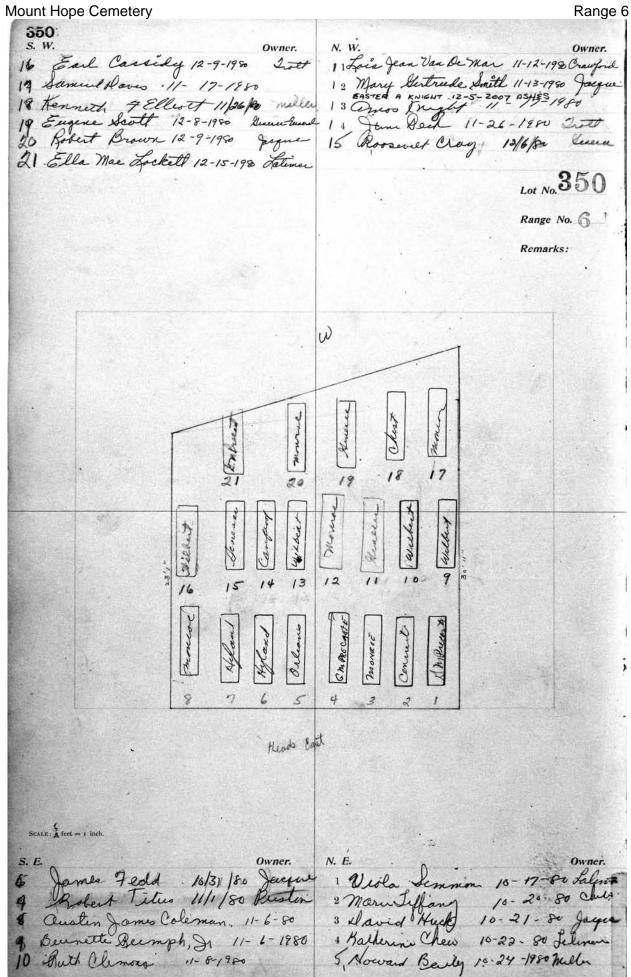
4 Many Jame and I - 20-39

4 John P. Ryam. 18-13-149-149

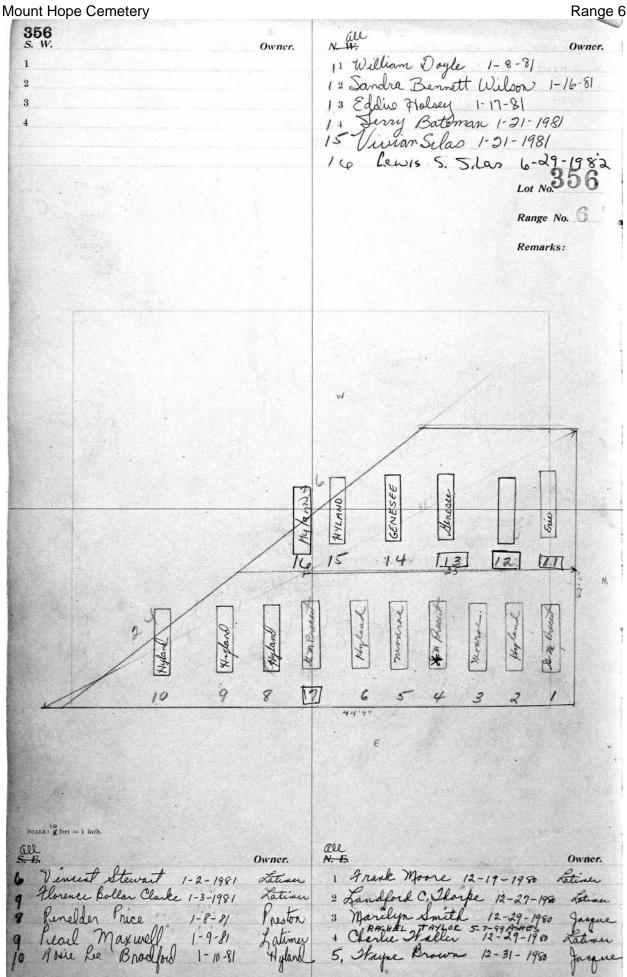
S. W. Part Clurence V & Riggie & Weeks Owner.  1 Clarence Weeks 5-14-1966  2 Elizabeth Weeks 9-8-1944  3		out part of S. W. Part Clurence V & higgie & Weeks Owner.  1. Clarence Weeks 5-14-1966  2. Elizabeth Weeks 9-8-1944  3. Olm. H. Baitman 1			17-83 11-15-8 11-15-8 10-11-	0 Owne 1-15-83 1-15-83	
	(* 2	2."	<b>У</b>	3	· 4		
	Living stew	mound	Smchax		Willart		
		,	. 2	3	4 .		
			MONARCH	LBARTION	MONARCH		
				150 00 p.c. 5-2	6-63		
SCALE: 3 feet == 1 inch.	Owner.	1	Gleni T. HAWA	Belle C		Own	
		3 7	Marion 1 Marion 1 Len L. Bu	+ Buck	-10-1967 7-25 8-29-196	-83	

336 S. W./4 Villiam Utulley. Owner.  1 Hilliam Mulley 4.4.1928 2 Mary L. Mulley 11-4-19 3 Janet M. Held 4-16-1952 4 Herman Held 11-30-1968	N. W./4 Charles L. Hooper 4-18-1947  2 Caroline Hooper 8-11-1949  3 Edna Hooper Chamber 5-3-1948  4 Harriet C. Slowin 1-10-1949  Lot No. 6 The Remarks:
	NORWALK S
	Steel Kurp
Scalk: 3 feet = 1 inch.  S. E. H. Agnes A. Bull O Owner.  1 Edward J. Bull 11-25-19  2 Agnes Dt. Bull 7-3-1931  3 Jean A. Bull: 12-3-19  4	PERPETUAL CONTRACT  N. E./4 Charles L Aboper Owner.  1 Katie Romay Hooper 10-24-1932  2 Griv. M. Otorper 6-30-1932  3 Blanche Bailey 11-9-1953  4 Lenge H Bailey 8-16-1963

	e Cemetery		nge <b>49</b>
s. w.	Owner.	N. W.	vner.
1		1	
2		2	
3		3	
4		4	
- 1 to		for this diagram Range No.	0
		Lot No.	0
	Dr. Pagro. 386-387	for this diagram Range No.	)
	THE STATE OF THE S	Remarks:	
1			
			A S
1000			
<b>表記的意</b>			
			Verilla Control
Smark	_ , inch		
SCALE 3 feet	= 1 inch		
	= 1 inch. Owner.	N. E.	wne
		N. E. 0	w <b>n</b> ei
			w <i>ne</i>
S. E.		1	wne.



352 S. W. Frank John Heiteman 1 Christopher Paton 2- 2 Sophia Patow 7-27-3 3 Frank Heitsman 5-18-1 4 Minnie Heitsman 8-20-25	her Paton 2. 24. 26 1 Charles I Sthete 12-3-1971 20 melia W. White - 5.4. 78 man 5-18-1946 3 Muriel R. White 7-10-1957			78	
					352 No. 6
5		4	3 2'	- General	Ň
Sund in water thanks in the Onders		4	3 2		
SCALE: 3 fect = 1 inch.  S. E. 14 Angiline M. Johnson  1 Albert M. Johnson 5-29-20  2 Augeline My hos on 8-27-19-3  Elwin Johnson 2-4-19-6  4 Lema D. Johnson - 9-23	13	1 arts	Mary P. Ilh hur & White y R. White	- AB (-2-70 - 11-19-195	Owner.



ount Hope Cemetery		13777			Rang
S. W	Owner.	N. W.			361 Owne
	owner.				Owne
1		1			
2		2			
3		3			
4)		4			
RESERVATION OF THE RESERVATION O			1.09		201
				Lot N	.361
	201 151	f dis			. 6
Der page	381 401 /	nes cuagra	an .	Range	No. 6
				Rema	rks.
					No.
					10
	5.7				
		1 :			
		100			
		1 1 1 1 1 1 1 1 1 1 1 1 1 1 1 1 1 1 1			
					100.43
The second secon					
					To the state of
					1 造殿
					1,000
				,	
Source four as inch					
SCALE: 3 feet = 1 inch.					
	Owner.	N. E.			Own
S. E.	Owner.	N. E.			Own
S. E.	Owner.	1			Own
S. E.	Owner.	1 2 .			Own
S. E.	Owner.	1			Own

Mary Blakley 7-9-1945

RUTH S. FAULKNER 3/13/91 ASHES

ROBERT PAULKNER 1-2-1965

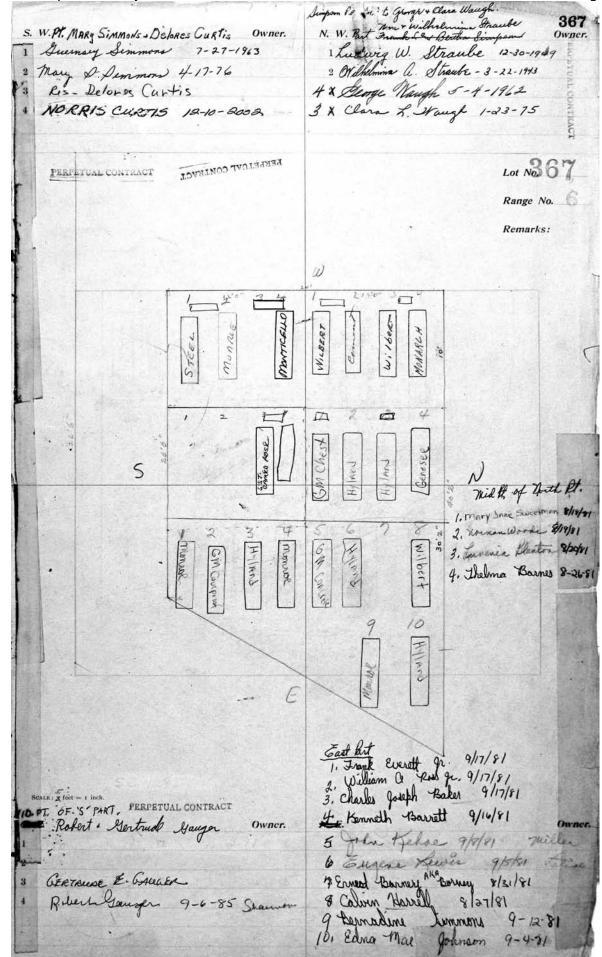
Owner.

5. F. Robert & May Blakly

1 John m. green 3-3-23
2 Fred M Green 6-23-1931.
3 George B. Green 2-15-1951
4 Peop Helen Cost
ALLE OF SON JAMES ACCE
WILL ALL IN CASKET WITH FREEN

© 2009 Mount Hope Cemetery. Published with permission.

ount Hope Cemete 666 . w.	11	Range		
	Owner.	N. W.	Owner.	
	4 .	\ 1		
		2		
		.3		
		4		
			Lot No.366	
	Der Pages 388-	389 for this diagram		
			Range No.	
	Walter Co 1		Remarks:	
CALE: 3 feet = 1 inch.				
E.	Owner.	N. E.	Owner.	
		1		
		2		
		3		
		4		



© 2009 Mount Hope Cemetery. Published with permission.

Alyacenth Campbell 6-10-1982 (latine) 2 Virginia Mas Morse 5-25-1963 1-1883 - Judia : Konstaninos Vasulapoulos 5.24.1983 Edward Saler + Cornell Games

1 Roberto M. Bittner 62-82

Owner.

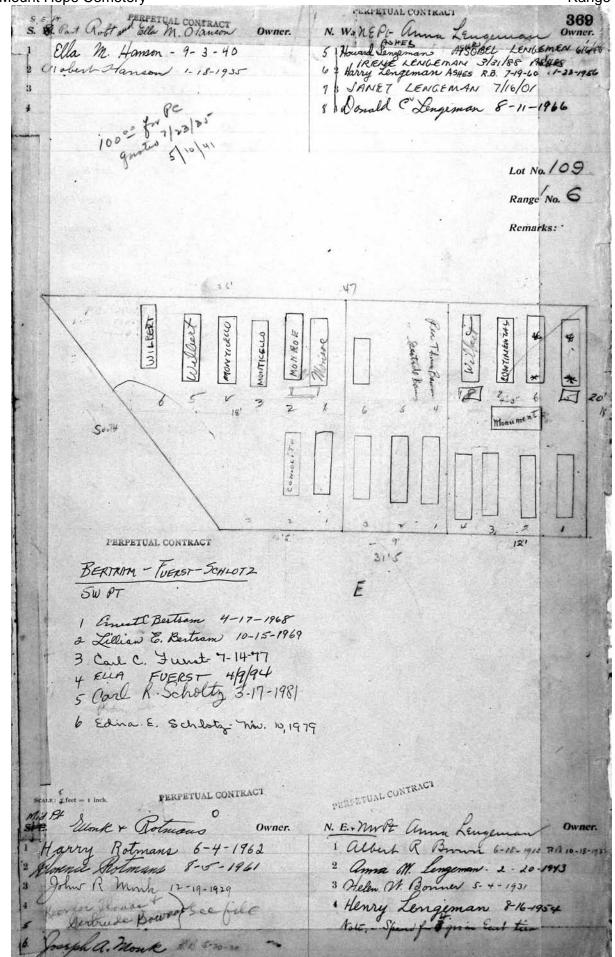
N. EA

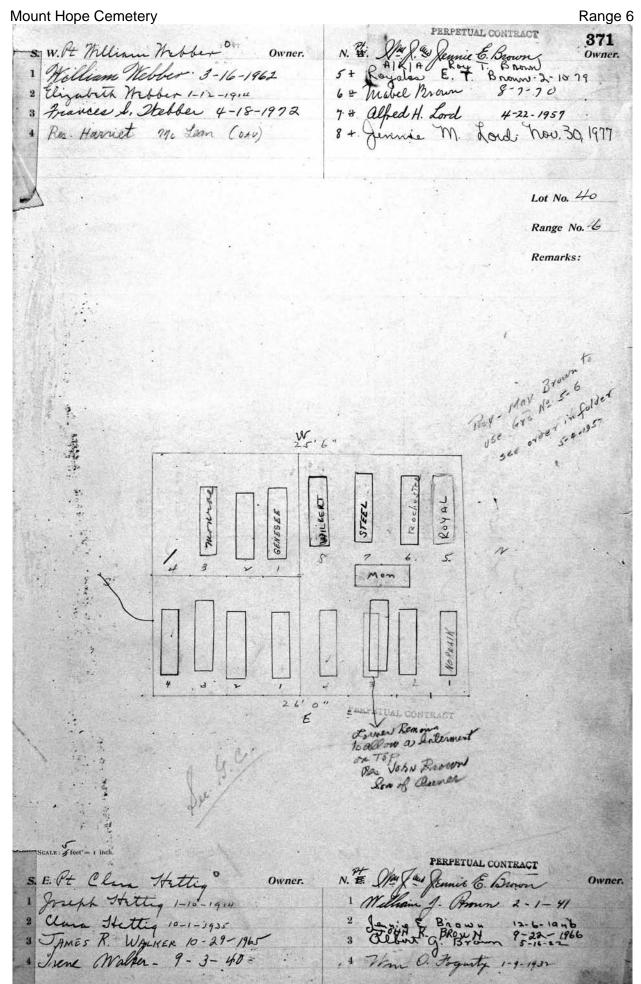
(TACQUE)

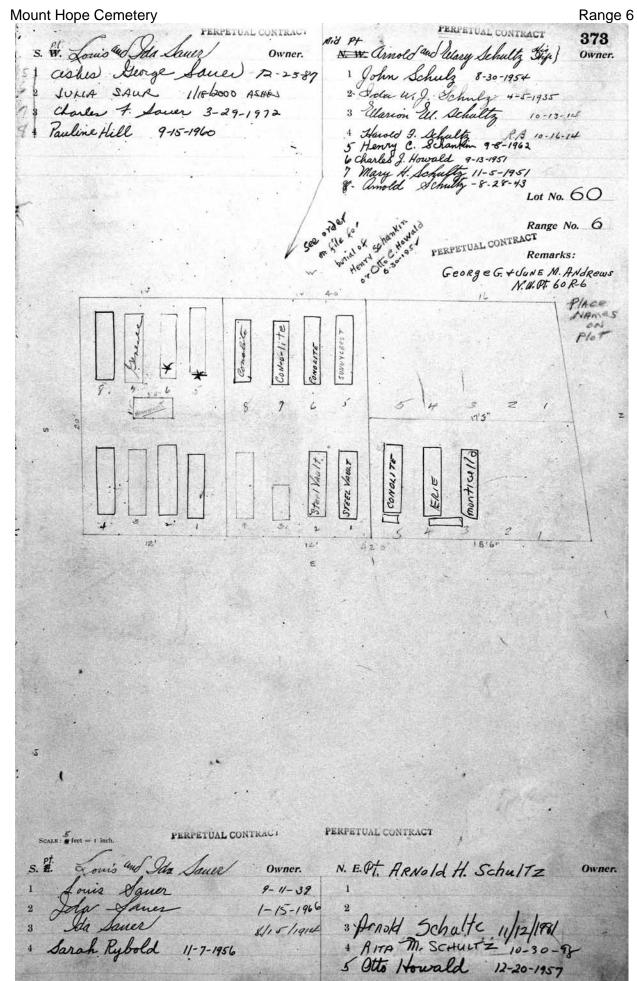
2 ope O Ciner Playlass (Dec 1100)

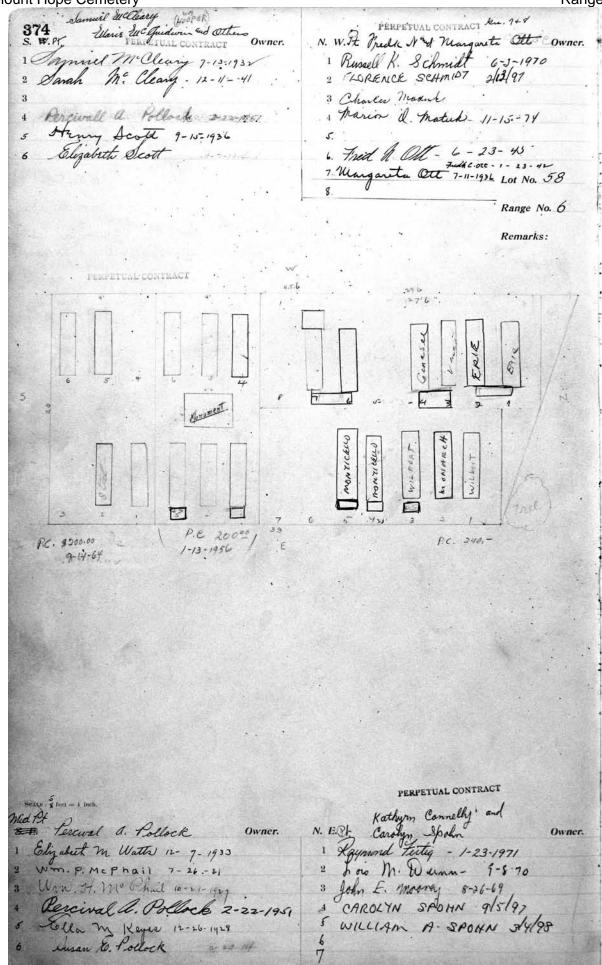
SCALE: Licet = r inch.

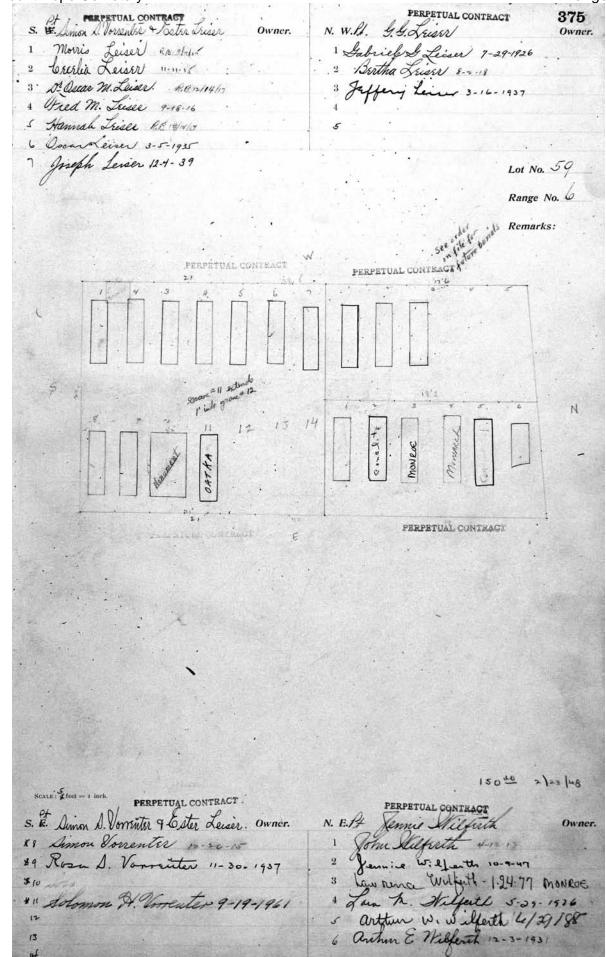
S. E. 14











S.E. H. John G. Jacob. Owner.

1 John Everge Clemm Jacob 9-24-1932

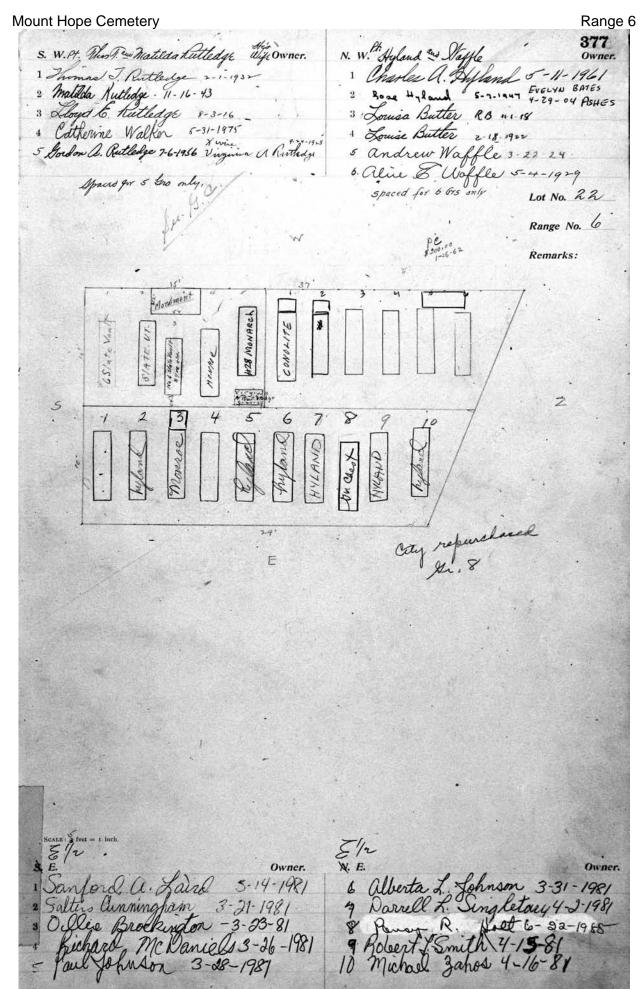
2 Margaret A. Jacob + 200

3

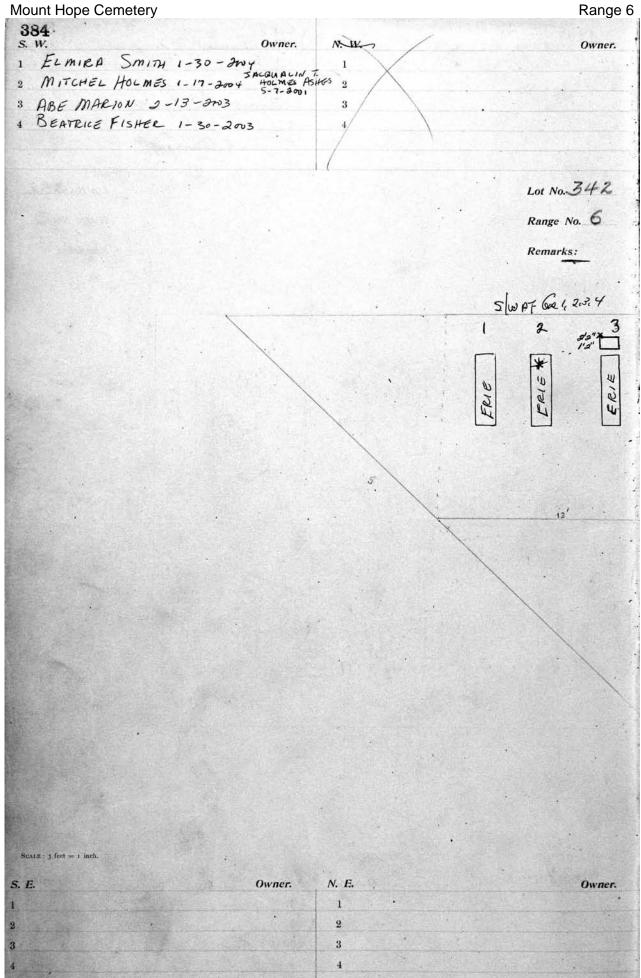
4 Spaced for 3 Graves anly.

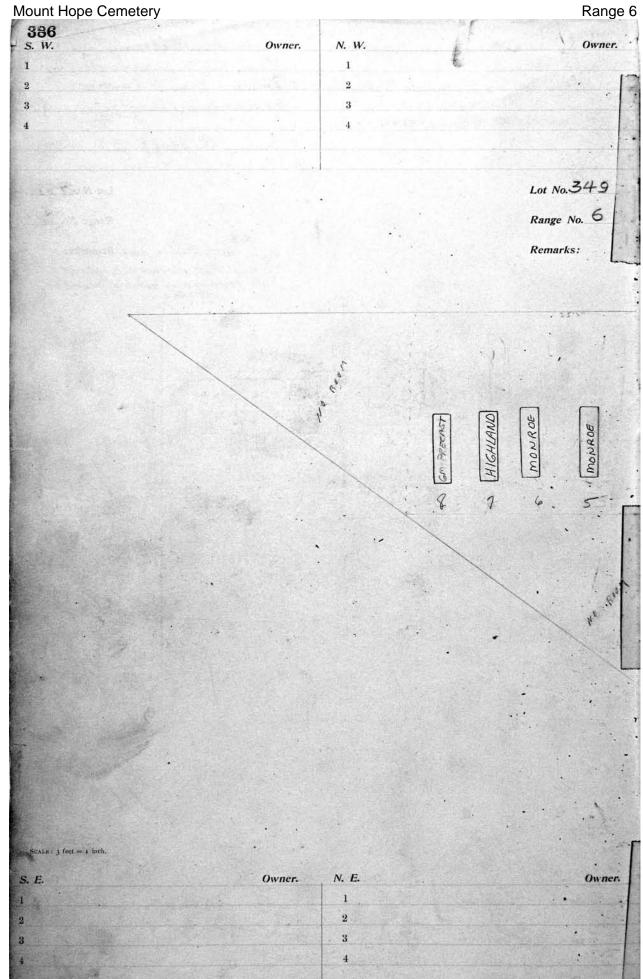
Dorothy E. att ridge - Jan. 21, 1980


spaced for 5 Grs only.

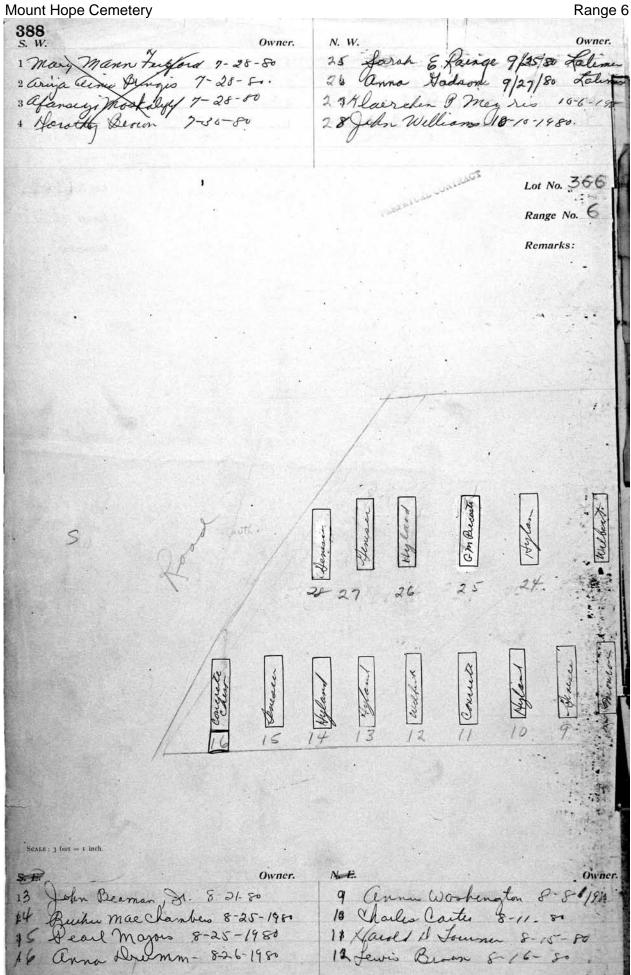



Mount Hope Cemetery Range 6 W. Pt of Mid Pt Owner. Owner. Witters 12-19-1959 1 James & Mc Conty 6-8-1933 2 Geraldine Witters 3-18-1933 5. Elizabeth Witters 1-8-26 1 Lot No. 192 Range No. 6 Remarks: SCALE: 3 feet = 1 inch. N. E. Owner. 3











Mount Hope Cemetery Range 6 391 & w. Lier 1 B. West Tier 60 France Clubin Jung 5-8-14
60 France Clubin Jung 5-8-14
90 Januar Kuleba 10-28-74 8 A Elsie Waldron 4-9-76 8 B Clemin tine S. Roy 41.78 8 C Leroy B. Miles 6/29/70 9 A Res Leslie Waldron 98 Ralph G. Wade 10-20-1976 9 C Lillian K. Whidt - 3-9-77 10 A lana V. De Romana S. 15 77 Continuel 44 /2 10 B Kathring Shalli 7.77 from Lot No. 44 /2 City repurchased Range No. 6 10-0 Remarks: SCALE: 3 feet = 1 inch. S. E. Owner. N. E. Owner. 2' 2 3 3

