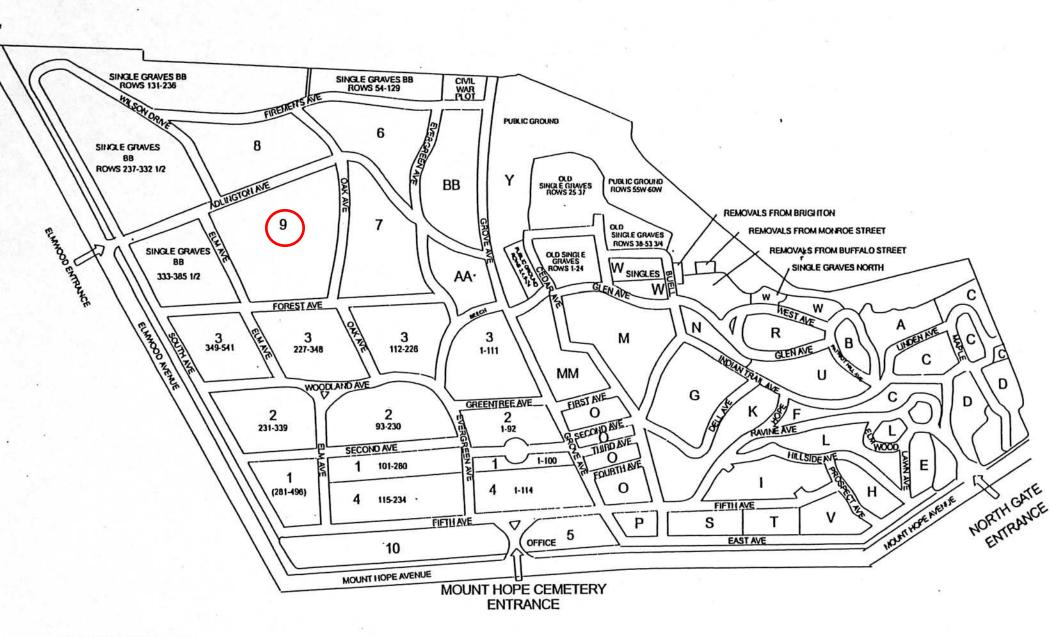



MOUNT HOPE CEMETERY 1133 Mount Hope Avenue Rochester, New York 14620





© 2009 Mount Hope Cemetery. Published with permission.

ADLINGTON AVENUE

		F	Range 9	Doubles,	Graves	1 to 116	going fro	m South	to North.						
MASONIC ROCHEST		STER	2	498	452	451	403	402	353	352	302	301			
PLOT FRIENDL'		Y HOME		497	453	450	404	401	354	351	303	300			
	587	582	547	542	501	496	454	449	405	400	355	350	304	299	
	588	581	548	541	502	495	455	448	406	399	356	349	305	298	:
	589	580	549	540	503	494	456	447	407	398	357	348	306	297	
7	590	579	550	539	504	493	457	446	408	397	358	347	307	296	
	591	578	551	538	505	492	458	445	409	396	359	346	308	295	
2	592	577	552	537	506	491	459	444	410	395	360	345	309	294	
	593	576	553	536	507	490	460	443	411	394	361	344	310	293	
	5	75	554	535	508	489	461	442	412	393	362	343	311	292	
Ш	\ \ \ \ \ \ \ \ \ \ \ \ \ \ \ \ \ \ \ \	574	555	534	509	488	462	441	413	392	363	342	312	291	
Z		573	556	533	510	487	463	440	414	391	364	341	313	290	
Z	, [572	557	532	511	486	464	439	415	390	365	340	314	289	Walkway
ELM AVENUE		571	558	531	512	485	465	438	416	389	366	339	315	288	way
٢	Π	570	559	530	513	484	466	437	417	388	367	338	316	287	
		569	560	529	514	483	467	436	418	387	368	337	317	286	
		568	561	528	515	482	468	435	419	386	369	336	318	285	
			562	527	516	481	469	434	420	385	370	335	319	284	
		T	563	526	517	480	470	433	421	384	371	334	320	283	
	24		564	525	518	479	471	432	422	383	372	333	321	282	
		Ţ	565	524	519	478	472	431	423	382	373	332	322	281	
		Ī	566	523	520	477	473	430	424	381	374	331	323	280	
	4		567	522	521	476	474	429	425	380	3755	330	324	279	
	\Box	N 1/	\neg r	- 0			475	428	426	379	376	329	325	278	
	RA	11/1	ڄاچ	9	,				427	378	377	328	326	277	
	Lots	21	0 - :	595		ı	FOR	EST	AVEN			_	327	276	
	Frank Gi The Friend	llespie, re s of Mou			,				\v \C	VUE					

Frank Gillespie, rev August 2000 The Friends of Mount Hope Cemetery

RANGE 9

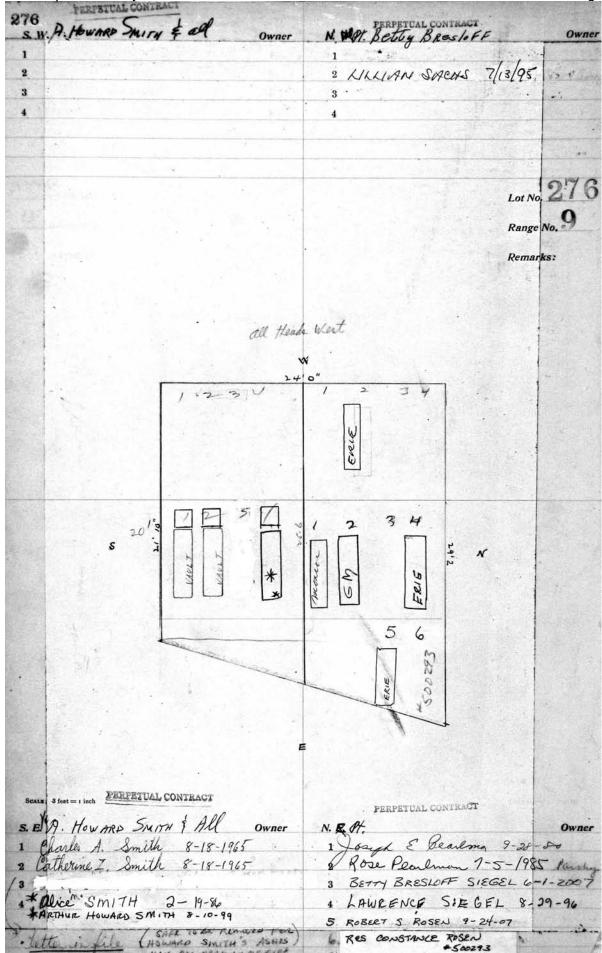
Lots 276-595

ELM AVENUE SIDE

Stones beginning on Lot 594 at Adlington Avenue and Elm going East on Elm Avenue

				cor	ntinued	
LOT	PART	SURNAME		LOT	PART	SURNAME
594	All		Masonic Lot.	569	W pt	Anderson
595	All		Masonic Lot	569	E pt	Burnes
587	SW pt	Newton		568	W pt	Day
587	SE pt	Siebert		568	E pt	Lipsky
588	SW pt	Myers		562	SW pt	Ries
588	E pt	Kennedy		562	SE pt	Kleasen
589	SW pt	Flodin		563	SW pt	Reeves
589	SE pt	Seavy		563	SE pt	Harris
590	SW pt	Traxler		564	SW pt	Dangler
590	SE pt	Pidisny		564	SE pt	Traux
591	SW pt	Tiftickjian		565	NW pt	Headly
591	SE pt	Frisch		565	SE pt	Mann
592	SW pt	Kassmann		566	SW pt	Hoffman
592	E pt	Perez		566	SE pt	Wagner/Kuhn
593	W pt	Carlberg		567	S pt	Schaeffer
575	SW pt	DeJonge				
575	SE pt	Marks			FOREST	AVENUE SIDE
574	SW pt	Engel		Starti	ng down	Forest heading
574	SE pt	Wickins		North		
573	SW pt	DeGraff				
573	SE pt	Engel		<u>LOT</u>	PART	SURNAME
572	SW pt	us/Dobrocho	wski	522	NE pt	Stevensen
571	SW pt	Haupt		521	NE pt	Salivaras
571	SE pt	Smith		475	SW pt	Hiller
570	SW pt	Eddy		427	S pt	Shannon
570	SE pt	Ostrander				de and allo

© 2009 Mount Hope Cemetery. Published with permission.

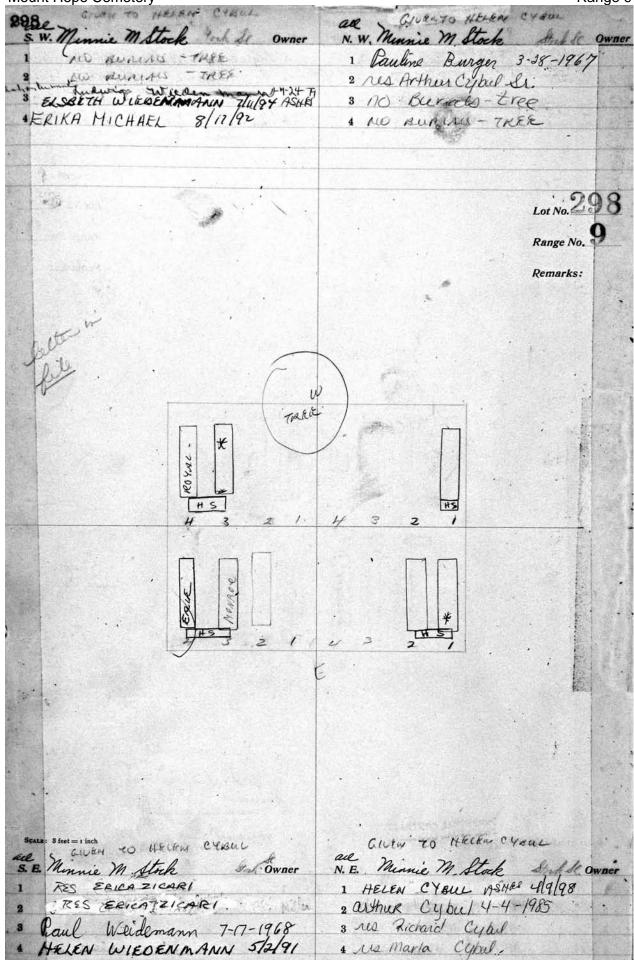


78 s. w., let	tje Van D	nel EL FER	CONTRACT	Owner 6-2003 Asue 4-1967 "	N. W.4	Gertrude 6	MILES CONTROL OF THE PARTY OF	L CONTRACT	Own
2	your per	John	ine in	7 176 7	2 Mars	Engelhants	84 0 931	Mer/28, Ash	25.
20	3 Neth	Van	cn:ol	4-6-87	3 014.	t Engelhard	Copma	yeekard.	1134-25
	Same		", un	7 - 07		er Engelhar			
					·	er ingernas	ac 10-27	-/70/	
		1							
		-							
	4	-						Lot No.	775
10000								Range No	.9
								Remarks	
		1			}				
			10	*					
			200			, ms483			- Harri
	7		ntrock	*	. 40				
			14	"0/ x"0),E		Ш			
		"	3	2 1101 1110	4, 3	. 2 , 1			
		914 3							
		*	4		v v	7 2	•		
			133			(-0.7			
			0 111		own	20.00			
			30,		4-				
		.4		1	4 , 3	2 1			
	()				2				7
					a t			60/	
					Men			17.8	
					to to		26	15	
					y tog			9	
			10.					6	
医阿尔纳								Y.C.	
							1.0	21	
SCALE: 3 feet = 1	inch	PERP	ETUAL CON	TRACT			2	distribution of	
E1/4 Do	etje Va	w Wie	e	Owner	N. E.14	ada 6.16	enher	~ 3	bwne
10	Sim / Va	n Ilie	l. 4.8-	1920	· 1 Jan	of Renner	/ w-w-	1929	
della	ilme Va	Vain h	il - 11.	2.2 - 41	2 6 m	una Ren	ner 3-30	-1929	
Porne	lins J. Van	niel	5-23-19	161	3 ada	E. Renne	er 4-4	-1949	
2m	wel Von	niel	3/18/55	Ashes	4 Fred	I whippe	De:12-5	-1934	10461
1.70					4 Poses	here Whip	le 2-22	-196+ CH	US SAND
			Maran BA	Maria Company	1	///			

Mount Hope Cemetery	Range 9
PERPETUAL CONTRACT	PERPETUAL CONTRACT 279
S. W. 4 Ellen D Smith Owner	N. W. 4 Senge Martin Owner
1. Folward & Smith 4-20-19 29	1 Storge S. Martin 12-30-1961 2 Blanche D. Martin 6-12-1949
2 Ellen D. Smith . 4-13-1942	2 Blander & martin 6-12-1929
3 Esther A. Smith 6-12-76 Ashes	3 Mary A Verritt 521-1968
(1. Eve a Smith 5-10-98-ASHES	3 Mary A. Hewitt 5-21-1968
The of C states 3-10-18 HOHES	4 Eugenie Jean Martin 7-18-1939
Mark D. Smith - 8-30-78 ASHES	
	letter in file for asker of
	letter in file for asker of HELEN MARTIN NEUBERT IN
	GRAVE 102. Lot No. 279
	PERPETUAL CONTRACT Range No.
	Remarks:
2 roge 6	/ Mon 4
Line I	1 1 1 1 1 1 1 1 1 1 1 1 1 1 1 1 1 1 1
	\Box
	TAULT
1 2 3 4	
SCALE: 3 feet = 1 inch PERPETUAL CONTRACT	
s plus 2 1 Daniel	N. E. Fred H Bartling O Owner
S. Elle Carah De Vin Owner	
1 Legrand De Vin 6-18-1929	1 Um Burting - 6-27-29 1813. 8-3-1929
2 Surah Dellin - 1-31-1961	2 Louise Bentuy 6-27-29 A38-3-1929
3 Frances Huss 12-14-1953	3 There a Barthing 4-2-1948 4 Judwig & Butling AKA Traduck Bartling
4 John Huss 9-3-1946	4 July of Buthon AKA Tradrick Bartling

Motion . owns grs 3-4

S. W. Stah 1. Of States of Acres (4) 1 Selah m Ofarm 2-13. 1934	N. W. "4 Josephine Guffit Owner
2 Martha S. HARRIS 7-23-71 3 Mancy B. Harris - 2-13-1968 4 24 Harris B) 5-15-43	1 Rouise E. Williams . 4-4-1953 2 Raymond H. Triffett 10-12-1955. 3 Josephine Griffith - 7-2-40 4 Ansel M. Griffith 12-31-1931
•	
	Lot No. 297 Range No. 9
A SAVING	Remarks:
6 c	123°° 23°° 23°° 23°° 23°° 23°° 23°° 23°°
A Shore	Canality of the state of the st
See order 11/3/1144 MITGERT This folder	PE 35 150 25 1 222-60
PERPETUAL CONTRACT PERPETUAL CONTRACT SCALE: 3 feet = 1 inch	Bird: Climo 1+2 Junicem: 3+4 reaser LOAL CONTRACT Gro 1,2 Margaret Bird George, Jamicombe.
S. E./4 Matildar R. Enelich Owner 1 Narl a Inelich 11-20-1933 2 Matilder R. Guelich 8-11-71 3 James The Cork 9-29-1969 4 Veraking Mc Cort 5-22-1957	N. E./y. Source of Ariffilh Owner 1 3 Horge M. Jamieson 2-21-79 4 Ella Jamieson 6-22-1960 Attention file donating 1-2 Spierus en file donating 1-2 Spierus en file donating 1-2 TO FA Milk James Church or NH



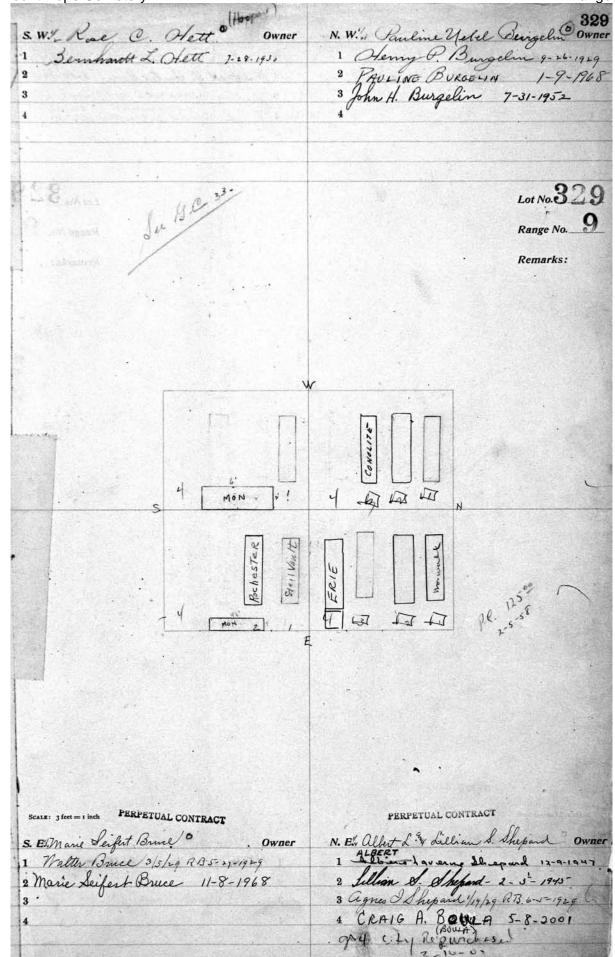
N-15-99 RB 9-23-1930 N 5-29-1950	4 Jennie Beatty 7	3-19-1962 1-3-1930 1-3-19-1962 1-3-1934
	4 Jennie Beatty 7	
	N+ 0 +	1-9-1958
	Note - Ready to own 1st ad 2. Buty 3rd and 4	THE RETUAL CONTR.
		Lot No. 30 Range No. 9
	Sterky.	Remarks:
30 Waseel	Slate Sault Conoult E	
Committed &	Genese F	
lymant Owner RE.6-19-58 RE.6-19-58 RENG-19-58 RENG-19-58 RENG-19-19-19-19-19-19-19-19-19-19-19-19-19-	N. E./4 Mm. murray & Jamie 1 Miliam M. Fole 2 Jennie B. Foley 5-10	R. Frley Own 4 6-22-1936
	T. CONTRACT So Michelle 1	1. CONTRACT Con

unt Hope Cemetery	Ran
W. & col render Dwner.	N. W. Trank of Cromback o
Fred Wahl 9-35-1965	1 Frank Crombach 7-10-1953
Marth Wahl 5-9-1930	2 Etta Crombach 5-9-1930
Willard Wahl 9-21-1953 Tredenice C. wahl 1-19-90	3
predentice want 1-14 70	4
Sec No	Lot No. 30 Range No. 3 Remarks:
	Remarks:
Erie L	
Morriceus & Horriceus	1 2 3 Y
PERPETUAL CONTRACT-	cc.
	Limp ACT
CALE: 8 feet = 1 inch C. Lawrence Kilmer	PERPETUAL CONTRACT
E1/4 Gladyo a Carey Kilmen Owner	N. Els Inna Kistner 0
Charles Lawrence Kilmen 4-24-81	1 Frank Kistner 4-21-1931
GLADYS W. KILMER 4-25-2003	2 anna M. Nistner . 9-25-43
Lisa Jayne Kilner 7-15-1972	3 Norman Kistner 11-8-84
MILBRED W. OSEORNE -11-29-2007	4 Doroth J. Kistner 4-17-1970

SW. + Ward Zahlman Owner 1 Frank Jahlman 5-12-1926 2 John Deliest 5-26-1969 3 Melinda Zahlman 8-3-1957 4 Budolph a. Zahlman 7-10-1952		N. W. /4 Hoyt and Keeling ON 1 Franklyn M. Hoyt 4-11-1961 2 Edith Hoyt RB 5-20-1996 3 Margaret E. Keeling 6-23-1950 4 Kance D. Keeling 5-15-1965	
		V	
Greater in folder. Grades Nos 3 x 4 assigned to Rudolph x Melinda Zehlman 10-17-1949		C. Lot No. 2 Range No. 9 Remarks:	
	Conor, Tor	Steel Veult X Wilbert	
A Lephachased	Cours & tr	CHESS WAT IN USE "	
		Sente tune contract	
PERPETUAL CONTRACT 334 one Why Albert Reinhardt Owner		Transfered to John + Clara Mx Connell 11-3-1005 N. Elt VIOLET SCHOMAN OWN	
1 Frai U. Phillips 9-30-74		1 JOHN McCONNEW 11/3/90 2 CLARA A. McCONNEW 5-15-87 3 Res marry Holly 4 Res 7 Kickend Holly	

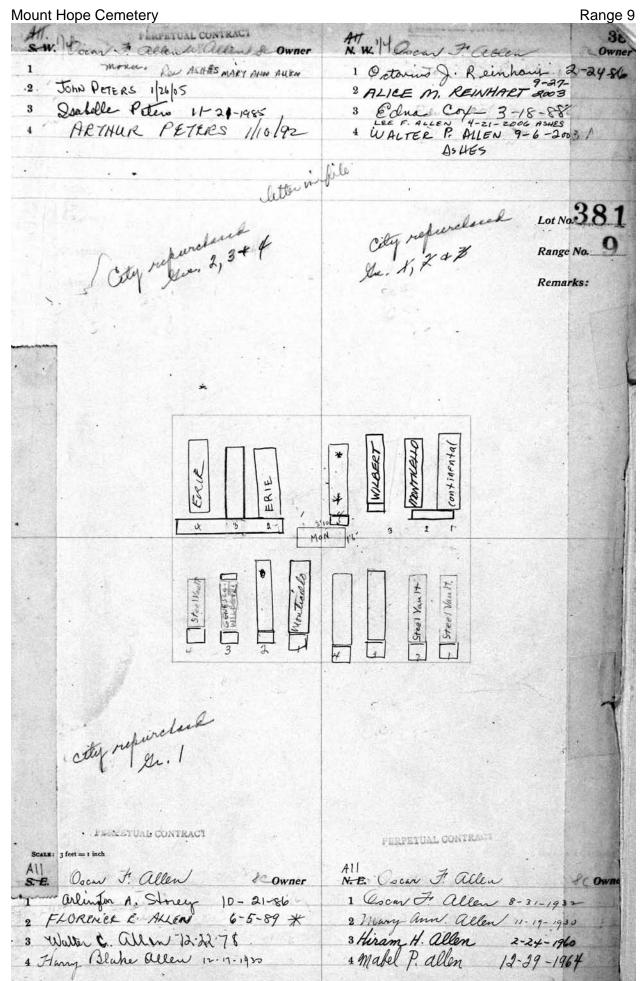
Mount Hope Cemetery Range 9 Burton + IRENE Louk+ PERPETUAL CUNTRACT / 14 31 WHY William + Rehta Sielaff N. W. H. John H. DAWSON Owner Owner 1 John H. Dawson 3-21-1955 3 Welliam E. Ester 4-4-1957 4 Augusta Ester " 12-31-19-45 PERPETUAL CONTRACT Les. 3+4 orly Lot No. 3 56 6.c. Range No. Remarks: Sleet Yault SCALE: 3 feet = 1 inch N. E. /4 Hurry B. Pheteplace Owner 1 Carolyn Pheteplace - 2-8-18-19 2 Harry B. Pheteplace 4-16-19-3 3 ada m. Pheteplace 4-22-81 S. E. /4 mm & and mm D. Dtatt Owner 1 William 7: Stott - 8-15-44 2 alie u. Stott 10-19-1935 3 William S. Stott 8379. Velow State 8-14-1972 4 Mary Y. Klingelschmidt 12-21-1959

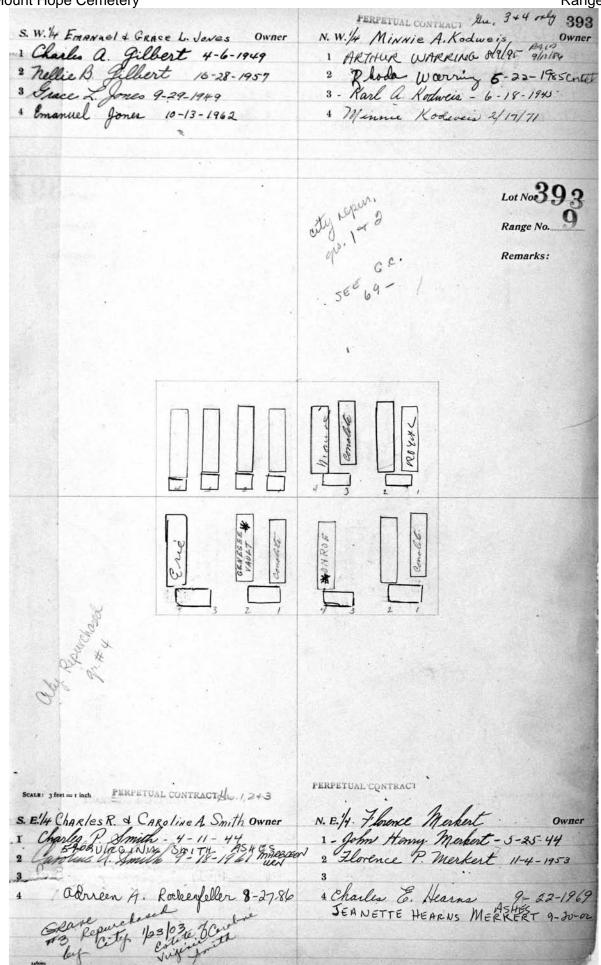
ount Hope Cemetery			Range
326		PERPETUAL CONTRACT	
S. W. William Of ashlony Owner		N. W. + NE 4 Samuel 9 may a More Owne	
1 William H. arkburg 7-23-35 2 annie B. arkburg 3-16-1928		1 Edward E. Famel 12-11-1935	
2 dine 13. Ushing 3-16-1938		2 Martha Gamel 6-3-1949 3 Eduard Raymond Lamel - 8-26-1972	
3 Elizabeth D. Smithon 5-21-1929		3 Church Raymond Alamel - 8-26-1972	
€ 18 Comment of the second of		4 arnald moon	e- 2-27-1985.
			996
			Lot No. 326
		zeeć.	Range No. 9
	10 - 10 -	6.	Kange No.
			Remarks:
		2	
	PERPETUAL CONTRACT		. X
	1 1 3	1 2 3 4	
		BUUL	
	Merwalle 3 Norwalle	Covarite Consult	
	Cement 3 Norwall Steel Val	Concessed	
	a No	No Go	A Property of the Party of the
	9 4 9		
	1 5 3 4	4	
	in m	hộđơ	
		Vault Vault	
		State State	
		m.	
		5° 4	
		2,4	
		PERPETUAL CONTRACT	
		PERPETOR	
SCALE: 8 feet = 1 inch			
200 2 01	Q1 170 7 0.N		.16
S. E. Elsie Bary . Ruby 1			19 3 Mary a Moise Owner
Henry Enaldinger	1/26/29 813 5-25-1929	1 5 muel 9. M	0004 6-8-1948
2 Ansan It Tracoling	er 2/20/24 PB 5-25-1929	2 Mary Mon	
		3 Stella Woore	11-19-1963
3 4		3 Stella Woose	11-19-1963 roore 11-17-1969



© 2009 Mount Hope Cemetery. Published with permission.

4 John H. Einess 8-21-45






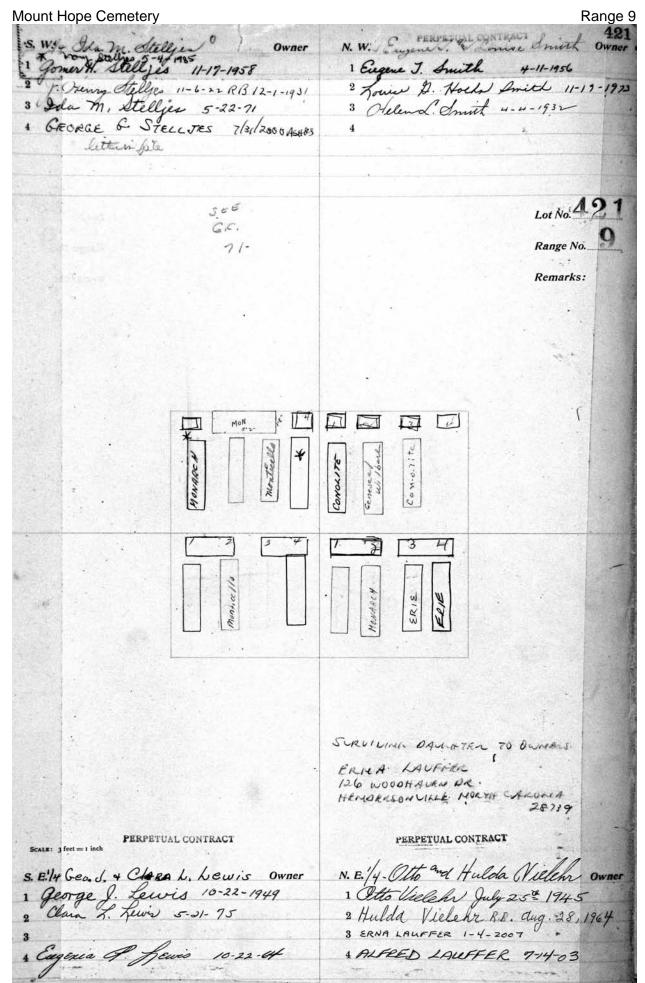
© 2009 Mount Hope Cemetery. Published with permission.

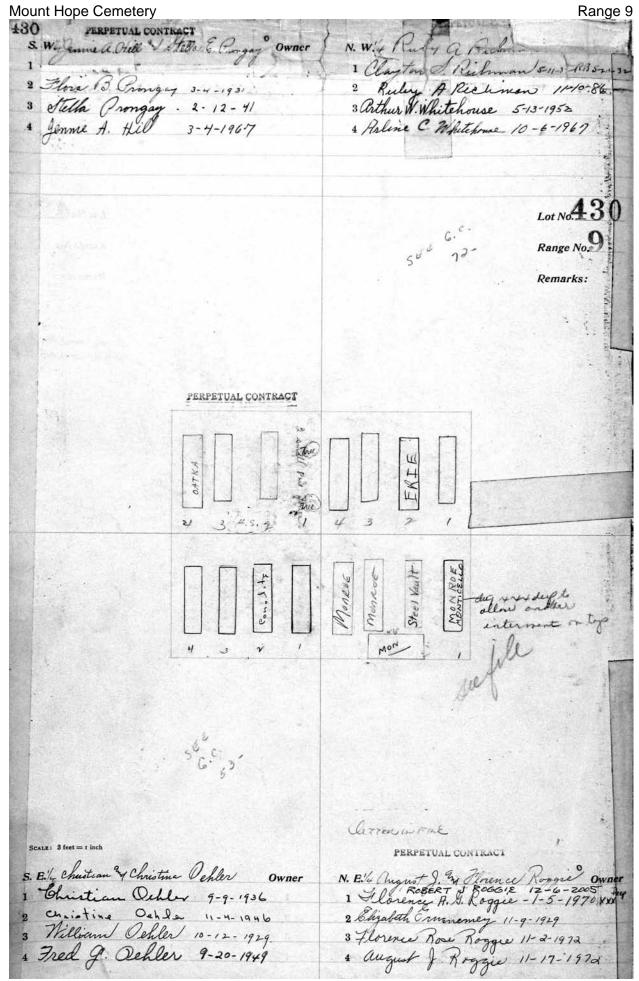
unt Hope Cemetery	Rang
SEL PERPETUAL CONTRACT	39
S. W. Maries a Stubbe Owner	N. W. Lathur E. & anna Cole Owner
William E. Stubs 3-13-1957	1 archur Cole - 12-5-1938
Ruth R. Hack show - 4:28-79	2 anne Eliz. Cole 3-25-1954
Ralph W. Stubbort10.79 ELISABETH STUBBS 7-6-05	2 Anne Eliz. Cole 3-25-1954 3 Ada Cole Hall 6-5-1933
ELISABETH STUBBS 7-6-05	4 Geraldine Smith 8-15-86
	PRICERTUAL CONTRACT
	FARE BLOOD GOT SALES
	Lot No. 39 C
	0 1/45
	Range No.
	Lot No. 39 C Range No. 9 Remarks:
	Of Radio
	Oto And
	o to o
	ms *
ERIE MONROS MONROS	
ERIE MONEO	
	14 3 2 1
MoN	101 12 1
Stee L.	W Norwalk
Syec Z	6816 84 Nors
No.	8 3
THE THE PARTY OF T	[7]
	See P.c. 72-
	P.
The second second	20
Scale: 3 feet = 1 inch PERPETUAL CONTRACT	PRESERVAL CONTO (*)
W8 7. 0 P+11.	1174 7 2 2/4
Charles Stubbs 4-26-13 RB 5-13-1931	N. E. Mary M. Heach Owner Trank Ofeath 10-24-1931
Marie D. Stubbs 10-20-1972	
Mane N. STUBBS 5/26/94	2 Mary M Heath 1-2-1927 3 ANNA H. LENNOX 11/27/2000
RES DONALD J. STUBBS	4 GRAVE TO REMAIN UNCIANT FOREVER
The robust of a second	* WOTOE TO TENTIN UNEUMIT TOTAL
	GH P. C'A
4	lette in file

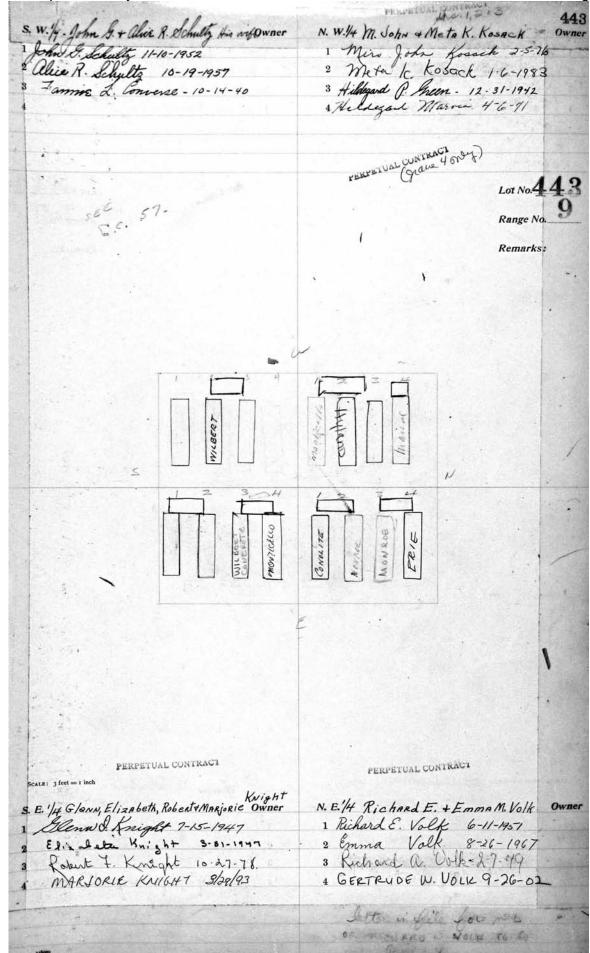
© 2009 Mount Hope Cemetery. Published with permission.

unt Hope Cemetery	Rang
18 PERFETUAL CONTRACT	PERPETUAL CONTRACT
S. W. L. Louise Meyor + aimee Moffitt Owner	or N. W. / Broadbridge + Bickle Own
1 william Mayon 1-3-1947	1 Whea M. Bradoidge 4-7-1961
2 Louise Meyer 11-10-1962	2 Agnes R. Broad bridge 10-13-1947
3 Felix Moffitt 3.21-1953	3
1 AIMEE M. MOFFITT 11-2-2005	4
	Lot No. 418
	0
AA SHEET	Range No.
• 1 to 1 t	. Remarks:
	Remarks:
* * * * * * * * * * * * * * * * * * *	
· · · · · · · · · · · · · · · · · · ·	
MENARCH MONARCH WILBERT Cono. S. +7	82000
MENARC MANARC	37 STE
4 3- 2 1	4 3 2 1
(a)	
E Nese	1 2
3	1. a *
16. HH	
7 3 3	1 4 3 3 1
	and the state of t
0.	
2/3	
7	
16. 1281	
. V'	
SCALE: 3 feet = 1 inch	PED DESIGNATION OF THE PERSON
	FERPETUAL CONTRACT
S. E./4 Norris H. Phillips Owner	N. E. 4 Broadbidge & Bickle Own 1 WILLIAM RICHARDSON 8-11041
1 Salusha Dean Phillips 2-26-1943	
2 Edith L. Phillips R.B. 6-28-1941	2 Ken Kerrin BIENCE
3 Ma K. Garate 5-25-1959	3 ASHES Benjimin H. Bickle 10-28-65
4 Homes Phillips 321-79	4 Min mir Milliant Bielle Feb. 1, 1980 Hold
irother of well.	letterinfele
. In Horris Phethys in Person 6-1-59	









Note: Deed reads Reinherd J. F. Monzok grave to

Tourist Hope Committee y	FRANKIUSE CONTRACT FRANKON & PROMISE
152 PERPETUAL CONTRACT	N. W. 4 Ethel Scott & Frances . Claren
S. W. & Walter B. Payne 1-30-1964 Owner	1 Clarence Sherwood 12-19-74
1 Mary Lorena Payne 2-3-1964 2 Watter & Payne 75-75 3 Chysleth J. Payne R.B. 2-17-1964	2 Francis L. Shrwood 3-9-19
2 Watter & Paye 25-75	3 Ettel Scott : 4-5-89
3 Elizabeth J. Payne R.B. 2-17-1964	3 c the server a 5 81
4 0 0 .	4 Russell P. Scott 2-15-1964
	Lot NA 52
	Range No.
	. Remarks:
PERPETUAL CONTRACT	PERPETUAL CONTRACT
1 2 3 4	1 2 3 4
Lange.	13 3 3 57
GEN. VAULT	100 de 100 100 100 100 100 100 100 100 100 10
<u>6</u> 3 3	
. , 3 3 4	<u>, 2</u> 3%
October 1981	
	Spared for 3 gram.
SCALE: 8 feet = 1 inch PERPETUAL CONTRACT	PERPETUAL CONTRACT
S. E. EVERETY HE GLADYS A. WOLTER OWNER	N. E. 4 GEORGE V. NOWACK OW
1 Exect 7 Walter 2-13-1965	1 Sparge C. Nowneh 6-13-1964
2 GLADYS WOLTER 10 bilgs	2 Florege Downet 12/2/1981
3 Paul & ullerton - 6-5-1985 ashes	2 Florage C. Nowach 6-13-1164 2 Florage Nowack 10/0/1981 3 GEORGE V. NOWACK SOUT
4 DOLORES FULLERTON - 4/25/92.	¥

© 2009 Mount Hope Cemetery. Published with permission.

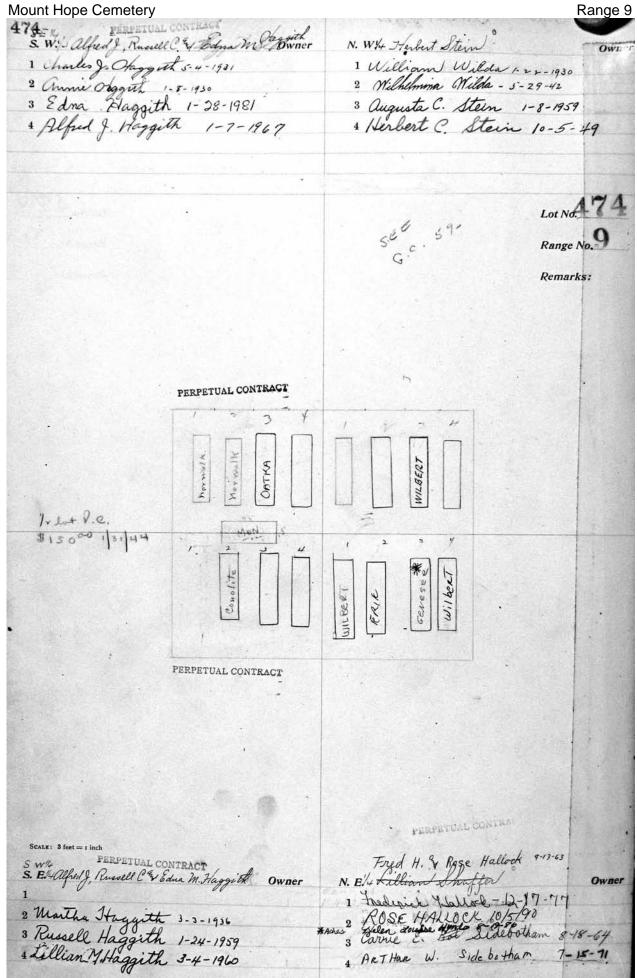
3 HENRIETTA M. TUCKER APRIL \$ 1984

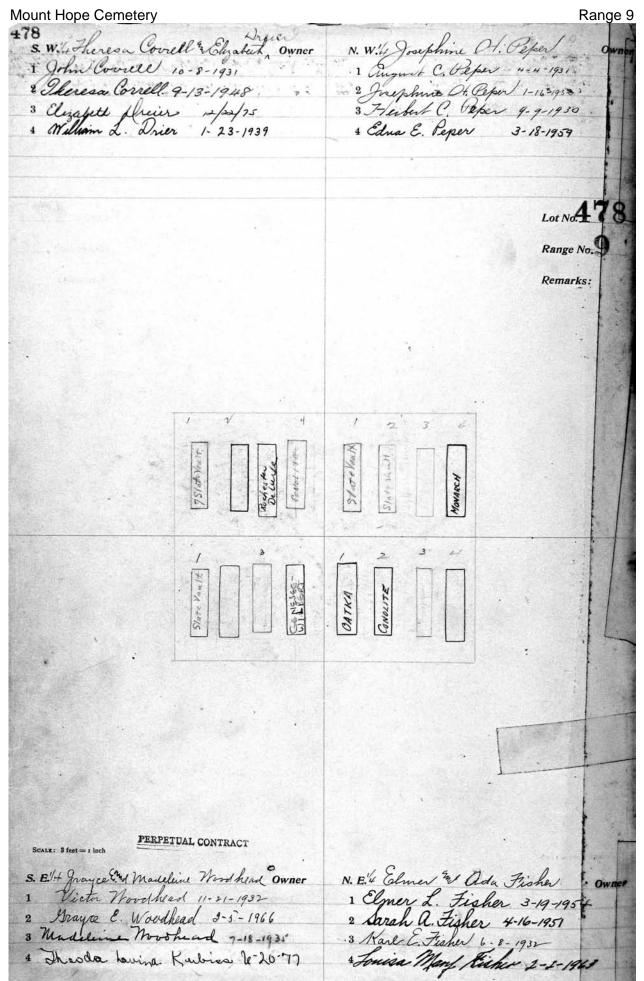
4 Herbert Lucker 6-6-1963

Daniea

4 : Surie J. Carey - 4-5-1944

Mount Hope Cemetery	Range
170 , a co o . FERREIUM CUNTAL	AGI 100 100 100 100 100 100 100 100 100 10
S. W. Frank D. Bunder . Ow	
1 Fronk U. Birder 9-27-1973	1 william H. Huss 16-14-89
2 Nola B. Binder 4-3-1954	2 France P. Huss 7.19-74
3 Dela Burne Binder 1-71-193	3 Une O. Preston - 1-20-1932
4	4
	Lot No.A.7
	Range No. 9
	Remarks:
	ψ .
1 2, 3	1 2 3 4
24	
led corker	
Tag.	
5 -	
Repurchased 18 1 2 3	4 1 1 3 4
nothing the second	
Kiple	
A. A. 基础设施基础 美国名字 E. M. A.	. 147
10 - 1 0 0 0 0 0 0 0 0 0 0 0 0 0 0 0 0 0	
Edward , + Kuth Z. thill	ips la
SCALE: Steet = 1 inch of , of full of this of the State o	ife www.
S. E. 4 Mediam 7. 4 Cha In Tilly Own	er N. E. 4 Tred G. Ofarus & Emma Wulff Owne
	1 adolph Walff 1-22-1932 thre Distum 4-23
2 Carrier Alexander Carretter to	2 Emma Wulf 5-31-1934 3 Mystle Wulf Durrance 12-31-1934 4 General Durance - 8- 2:44
3 Gille the Kindley There against	3 mystle Wriff Durrance 12-31-1934
	4 General Dumance - 8 1: 44





W. T. Claude E. Durney Owner	N. W. / Sugasta Murnehan 48
MARY WRIVEY 1/13/86	1 Samuel 7. Muenchau 3-22-1948
Chade & Durney 1-6-71	2 Augusta H. Muenchau 7-10-1951
Clara M. Durney - 9-21-1943	3 Rosert S. Muenclaw 12-9-1974
11 exte Schout 6-6-1962	4
() () () () () () () () () ()	
	Lot No. 483
	Range No. 9
	Remarks:
	PERPETUAL CONTRACT
PERPETUAL CUNTRACT 8-21-1980	8 - 4
8 21	
Mount Constitute	
non non	Monere
	H 3 2 1
* * * * * *	
Conot	
3 2	H 3 2 1
	distrib PPI
	Jaces for
P.C. 12500	Su 344 .
1-28-57	per a-VP.
	Bu 344 1
(FERFETUAL CONTRACT
	H.Pt. 3+4 7 Cm. only
PERPETUAL CONTRACT	Treatment Service Control
	W 11
1/4 Garbrule M. Hoffman owner	N.E. H HANSelman & Vicinus Owner
Prank P. Stoffman 10-4-1935 Pertrude M. Hoffman 12-30-1930 3 LOUISE HOFFMAN 6/ 194	1 HEARY J. VICINUS 10-26-1966
ervinal M. Hoffman 12-30-1950	2 Catherine H. Vicinus 5-31-1946
S COULD HOLLINAM CINION	3 Louisa Hanselman 5-27-1955
1 1 1 1 2 2 2 2	4 John F. Hanselman 1-24-1952
Frank Hoffman 8-8-85	

Range 9 Mount Hope Cemetery PERFETUAL CONTRACT 499 S. W. Owner N. W. Owner 1. 2 2 3 3 4 Roch Freendly Home all Range No. 9 Remarks: ROCHESTER FRIENDLY HOME SEE PG. 599 PERPETUAL CONTRACT PERPETUAL CONTRACT SCALE: 3 feet = 1 inch Owner Owner . N. E. S. E. 1 3

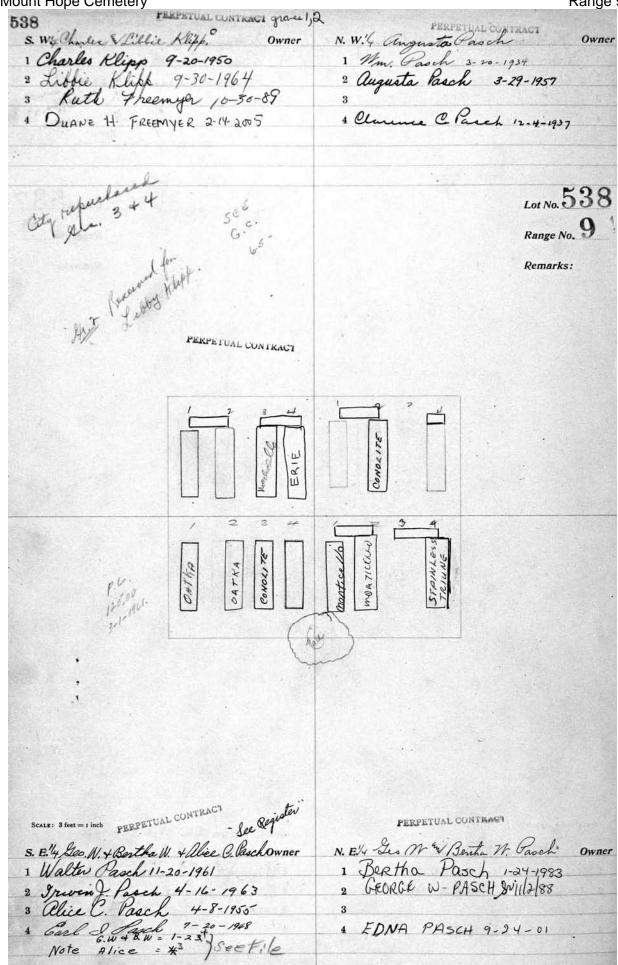
S. W. John Amstrus Wallace Owner 1x Robert Source Wallace 2-5-1934 2 Ida W. Dodge 11-13-1965 3 Marcia W. Juttle 12-1-1953 4 Cora Wallace 8-12-38	N. W. 4 Higginson & Riddell Owner 1 Marhen Higginson 11-19-1934 2 Clinebut Higginson 10-3-1933 3 Margaret H. Riddell 9-11-1945 4 Esther J. Riddell -1-2-42
	Lot No 515
	See 60. 47- Range No. 9
5 e e G.C.	CC. 47 Range No. Remarks:
1 2 3 4	. 2 13 4
Came (1776)	
1 2 3 4 1 mg	Newwark A
P.e. 125°= 1116°	
	See 6.c. 66-
Scale: 1 feet = 1 inch PERPETUAL CONTRACT	PERPETUAL WATER
S. E./4 Catherine Johnston Owner 1 Harry Johnston 2-23-1938	N. E. /4- Coma E. Mimil Owner 1 Mapoleon J. Bourassa - 9-11-42
2 Catherine Johnston 1.21-1946 3 Miriam E. Bristow R.B. 4-27-1938	2 Edna Doty 2-9-1966 3 Ely W. Data 13-30-1965
4 Vera E. Bristow 5-30-75	3 Ely W. Daty 13-30-1965 4 Rollie Chambers 4-26-1950
to be bureed on top - we	

S. W. & Hate B	New a Owner	N. W./4 Charlotte a Burne & Clark Owner		
1 Charles a. Br		1 Charles E. Durne. 7-8-1961		
2 Kate Baker		2 Charlotte A. Burne 12-15-1973		
3 Northy Hudso	~ 9-12-1980	Florence W. Cl		
1 Henry h. N	udson 10-29-86	4		
0				
			Lot No. 525	
			Range No. 9	
			Remarks:	
	Consiste Consiste	J ST		
	1 2 2 3	Genesie 30		
	63 3	PR		
	2 1	3 7 /		
	WIIBERT			
	1011			
	\\\\\\\\\\\\\\\\\\\\\\\\\\\\\\\\\\\\\\			
	1 3 2 1	y 3'· .		
		12500		
		125-61		
\$10000	SE 9 17"			
	. G.c.			
P.C. I JA"				
100 12				
	ERPETUAL CONTRACT		OC,	
26			lee 4 63-	
Scale: 3 feet = 1 inch	7 al a Pons		12/	
S. E./4 Carrie L. St.	angel & Mis Wisley Owner	N. El Frank P. Babon	h and Mauch Burne Owner	
1 John Stangel	12-26-1931	1 mm Burne		
2		2 Maude Burne	12-11-1963	
S. E./4 Carrie L. Stangel 4 Mis Visley a. Pors. S. E./4 Carrie L. Stangel 4 Mis Visley a. Pors. Owner 1 John Stangel 12-26-1931 2 3 Weeley a. Pond - 12-5-44 4 Mary S. Pond 5-2-1956		3 Frank P. Bac	book 7-16-1949	
4 Mary S. Pono	d 5-2-1956		och 4-24-1961	
Stangel . own	15 975 1-2 PERPETUAL CON	IKACT		
IONA. TOWN	s grs 2 4			

© 2009 Mount Hope Cemetery. Published with permission.

5. W. 1/4 Rosa A. Sahran Kulyer the Owner	N. W.14 Wm.F. + CAROLINE N. Shuse Owne	
1 Orchie a. Kulser 9-2-81	1	
2 Margaret P Kily 12-1-1973	2 William Skuse 10-10-1956	
3 Christine D. Bum - 9-3-40	3 Caroline n. Skuse 1-22-1969	
4		
Kulzer owns Grs . 1-2	Lot No. 534	
John owns Grs . 3-4	0	
	Range No. 9	
	Remarks:	
Note: - Deed reads Remains 940 Monument now		
on lot to remain undistorbed		
min .	1 + 2 3 4	
Be careful 22 2		
Be granted	U.	
	Se Xe Se	
	8	
	12 114	
7 3 4		
Constite Constite	MILECT AT	
1 6 m	₩ AT_	
	GEAVE	
PERPETUAL CONTRACT		
SCALE: 3 feet = 1 inch	PERPETUAL CONTRACT	
S. E./+ amanda L. Cahill Owner	N. E./4 Ludwig F. + Clara R. Wichman Own	
1 Frank C. Kunow 3-10-1938	1 Ludwig Wickman 12-1-1959	
2 9da Kunow , 4-2-1958	2 Clara Wichman - Jan 17, 1980 taul the DENNIS DE JONGE - 12 18-94 ASHES AFFOOT 3 RS-ASHES RHEAD-JONGE	
3 amanda K. Cahill 8-9-1984	3 , RIS- HISHES RHEA DATONCE	
4 Reilard C. Kunow 7-24-75	4 KES DESUMBLE learn empty	
	Y May 2 66	
	lette in ble	

© 2009 Mount Hope Cemetery. Published with permission.



hount hope Cemetery	Kange		
S. W. 4 Color & Mary Sophia Stacker OWNER OWNER	N. W. H Edwird + Louise C. Featig Owner		
1 Jack Stoyle 11-23-1935	. 1 Edwin L. Fertig 7-23-1953		
2 annie Coles 3-15-1438	2 Louise C Festig 9-20-1965		
3 Mary S. Walker 7-12-1952	3 Loren A. Fertig 11-13-1971		
1 John L. Walker 4-23-1949	Catherine Jeeting 4-21-1964		
	Lot No. 541		
	. 500		
	C.C. 72- Range No. 9		
	G.C. 72- Range No.		
	Remarks:		
R. May .			
WILBERT CONDESTE SINTE Vanit	MOUNE H		
lati lati	Moune		
2 0 6 6			
* 3 7 /	4 8 2 1		
	antoe and a		
COWOLITE	Monroe		
4 3 2 1.	4 3 2 1		
See /34			
Dec 1 34			
SCALE: 3 feet = 1 inch	PERPETUAL CONTRACT		
	120. 10.471		
S. E. 1/4 Charles Zeiner Owner	N. Eig Magaret Veifsteck Owner		
1 Charles griner 4-27-1936	2 Elizabeth Rufstan 1933 Oshe		
2 Anna S. Zeiner 6-14-1933	(2 Elizabeth 1 Verfottek 45. 1933 Osher		
3 Henry 9. Schiffler 3-20-1958	3 NELLIE FINGER 214189		
3 Henry 9. Schiffler 3-20-1958 4 Edna Schiffler 3-26-1966	1 4 Distar 4 ingu 3178		
* ************************************	in As & work Elgabeth Okely		
	in in a work Elyabeth & Kelif		

Mount Hope		Range S		
S. W. Toe	her ter Friendly Ame Dwne.	N.W. Rochester Friendly Home Owner		
2		2		
3		3		
4		4		
1 202		Lot No. 543		
		Range No. 9		
		n To city Remarks:		
	0/2	5/P7		
	PO N	JA32 70		
		TICK NARSH		
	70.00			
	SEE S98			
	- CE 51			
	PAGE			
*				
	Rocherter	Friendly Horse		
SCALE: 3 feet = 1 inch		PERPETUAL CONTRAC'I		
경에 보고 있는데 가는데 소프리아는 그 전에 보고 있습니다. 그런 그런데 이번 등에 사고 있는데 되었다고 있다면 되었다.				
S. E. Roche	exter Friendly stome Owner			
1				
2		3		
3		4		
4				

llount Hope Cemetery				Range
S. W. Quherter Frier	TUAL CONTRACT /		All O O	CONTRACT 54
	edly Stome	Owner	N. W. Rochester Fre	endly Home Owne
1			1	
2			2	
			3	
			4	
		-		
				Lot No. 545
				Range No. 9
				Range No.
		DONA	TED TO CITY	Remarks:
			6/22/47	
		60 1	HOT SELL	
		pen	elsolog elsolog wo sent bick mand th	
	Maria de E			
			500-599	
		see pag	es 598-599	
			i vi	
SCALE: 3 feet = 1 inch	ETUAL CONTRACT		PERPETUAL CO	ONTRACI
SCALE: 3 leet = 1 men		1	All E. Rochester Friend	10 0/
S. E. Rochester Free	rdly Home	Owner		lly Home Owner
		Sam Equity	1	
2			2	
3			3	
4		the second	4	

S. E. 14 Elmer H. Paradies Owner N. E. 14 Amelia E. Buttney owner

1 William Paradies 5-3-1938

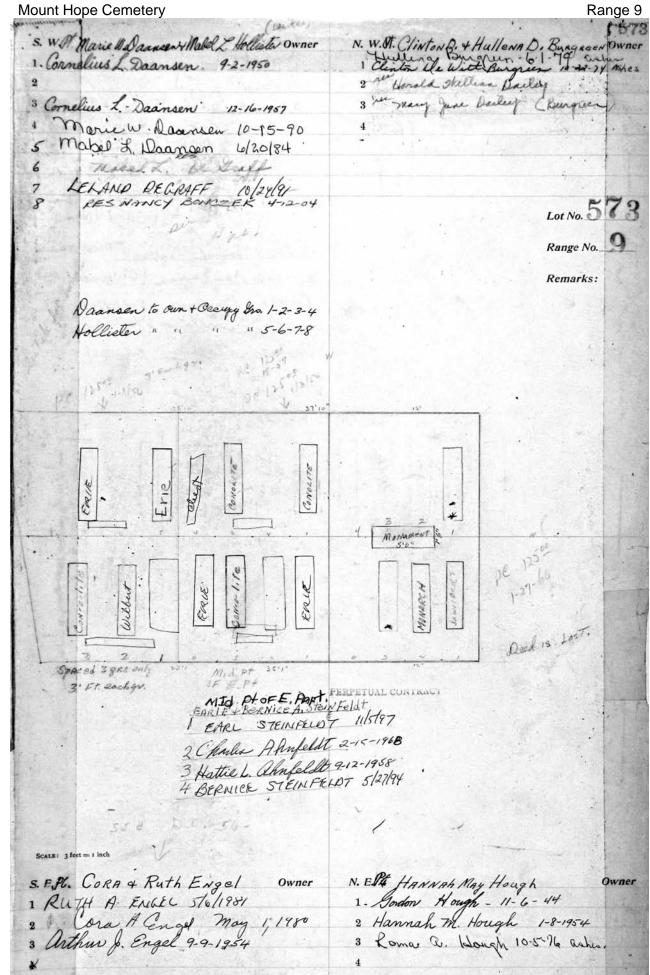
2 Caroline Paradies 5-3-1938

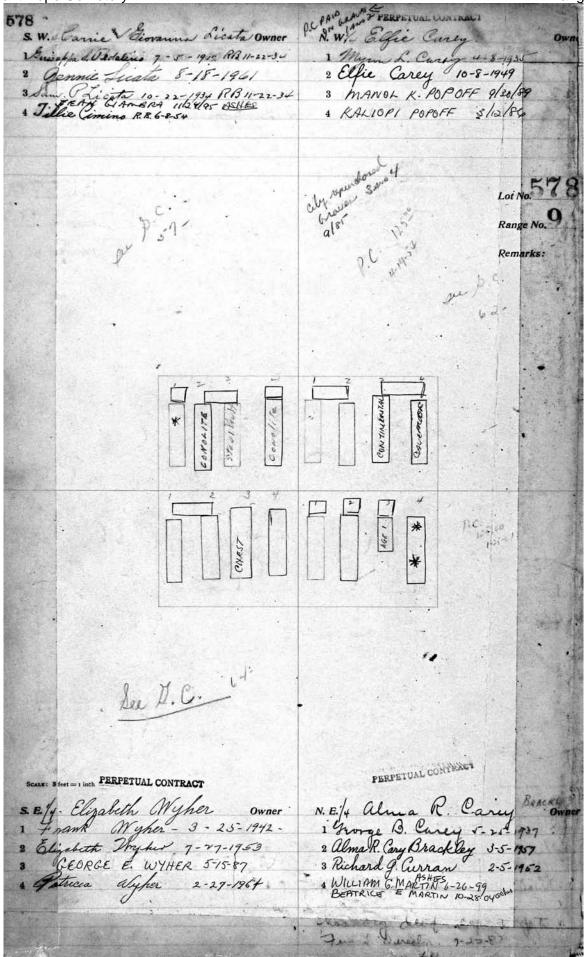
3 Elorge A. Paradies 10-23-1961

4 William A. Paradies 1-35-1967

4 Trederick G. Marchand 5-6-44

lount Hope Cemetery	Range
562 PERFETUAL CONTRACT	PERPETUAL CONTRACT
S. W. Pl. Edward U. + Pauline W. Ries Owner	N. Wot Mary L. Hoellrigh Owne
المناه	1 Mary Martha Hoellrigh 12-9-1955
2 Roland R. Welch 7-16-1958 ASHES	2 Edwin Hoellrigh SV. 12-2-1966
3 Emma Welch 8-14-1956	3 Mary L. Hoelligh 7-31-1968
1 Pauline A. Gir 3/5/76	4
5 Edward J. Ries 2-1-75	
	Mid PT. of W. Pt. George W. Gernandt Lot No. 562 Mid PT. of W. Pt. George W. Gernandt Lot No. 562 Mid PT. of W. Pt. George W. Gernandt Lot No. 562 Mid PT. of W. Pt. George W. Gernandt 12-3-42 Range No. 9 Ashes Remarks: Remarks:
	n
	4 , 150
	2/30/02
	المناسب المسي
	V
1878	N 19
WILBERT WILCOM	1. The state of
WILBER WILLS	
	*
5 5 4 9 04 4 2	4 3 2 1 4 3 2
2 2 2 2 1 1 2 2 2 1 1 2 2 2 2 1 2 2 2 2	Conolite Conolite Conolite Merer Acres
"Spaced & grs. only"	PERPETUAL CONTRACT
5 1964 W.	E.Pt. of Mid. Pt.
n de la companya de	Augusta YANKE
"K" 4.	1 albat C. Manke - 11-26-43
ONTRACT SIL	2 Augusta Ulanda 1-22-1959
SETURE S	2 Augusta Yanko 1-27-1959
Schwarmtown GRS. 1+2,725	* Margache M. Zumath 5-3-1925
Kleasen " " 3+4	4 * Freduit Zumeth 5-29-1965
	heles
SCALE: 3 feet = 1 inch	PERPETUAL CONTO
Gastave C. & Ella M. Schwarm.	PERPETUAL CONTRACT
	N. E. dellan Jennan Owne
	2 Mellan 11, Wessian 8-25-1169
	a semen reweatilk appliage
Regnoval In Helpsepulpe 6-11-1970	4 IN MATHER ELEVAN
212: Les Deveth 7-5-1967	72,
S.E.O. Gustave C. 4 Ella M. Schwarm. S.E.O. 4 EARI M. + Therese M. Kleasen Owner 1 Sustave C. Schwarm 11-5-1945 2 Ella M. Derleth 9-22-1967 3 Jacob 97. Gleason 3-9-1964 4 Earl Martin Kleason 4-29-1963 214 Ler Derleth 9-5-1967	0+11 001





© 2009 Mount Hope Cemetery. Published with permission.

4 Clara B. Tazzart 1-30-1969

lount Hope Cemete	PERPETRAL CONTRACTO	Range
& W. Archester Fr	iendly Ofome Owner	N. W. Respected Friendly Home Own
1		1
2		2
3		3
		4
A STATE OF THE STA		Lot No. 58
	ROMATED	Range No.
	(/33/2-	
	6/22/87	Remarks:
	PO NOT	5611
	PER DICK	
	PER BIGG	
		1
		4
	See pag	res: 598-599
YA SURE SERVICE		
SCALE: 3 feet = 1 inch	KPETUAL CONTRACT	PERFETUAL CONTRACT
8. E. Rochester Thier		All N. E. Pochester Friendly Home Owne
	Wiler Owner	
		2
		* 3
		4

lount Hope Ceme				411	Range
S. W.	•	Marin	Owner	N. W.	masonice Owne
1				1	
3				2	
4				4	
				•	
		7.50			
La Company			7	7.481.85172.814	Lot No. 585
Water Star					Range No. 9
					Remarks:
	1				
				Y	
			1.	o, b.	
			. P	101	
			210	, ,	
		105)10	ot map.	
		Mar	4	pe	
			.0.		
			500		
Scale: 3 feet = 1 inch					
S. E.			Owner	N. E.	Owne
1				1	
2				2	
3				3	

Mount Hope Cemetery			Range 9
586#// s. w:	mannin Owner	. All. N. W.	marmie & Owner
1		1	
2		2	
3 *		. 3	
4		4	
A. Constitution			Lot No.586
			Range No. 9
			Remarks:
		X 15.	
		n' . n'	
	V	, M	
	0,0		
	(0)11	pecial map.	
	105 6	No.	
	h. 3		
	ge ^c		
SCALE: 3 feet = 1 inch			
S. E.	Owner	N. E.	Owner
1		1	
2		2	
3		3	August of the Control
4		4	

9 Charles Alba Best 5-26-4969 18 HELLE BEST 4/26/85 18 Jumph Myers 10-13-1970 18 I History Daving Jumph Jump
Range No. 9 6 - Alacandor Elliatt, Th. 4-93-1968 Remarks: 7 8
6 - Alexandr Elliatt, In. 4-03-1968 Remarks: 8 8 8 8 8 8 8 8 8 8 8 8 8
Marie Saminor 1 S. D. T. S. C.
State State of State
Server Character of Server
Similar State of the state of t
Sur Pinar
SCALE: 8 feet = 1 inch S. E. Pt. Dewey M. Kennedy. Owner N. E. Pt. Dewey M. Kennedy Owner RES SPENCER KENNEDY
1 7 I NANCY J. KENNEDY 5-25-2004 ASHES FIRE 2 88 BARBIARA H. KENNEDY 3-18-2000 ASHES
3 98 JACK W. HENNEDY 9-26-1966
4 10 & Nebe Kennedy 12 3-5 11 Demey M. Kennedy 5-13-1963 6 * PRISCILLA KENNEDY 8-2005 12 Bonj 5. Kennedy 9-4-1951

Scale: 3 feet = 1 inch

S. E.P. H. H. M. P. Seavy + Allen Owner

N. F. K. Les G. & Jean Pfiff

1 Silas F. Seavy 4-4-1957

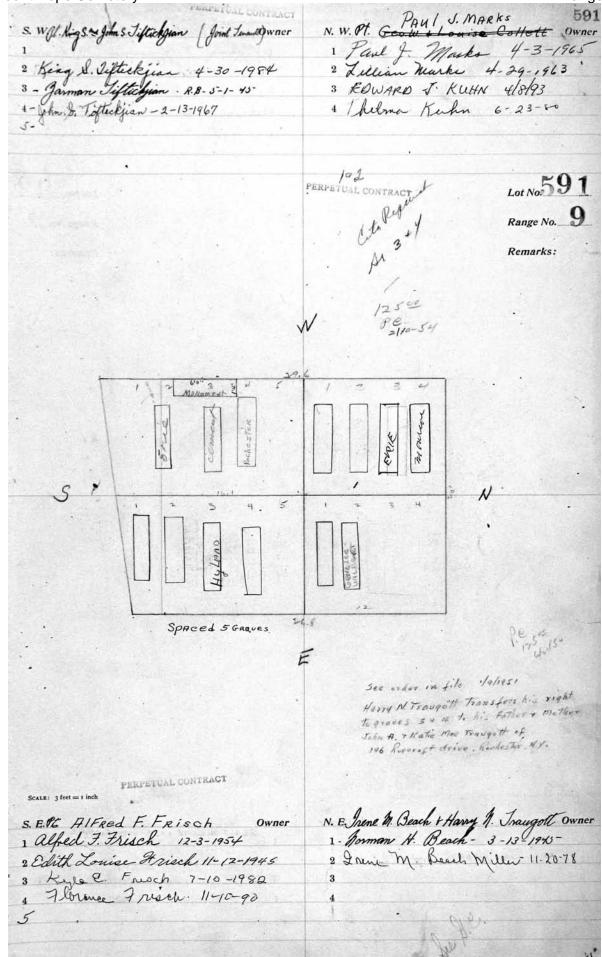
2 Beatric Slave 3-10-1962

3 Marie L. aller 11-05-1973

4 Silas Fullon Slowy 12-1-87

5 WAYNE. A. SEANY 6-7-2007

unt Hope Cemetery	Rar
S. W. A. + DeLaris Dayman & Janet E. Dayman Owner	N. W. Pt. Mary Waters + Mayare London Own
1 Waldimir Paniel 4-12-84 Haring	
2 John P. Onufryh 6-25-81	2 Earl W. waters 11-20-1948
3 SOTERIA ONLERYK 11-2-2005	3 Mary M. Wasters 4-6-1961
4 Walter B. Dayman Jr. 10-24-1949	4 Margaret Louden 5-18-1959
5 dloyd alvin Traylor 6-22-81	many Waters - 1 - 2 - 3 mangaret London # 4
6 Helen Trapler gan-5-1985	any was a south
city repundroses - lo	Lot No. 59
wehat ale	Range No. 9
13,5°	Range No.
CON # 1101	Remarks:
qub.	
250 P.C. 10/29/119	
1/16/51	
Spaced hear	
Spaced byes 55',	
. \ n \ n \ -	
\$ 3 7 4	
Mussert Monnech	
S 100 100 100 100 100 100 100 100 100 10	
4 5 4 4 5	
	§ □ − 1 10 mm
mortecullo	NETAL Willboat
* * *	Netth deep Willboat
	Po 8 3 9
65431	Mad.
30'	<u> </u>
8150 00 1-15-1947	
also Laborer	
V. nepula 3,41	, c.
Who requestions 314 5 als	per P. 64-
	P
PERPETUAL CONTRACT The . (4 % orly	TAMAPERE STATE STATES
SCALE: 8 feet = 1 inch	
S. E. Pt. Winnifred Pease (ZONNEVYLLE) Owner	N. E. Pt. Hatherine a. Scheiblauer own
1 John W. Peace 10-30-1946	1 - Wendelin Scheiffauer R.B. 2-17-43
1 John W. Peace Property Peace Sommance 9-11-87 2 Windred P. Connevy 2 3/10/85	2 Katherine Scheiblauer 10-20-1951
3 ILKO BASKO 5/11/99	3 Anthony Schaiblan 11-18-1962
4 Mo. Ecko Ensto	
5 Valentyn Fedisny 9-19-63	
6 Zona Ridising 79188	
3 ILKO BASKO 5/11/99	3 Anthony Schaillaur 11-18-196



ount Hope Cemetery		111	Range
S. W.	Musacie Owner	A //. N. W.	Marine Ow
1		1	
2		2	
3		3	
4		4	
			~ ^ /
			Lot No. 594
			0
			Range No. 9
			Remarks:
		7	
		1	
		o. May	
		10	
	41	heci	
	Masonic see	61	
	Ma el		
	90		
		3	
SCALE: 8 feet = 1 inch			The Control of the Co
S. <i>E</i> .	Owner	N. E.	Оwл
		1	
2		2	
3		3	
4		4	

Mount Hope Cemetery				59'
S. W.	Owner	N. W.		Owner
1		1		
2		. 2		
3		3		
4		4		
				Lot No.
				Range No
CONTRACTOR OF STREET				Remarks:
			The state of the s	
Scale: 3 feet = 1 inch				
S. E.	Owner	N. E.		Owner
1		1		
2		2		
3		3		
		4		

598 S. W. Owner N. W. 1 2 2	Own
2	A STATE OF THE PARTY OF THE PAR
3	
4	
ROCHESTER FRIENDLY HOME All Heads West Remai	•
Range	No.
ROCHESTER FRIENDLY HOME All Heads West Remai	-ke-
ATT TIENES WEST	AS.
584 W 545	
	4
GENTS W. POND Julia E. Eddy In. L. 1931 Mayia C. 1932 Mislingbuyy Mislingbuyy Mislingbuyy Mislingbuyy Mislingbuyy Mislingbuyy Mislingbuy Mi	П
ACTOR OF STELLY THEN TO THE TOWN TOWN THEN TOWN TOWN THEN TOWN TOWN THEN	Anna Reports
ANDE STATE OF STATE O	Jun R
元 [[] [] [] [] [] [] [] [] []	a l
2 × 10 10 10 31 10 33 34 35 34 37 38 39	40
TORENCE BROWER TOPENS TOPENS TO THE HAGENS TO THE TOPENS T	Garrie Ida
######################################	zen g
There of the state	300
49 50 51 52 53 54 58 50 57 58 59 60 61 62 62	64
MARTHA GIRARD MARTHA GIRARD MARTHA GIRARD 2-17-1953 2-17-1953 MARTHA GIRARD MARTHA GOLF MARTHA MARTHA GOLF MARTHA GOLF MARTHA GOLF MARTHA GOLF MARTHA GOLF MARTHA MARTHA MARTHA GOLF MARTHA	25
MARTIN GIRAN MARTIN GIRAN 10-4. 1950 10-4. 1955 2-7-1951 MARTIN GIRAN 10-4. 1955 MARTIN E WARNER 12-9-1955 12-9-1955 12-9-1955 12-9-1955 12-9-1956 12-9-1956 12-9-1956 12-9-1956 12-9-1956 12-9-1956 12-9-1956 12-9-1956 12-9-1956	SEESAN A.C. HILL 11-25-1958
E S E S E S E S E S E S E S E S E S E S	Same
73 75 76 70 70 70 70 70 70 70 70 70 70 70 70 70	F
	7.0-
TEDITO GARY LEDITO GARY SECRETARION TELENCH APPLES AS LESA WHITE THE MAN MYSES THE MAN MYS	
TECHER AMINA WHITS SEALOR AND SEALORS AS HES SEALORS SEALORS SEALORS AS HES SEALORS SE	
Emmi Caim, Pert Aging Marian Caim, Pert Aging Marian Caim, Caim, Marian Aging Aging Aging Aging Caim, Marian Myers Aging Caim, Myers Aging Caim, Myers Aging Caim, Myers Caim,	
	TH
583 5.46	
SCALE: 8 feet = 1 inch	
S. E. Owner N. E.	Оwпел
2	
3 4	TIGUES IS

lount F	lope (Cemet	tery	72-11-							9m			F	Range 59
s. w.						Ow	ner	N. V	v.						Own
1 2					17 11. No 11.		180	1	Maria.						
3								3							
								4							
			027												
							-			-					
							-		K Z M			•			
									X 3 "				Lo	t No	
	TAX ICO							10/2	fort.				Ra	nge No.	
	BALL A							E.M. Was	4		PERPE	TOTAL C	ONLIRE	marks:	
							1		100		THE P	499	VO LA TE	4	
100	18			74		~3	V	_							_
	·*	19	70	[1	24								
Margaret Still	S to s	Addie H. Bolden 9-20-1927	Mary a. Thompson	Chas-Lushman 11-21-1934	MARCARET. 425-39	JANE. BROWN 10-14-39	ler 139	1		5	1/2		72		
savet	Fourte Myers	4.e H.	7 A.Th	S-CUS)	REDIT	VE. B.	Mary Miller	3		4	1				
24	3-	Hal	May	Ny S	WE A	3	ξ	-		•	1				
			77.7	45	11/2	117	H8	1	3 4	3	4				
41	HV	μ ³	44 9		1 mm F	47				4					
Barth. 1.30.47	Principality Section 19	12	40 8	WAN.	MARSCLLAYMAN	SARA den HOLLANDER	RUTH JEFFERSON 9-14-1949								
AL TA	1	JOHN S. HILL 12-31-1953	VACANT See Letter on	600. M. LAYMAN 10-15-1948	170	4 den 5-19	H JEFF								
140	E .	100	VACANT See Let	10-	MRS	SAR	Per 1								
65	66	67	68	69	70	21	72						W		
				_	SAN.		1					対象	N-		
1960	HEA 960	KIN	*800T	4 27	We L	HILL 162	1963								
EAURA HEMLETT 1-27-1960	MRY M. SHE	A MAIN	MARY SPROUT	PALMATERA 10-16-1962	BARBARA MACLEAN	13-15-1962	MA W.	5 7 8						3	
2	1/40	ELL	MA	7056 PALM 10-1	BARB	13-	EN					-	1		
59	PA.		9.2	B.V.	94		96		7-1		97.			11000	
												3 1			
-1		mr i	F TAR									*			
			5.	93					7.5		00				
SCALE: 3 fe	et = 1 inch									-	אד כחמו	(), (1	4.7		
. E.	,					Own	ier	N. E.							Owne
							70-30	1							
	1.0			6.4				2		1				1	10
								3 4							

Mount Hope Cemetery			Range 9
600 s. w.	Owner	N. W.	Оwпег
1		1	
2		2	
3		3	
•		4	
			Lot No.
			Range No.
			Remarks:
Scale: 8 feet = 1 inch			
S. E.	Owner	N. E.	Owner
1		1	(Residence of the Control of the Con
3		2 3	
4		4	