Church/Organization: Riverside Cemetery

2650 Lake Avenue Rochester, NY 14612

Years of Operation: 1892- present

Volume Title: Section I-5, Lots 1-118 and single graves

Film/Scan Location: Riverside Cemetery

2650 Lake Avenue Rochester, NY 14612

(585) 428-7775

http://www.cityofrochester.gov/Riverside/

Dates Imaged: June 2013 – September 2013

Number of pages: 128

Notes: Riverside and Mount Hope Cemetery indexes, searchable by

name, can be found on the University of Rochester website at http://rbscp.lib.rochester.edu/mthope/search. We recommend you

use this tool to facilitate your search.

Except for blank pages that were not photographed or scanned, the images represent Riverside Cemetery records as they appear in their original form and order. Note: not all records follow

logical, chronological or alphabetical order.

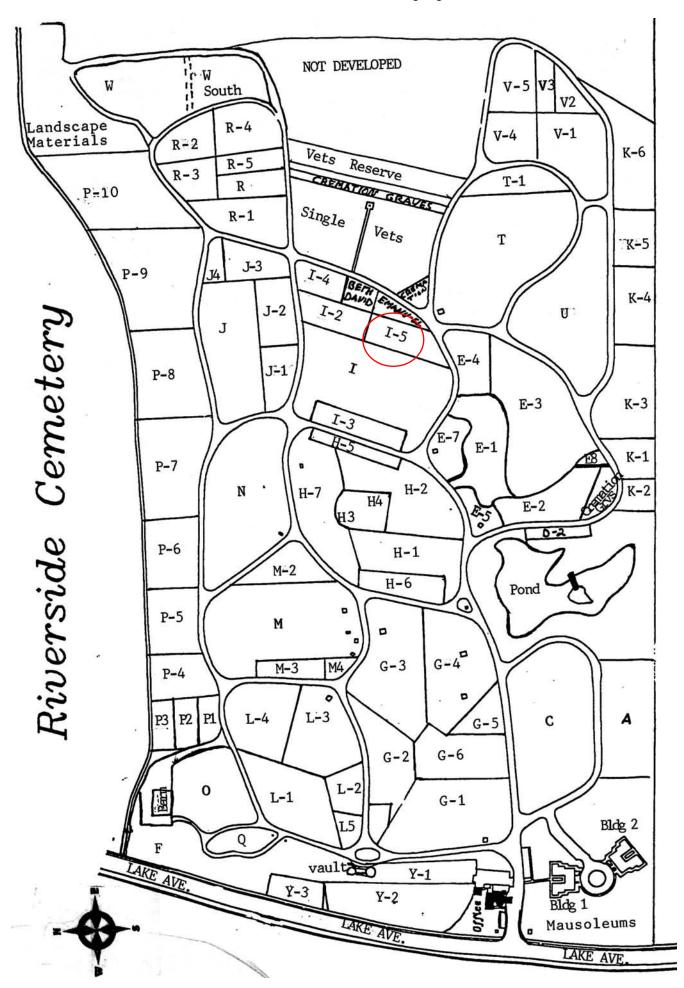
Plot records for Section I-5 include plot #, name of plot owners, and map of burials in the plot with the names of those buried.

Section maps added.

Digitally photographed or scanned from original documents by:

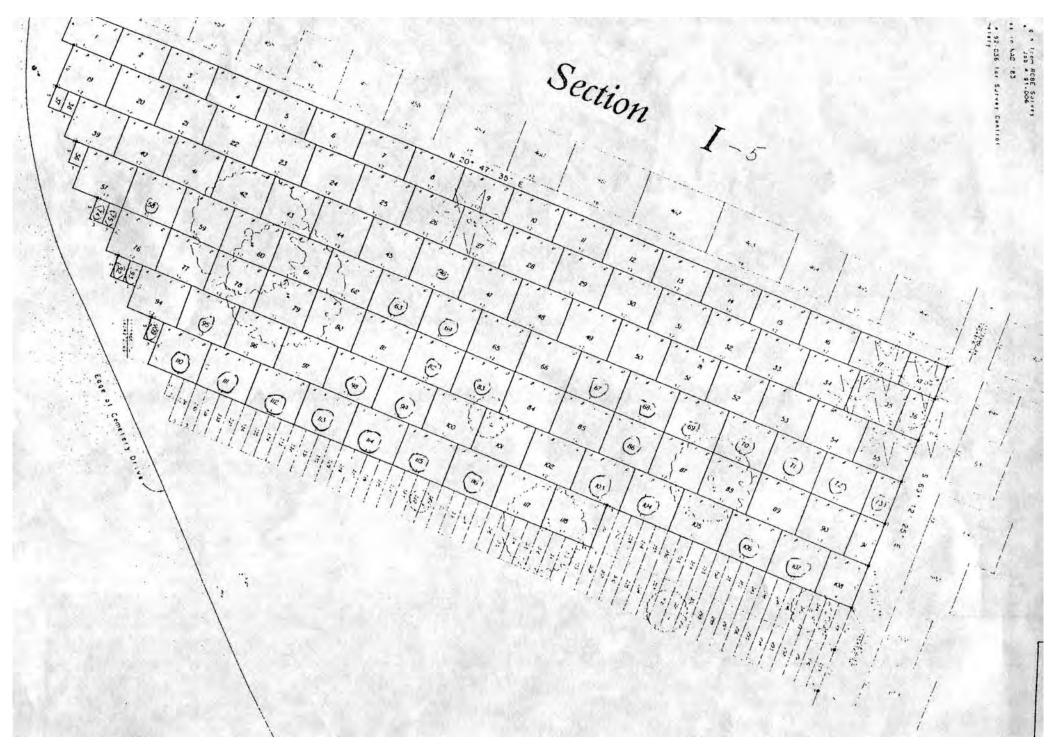
The Rochester Genealogical Society, Inc. Church Records Preservation Committee


Bob Coomber Russ Green Eila Harkonen-Hart Roscoe Hastings Kathryn Heintz Linda Koehler Larry Lavery Larry Naukam Sharon Perkins Jim Hendrickson

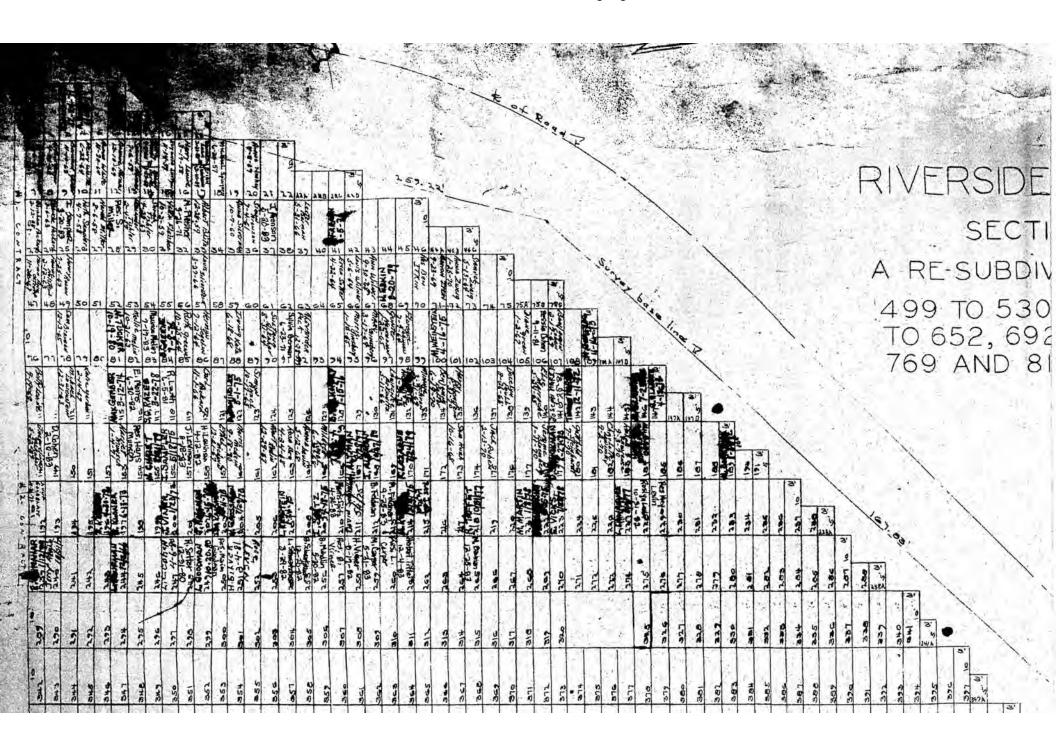


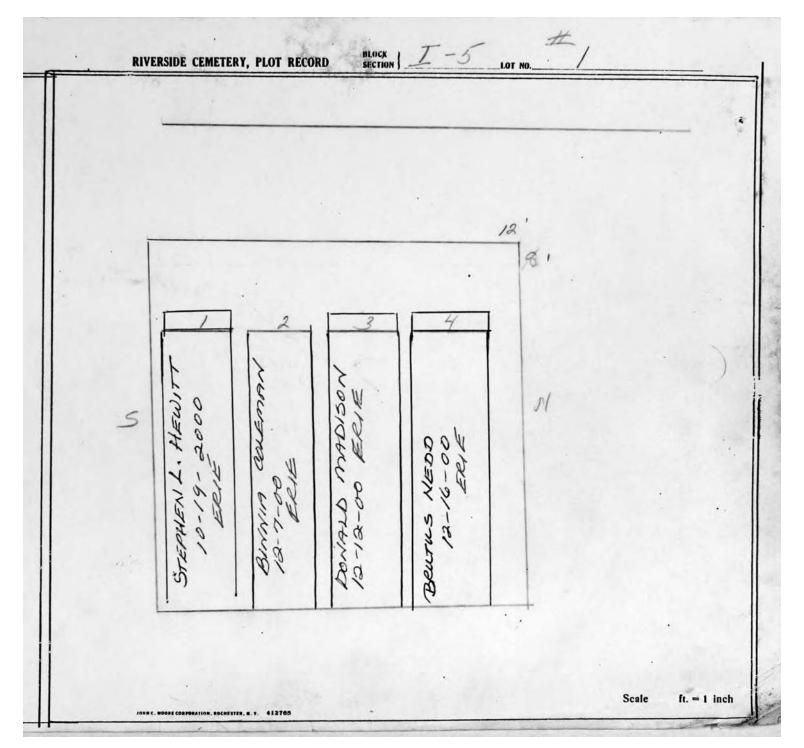
© 2013 Riverside Cemetery Published with permission.



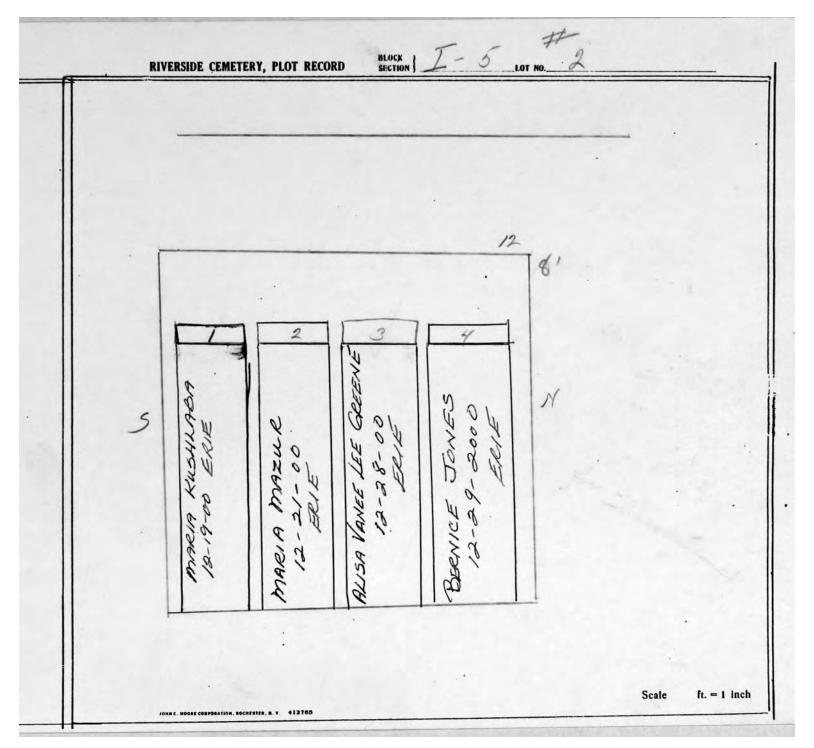






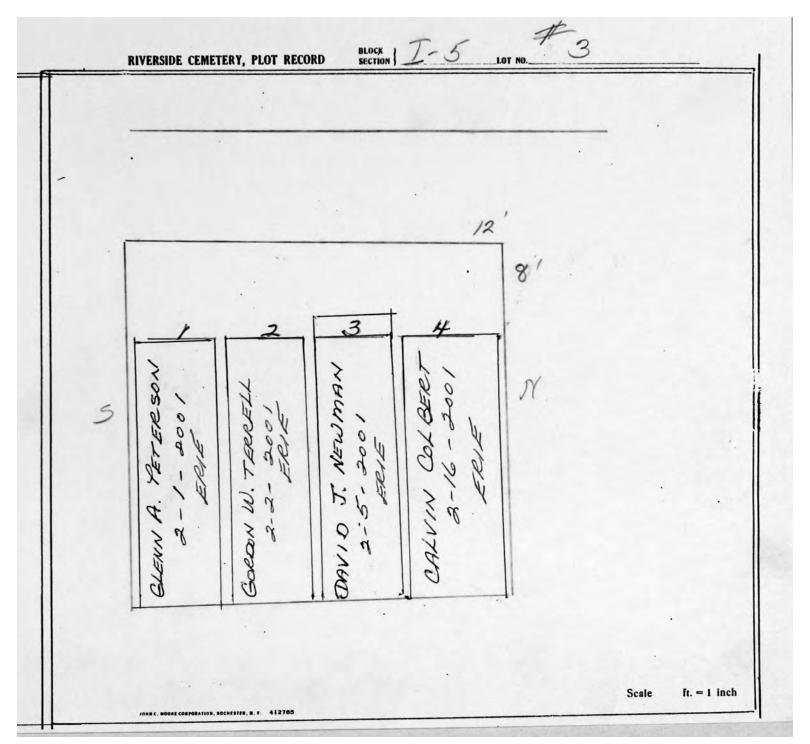


 $\hbox{@\,}2013$  Riverside Cemetery Published with permission.

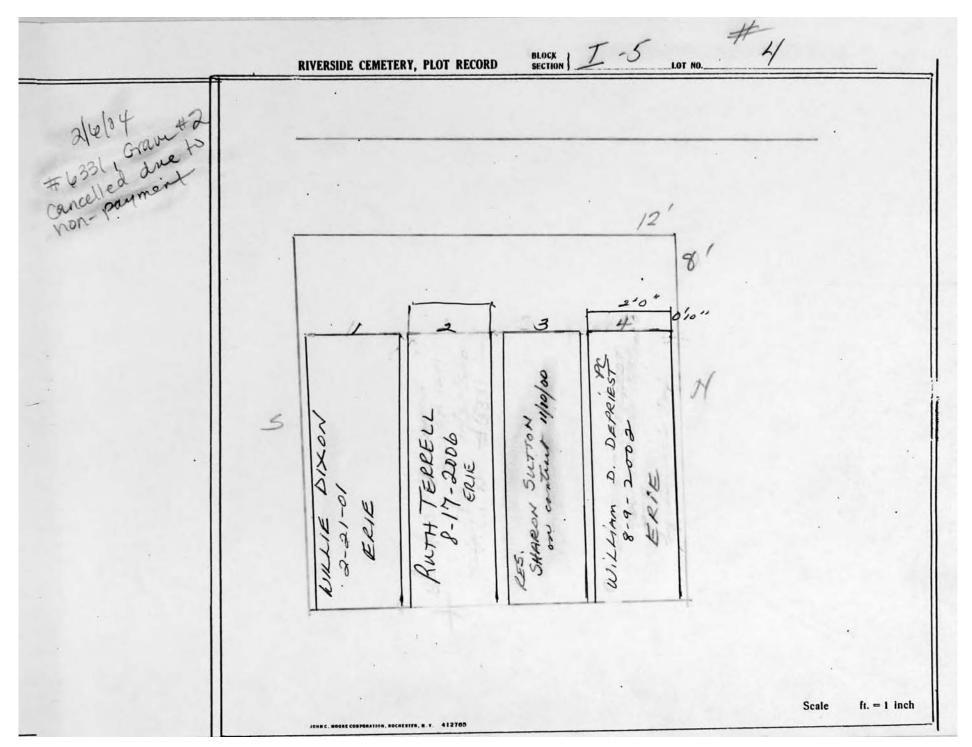


© 2013 Riverside Cemetery Published with permission.

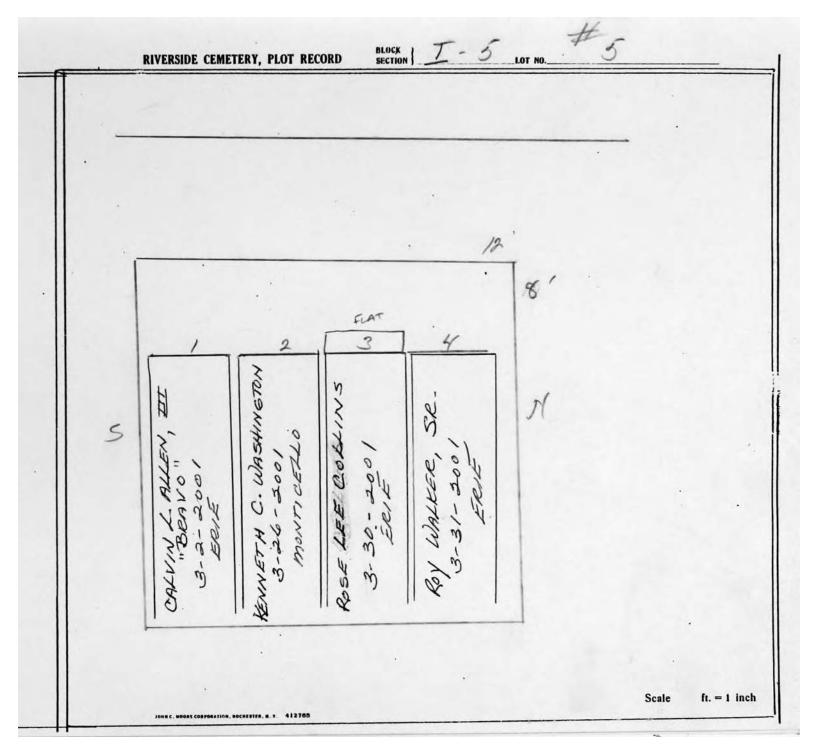
Section I-5, Lots 1-118 and single graves



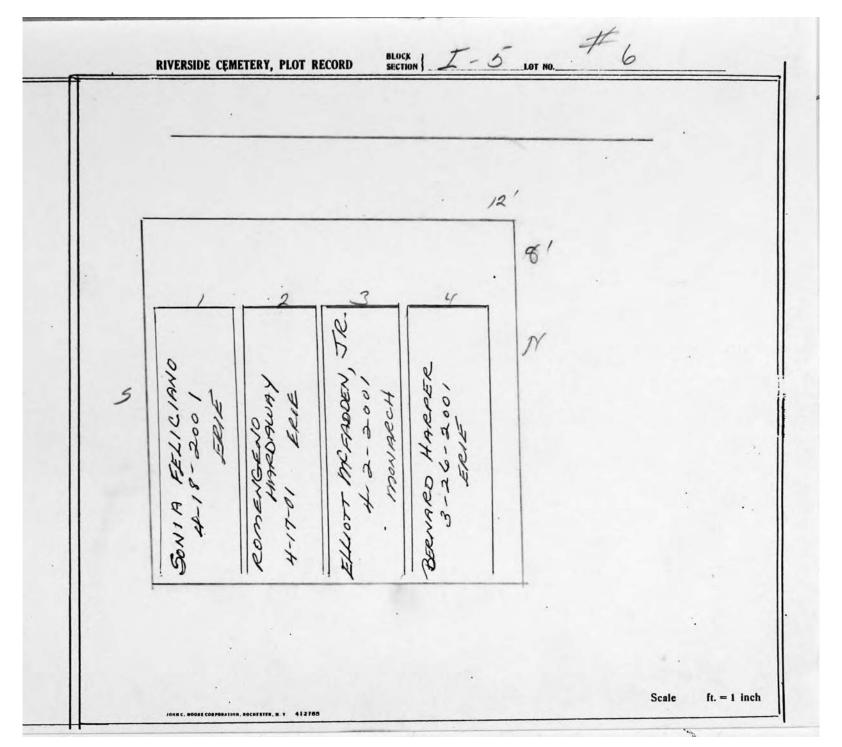
 $\hbox{@\,}2013$  Riverside Cemetery Published with permission.



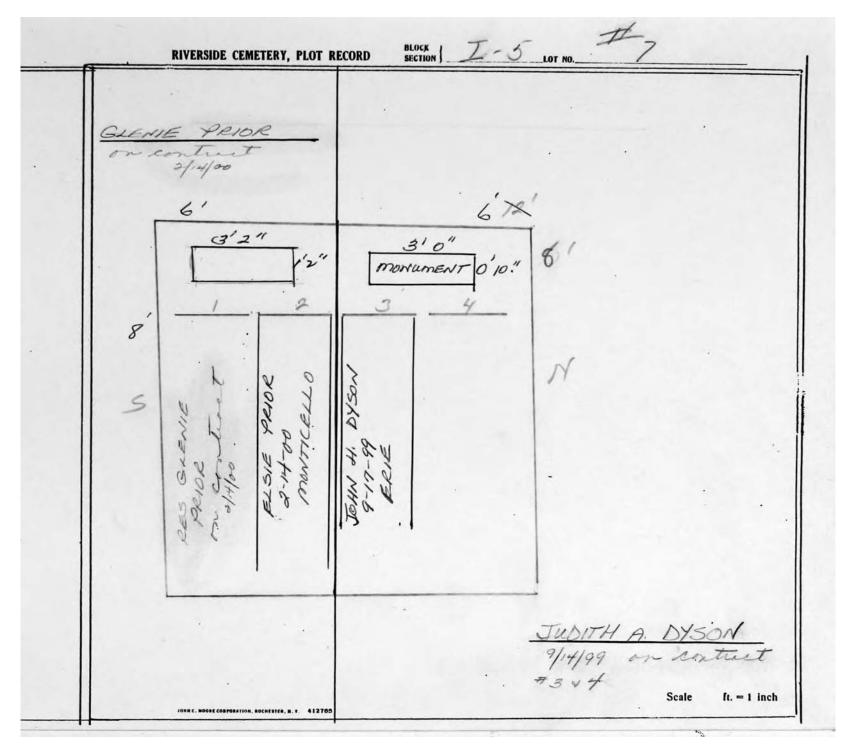
© 2013 Riverside Cemetery Published with permission.



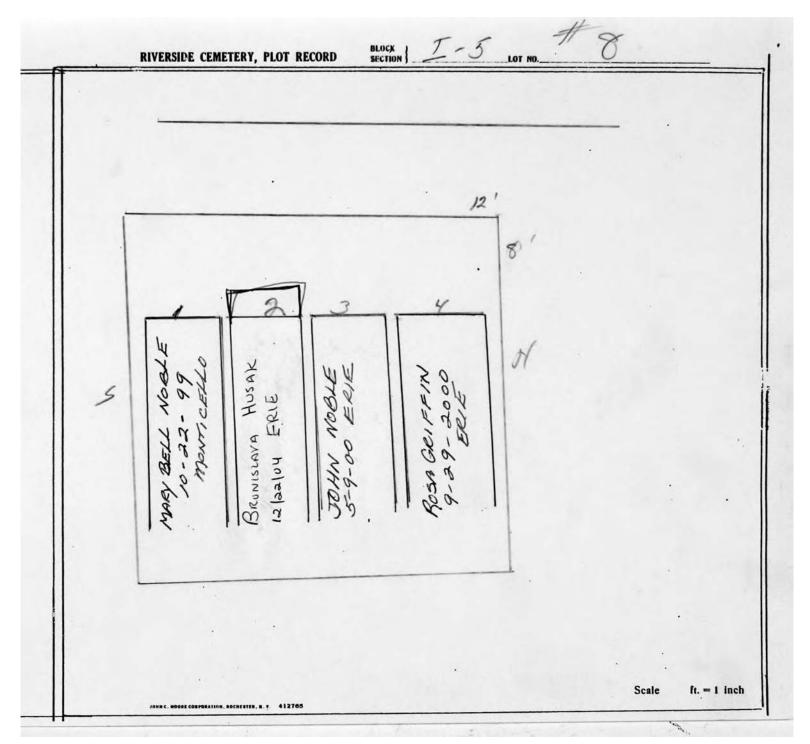
© 2013 Riverside Cemetery Published with permission.



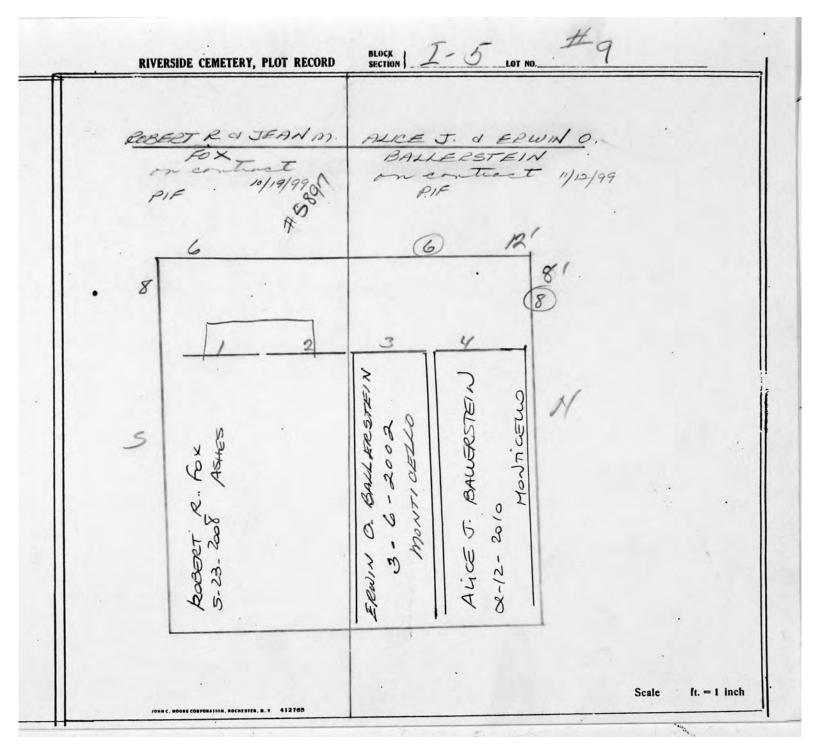
© 2013 Riverside Cemetery Published with permission.



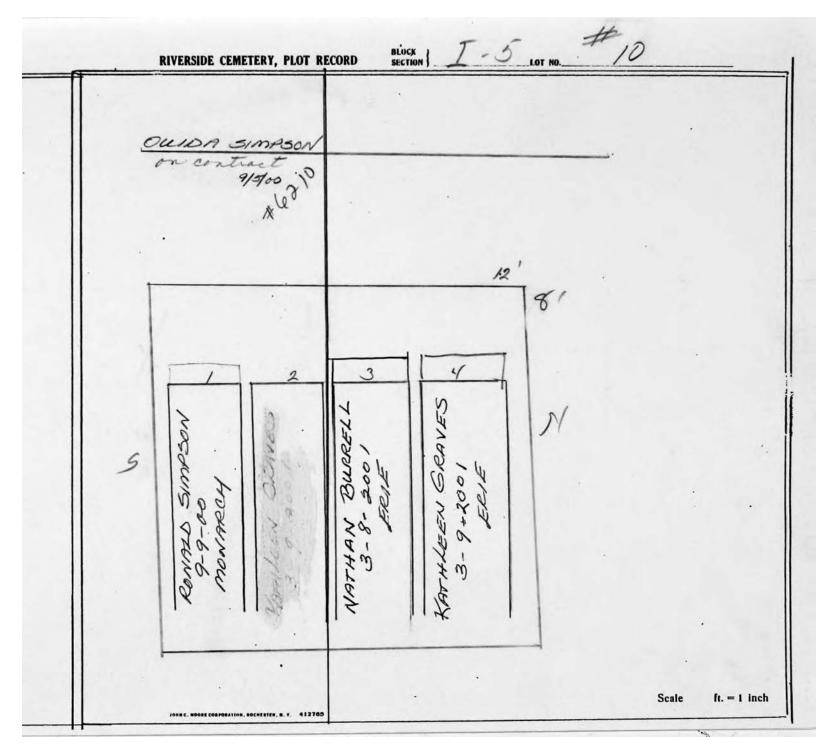
© 2013 Riverside Cemetery Published with permission.



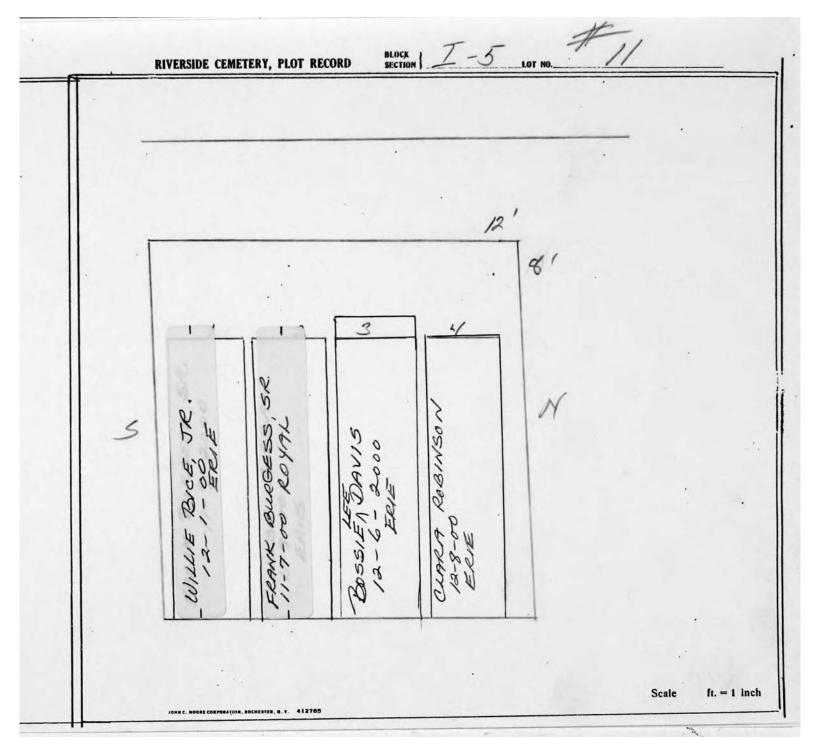
© 2013 Riverside Cemetery Published with permission.



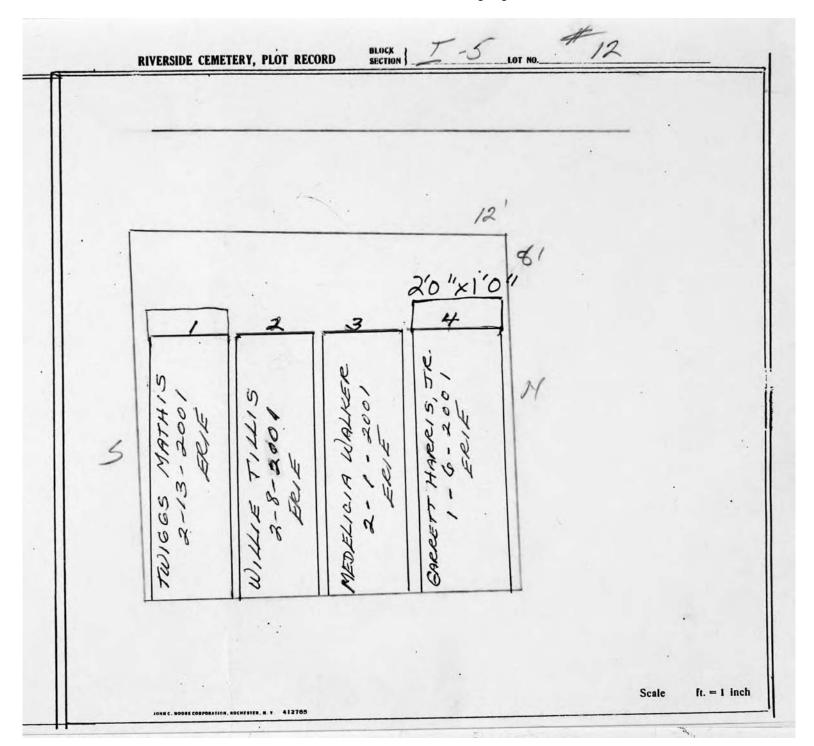
© 2013 Riverside Cemetery Published with permission.



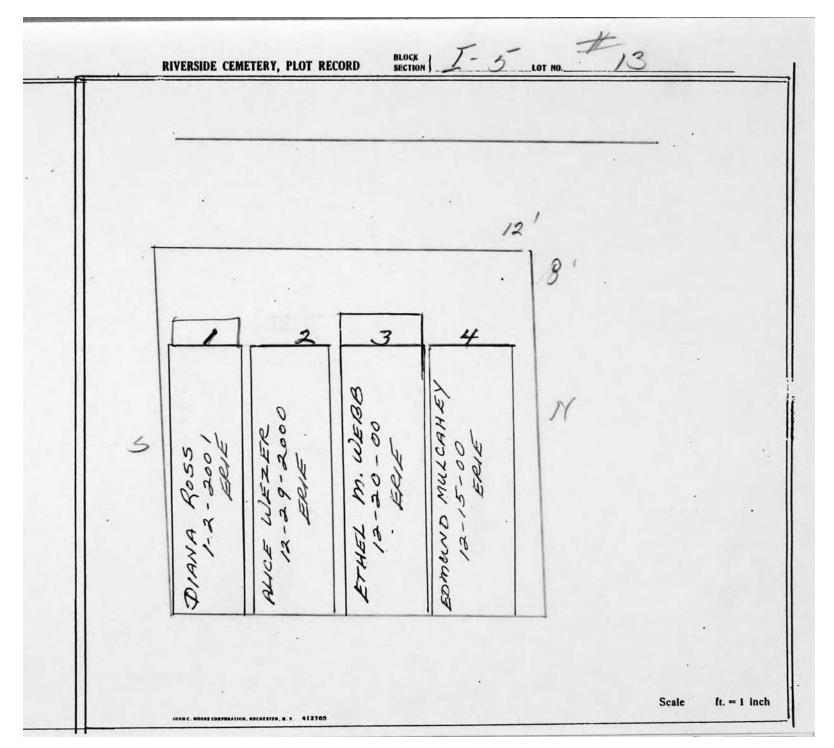
© 2013 Riverside Cemetery Published with permission.



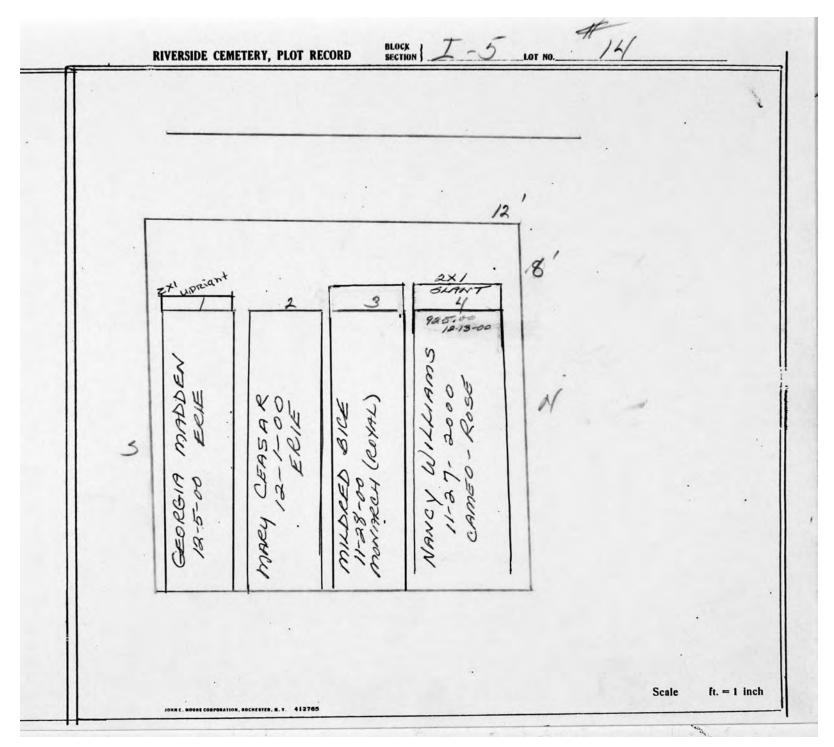
© 2013 Riverside Cemetery Published with permission.



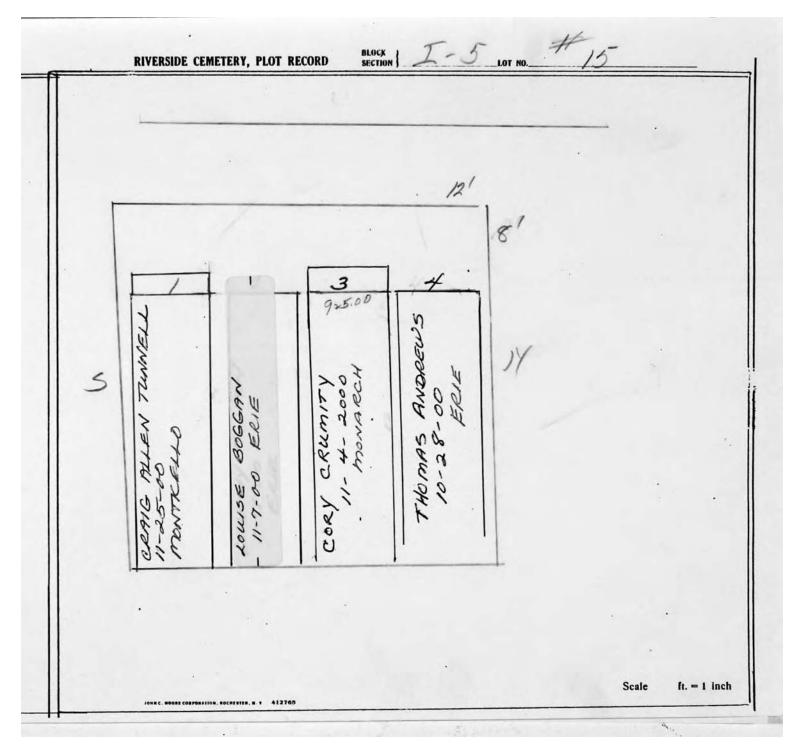
 $\hbox{@\,}2013$  Riverside Cemetery Published with permission.



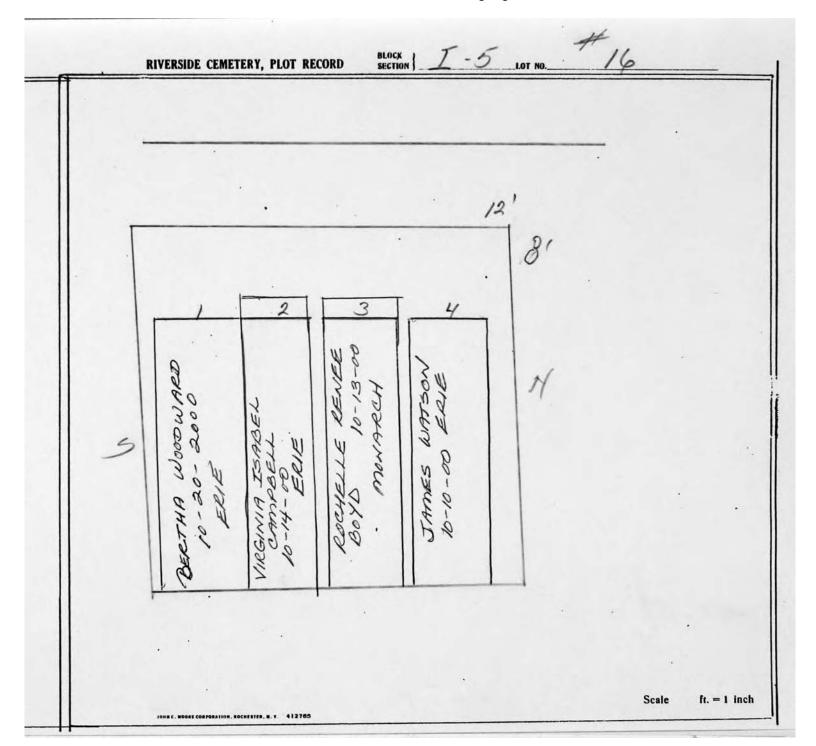
© 2013 Riverside Cemetery Published with permission.



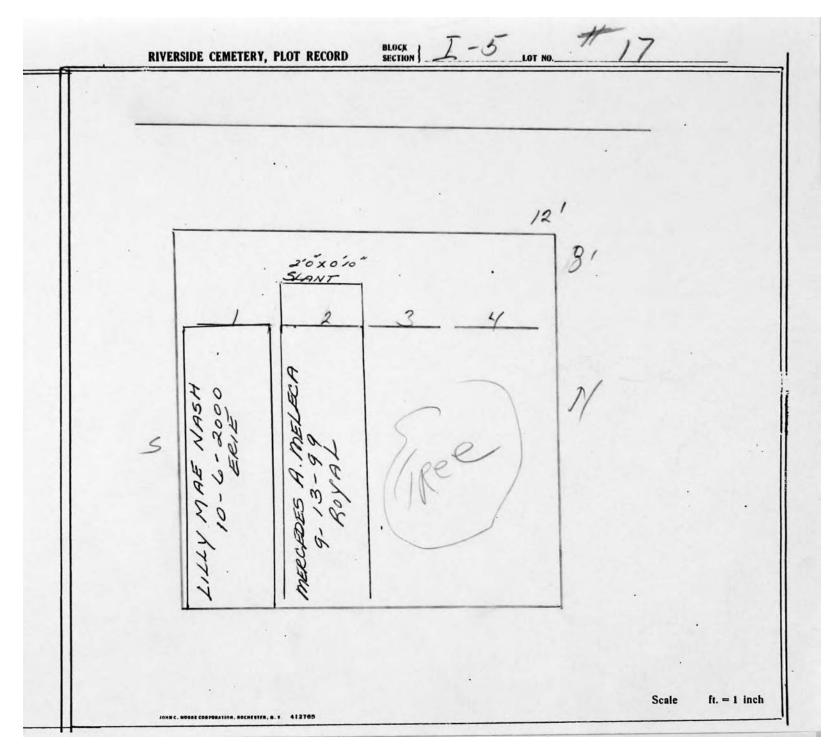
 $\hbox{@\,}2013$  Riverside Cemetery Published with permission.



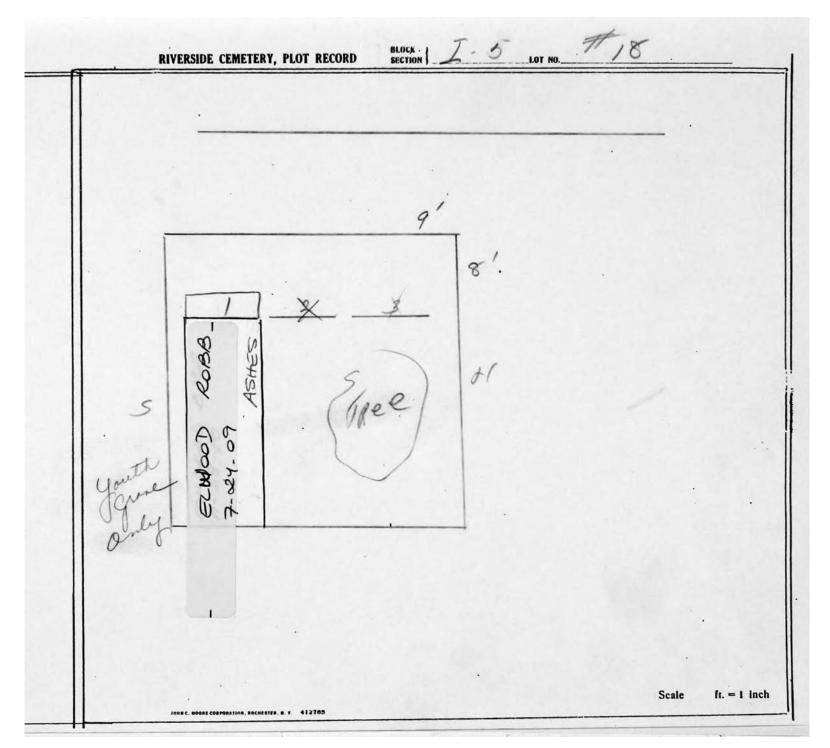
 $\hbox{@\,}2013$  Riverside Cemetery Published with permission.



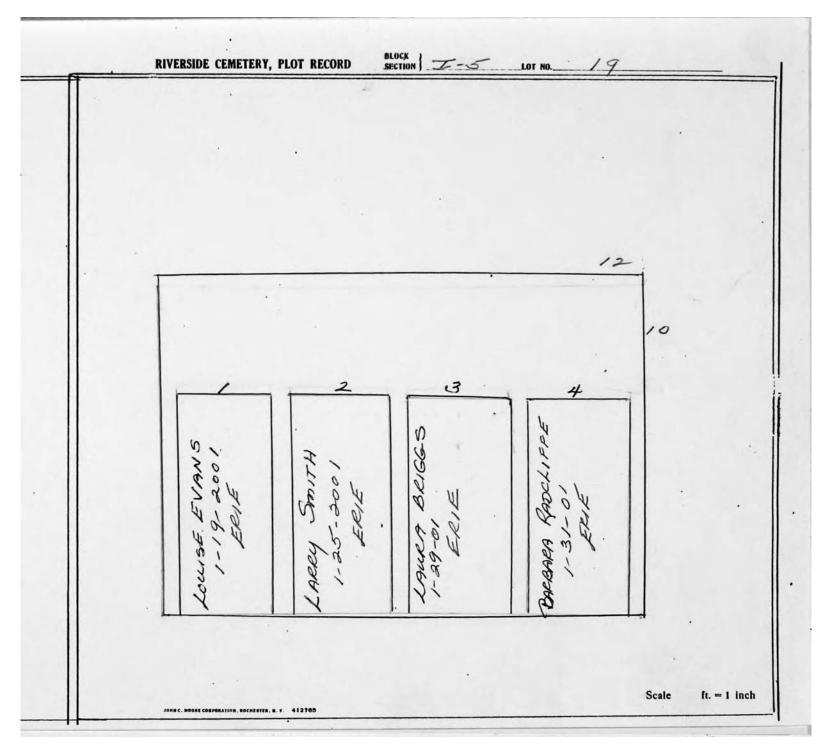
© 2013 Riverside Cemetery Published with permission.



© 2013 Riverside Cemetery Published with permission.

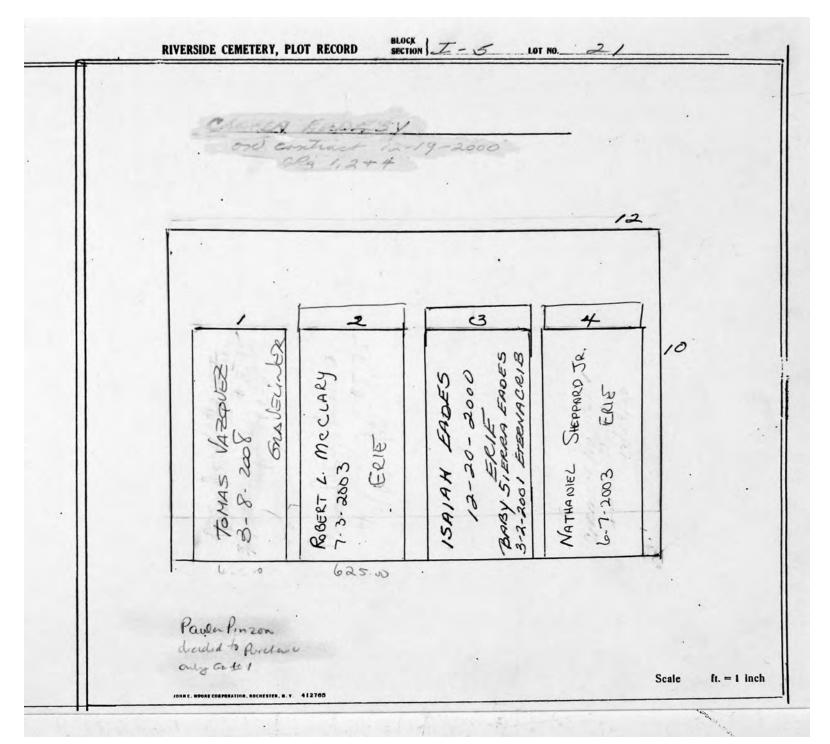


© 2013 Riverside Cemetery Published with permission.

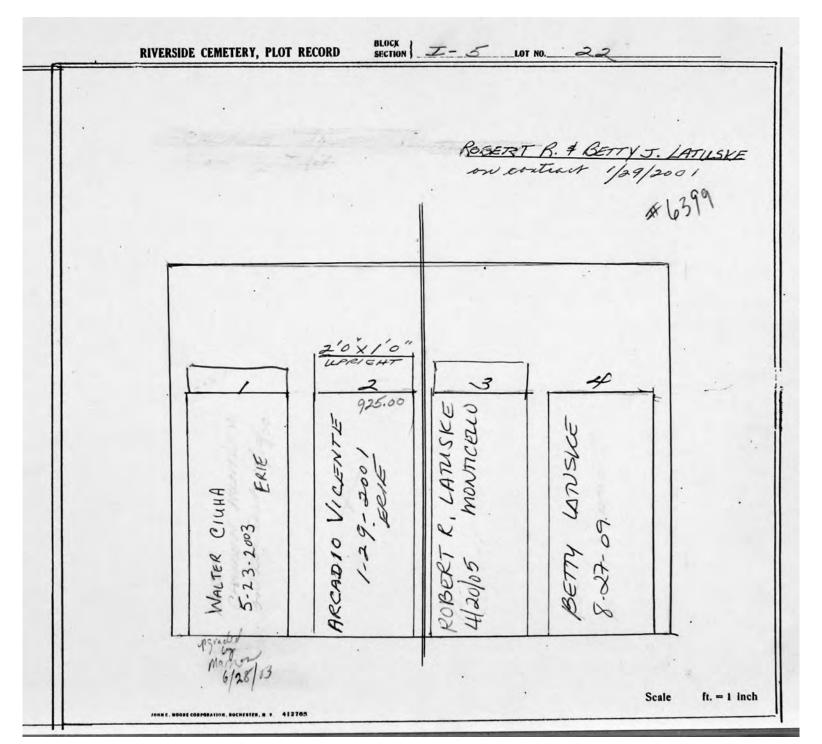


© 2013 Riverside Cemetery Published with permission.

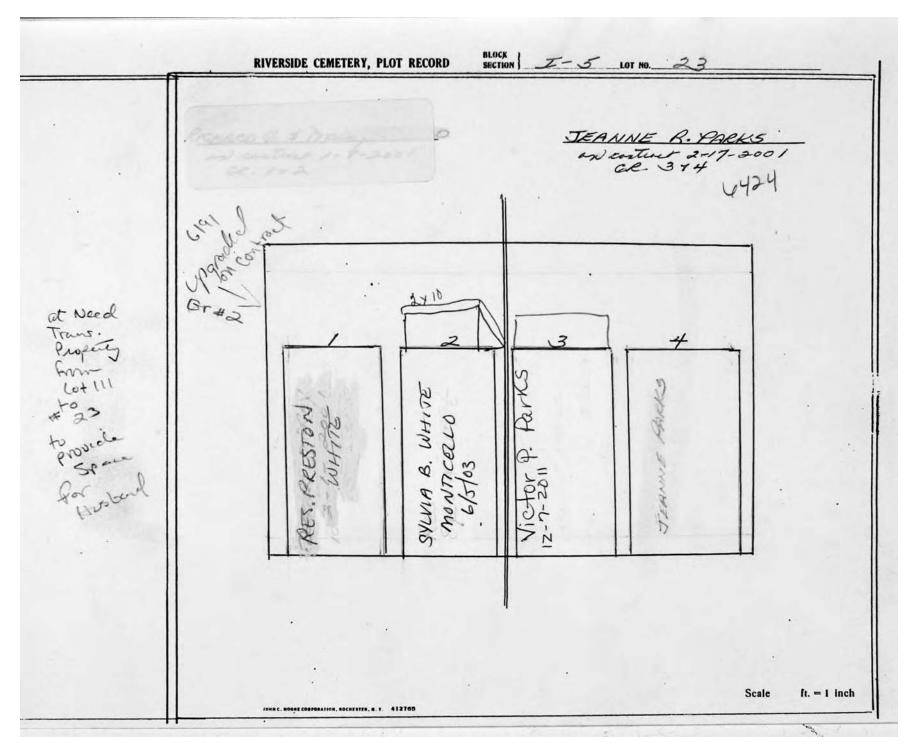
| DANIEL L | 1 and 2              |  | FRANK J. & ANNAM. DIEHL  ON contract 1-24-2001  GRS 3 and 4  6395 |      |  |
|----------|----------------------|--|---|------|--|
|          | <i>U?</i>            |  |   | 6575 |  |
|          | (B.)                 |  |   |      |  |
|          |                      | 2 3  | 4   |      |  |
|          | 1. 3-16-11<br>Salute | 12 /00 /20 /20 /20 /20 /20 /20 /20 /20 /2  | what .  |      |  |
|          |                      | The State of the S | 7. Die  |      |  |
|          | DANTELSHORT          | 1 1 6  | 5.<br>1000 100 to co  |      |  |
|          | A"                   | 2 1 2 2 2 2  | 54  |      |  |
|          |                      |  |   |      |  |



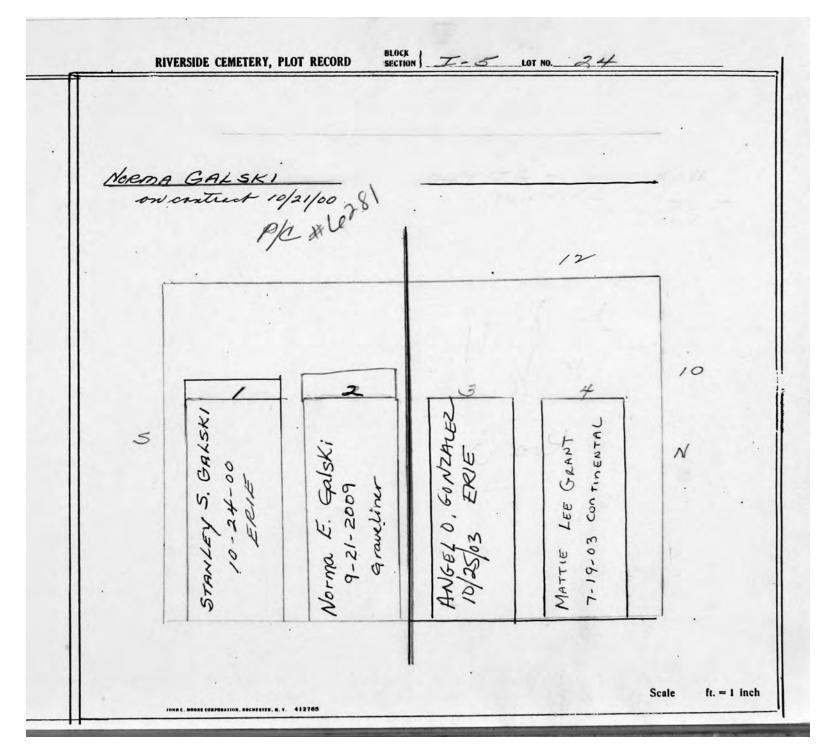
© 2013 Riverside Cemetery Published with permission.



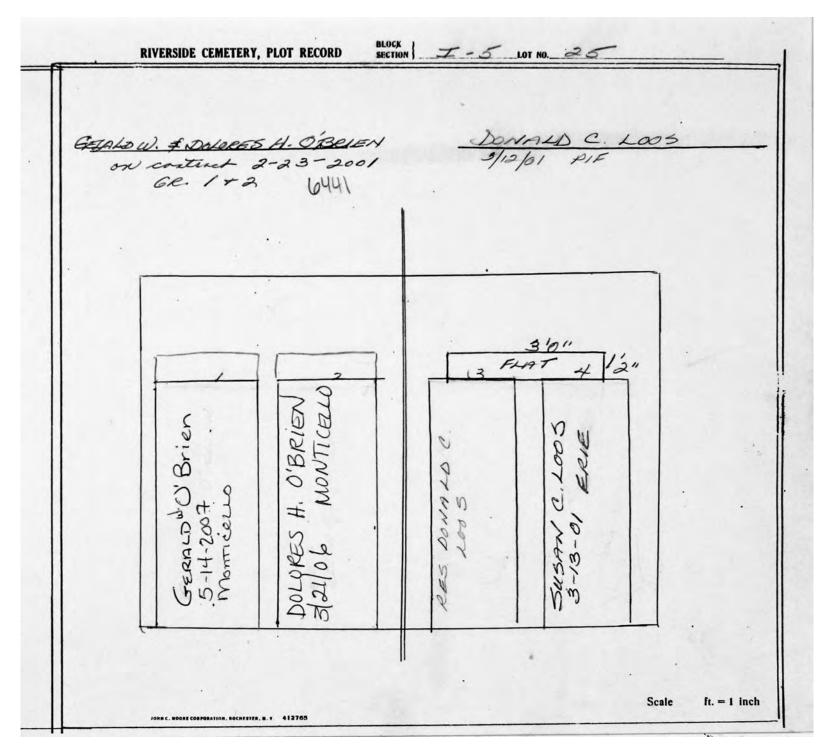
© 2013 Riverside Cemetery Published with permission.



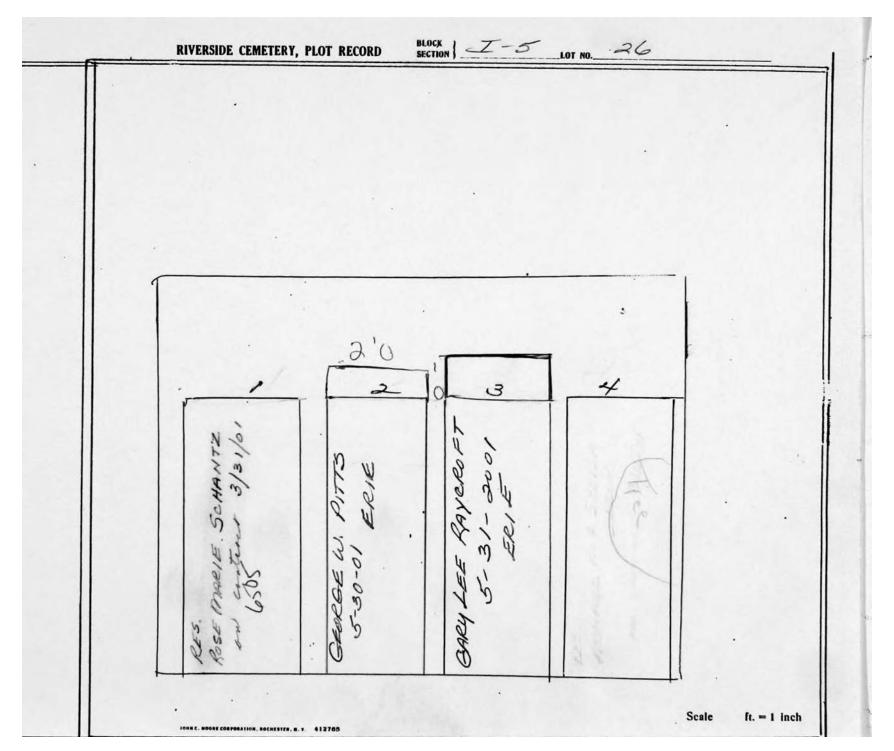
© 2013 Riverside Cemetery Published with permission.




© 2013 Riverside Cemetery Published with permission.



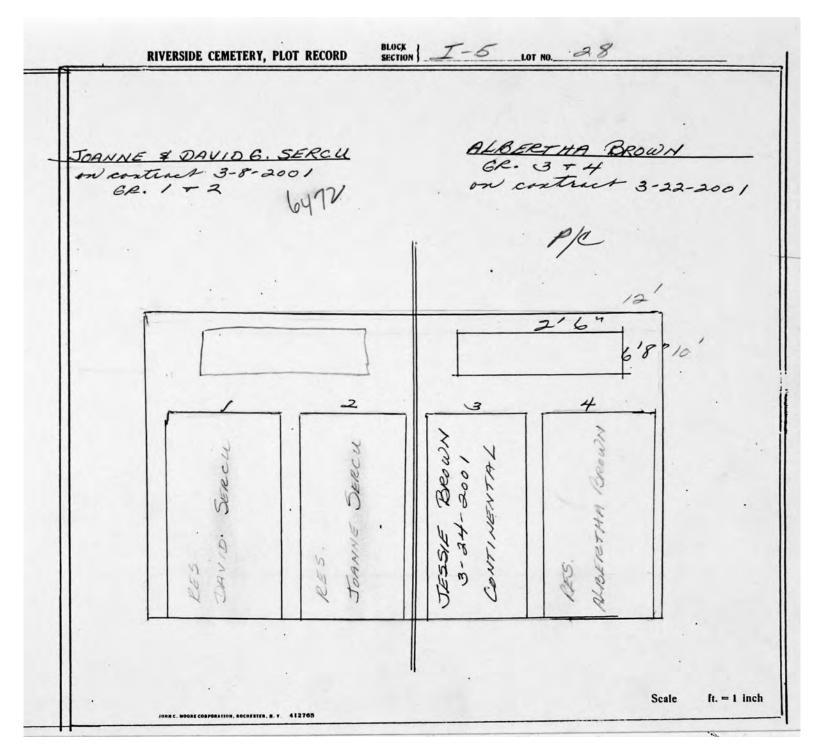
© 2013 Riverside Cemetery Published with permission.



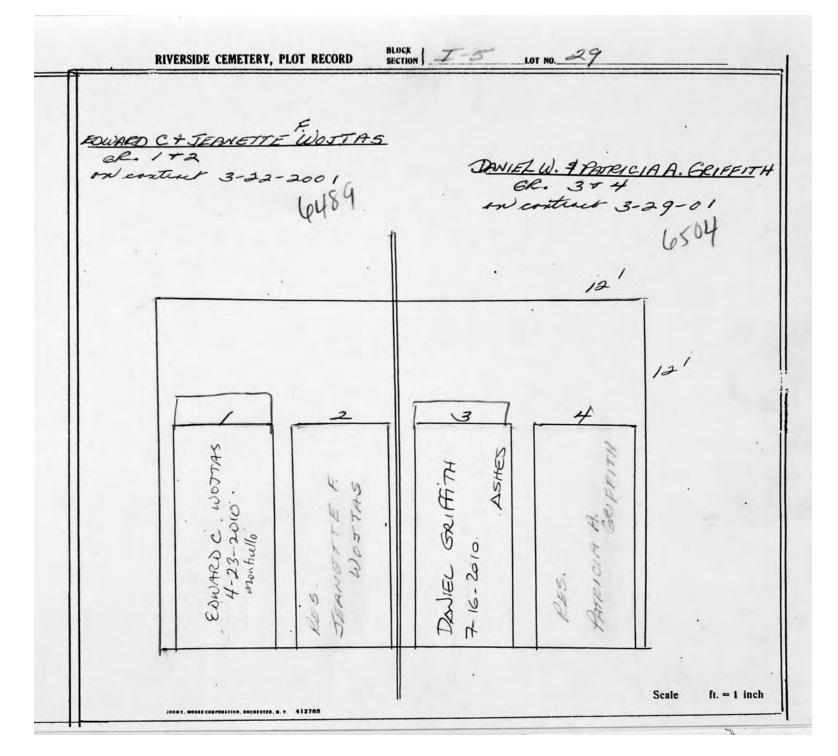
© 2013 Riverside Cemetery Published with permission.



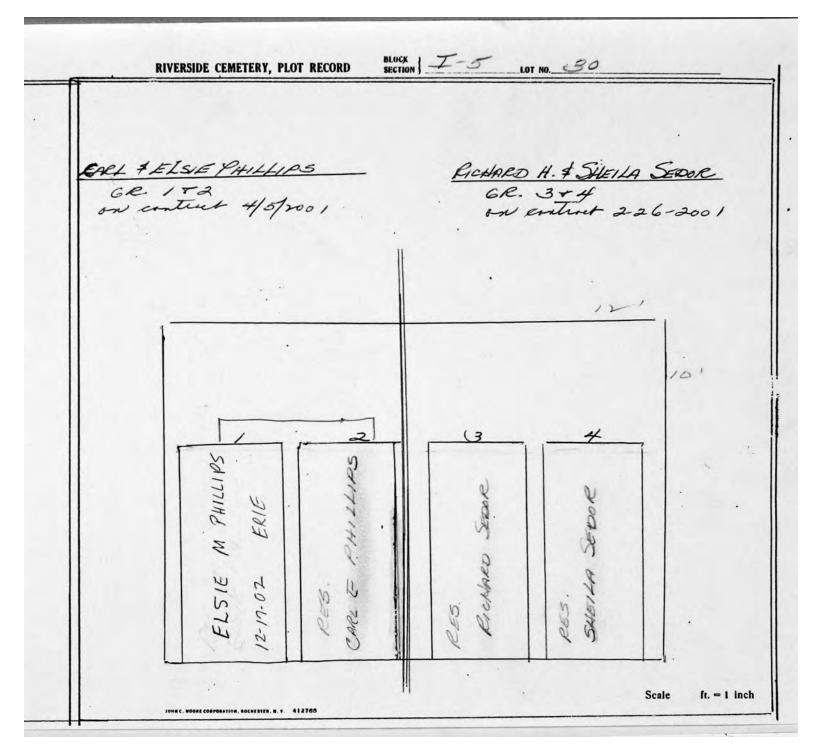
© 2013 Riverside Cemetery Published with permission.



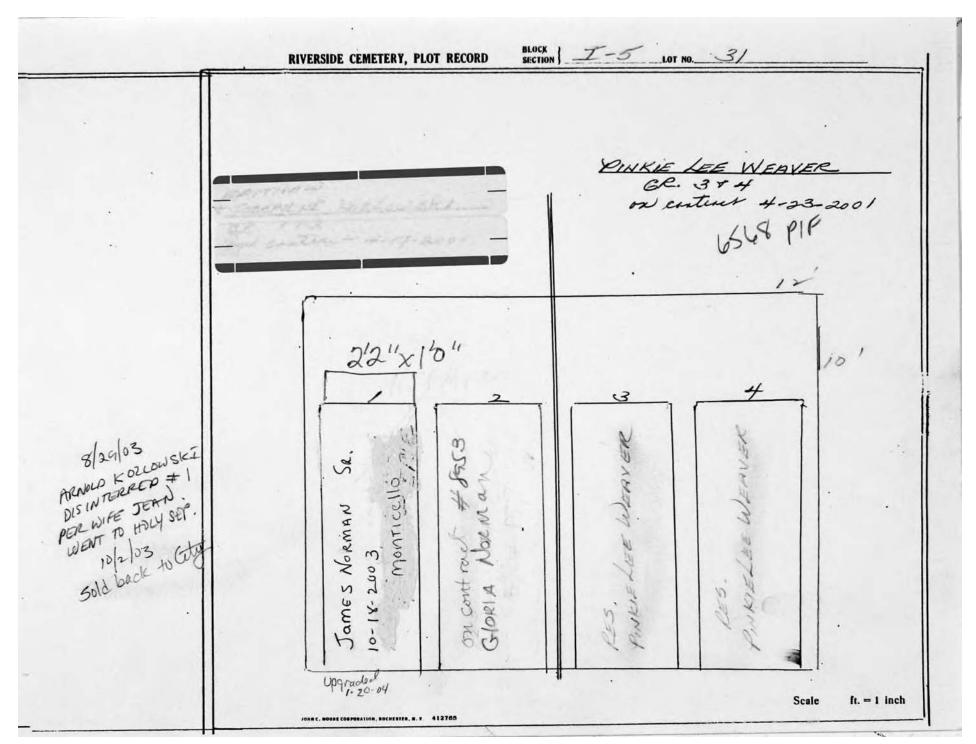
© 2013 Riverside Cemetery Published with permission.



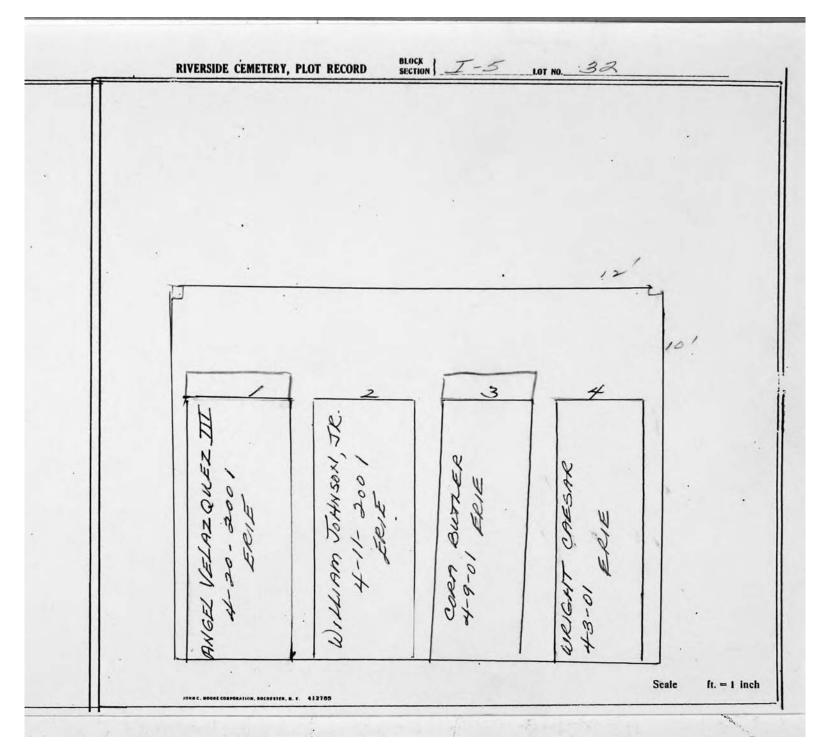
© 2013 Riverside Cemetery Published with permission.



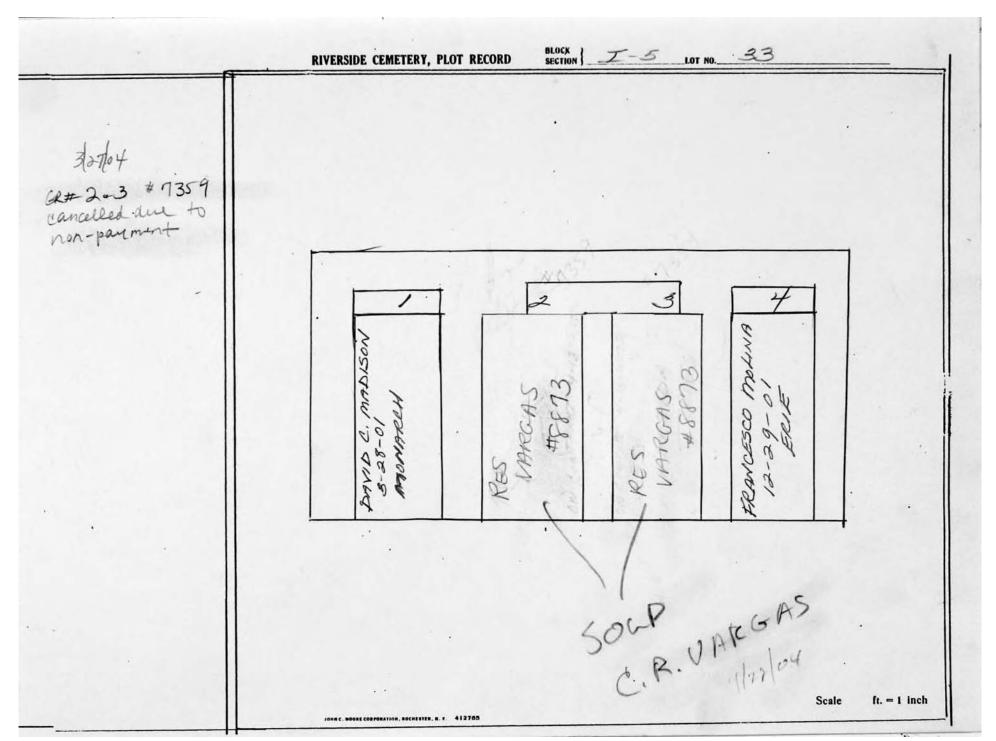
© 2013 Riverside Cemetery Published with permission.



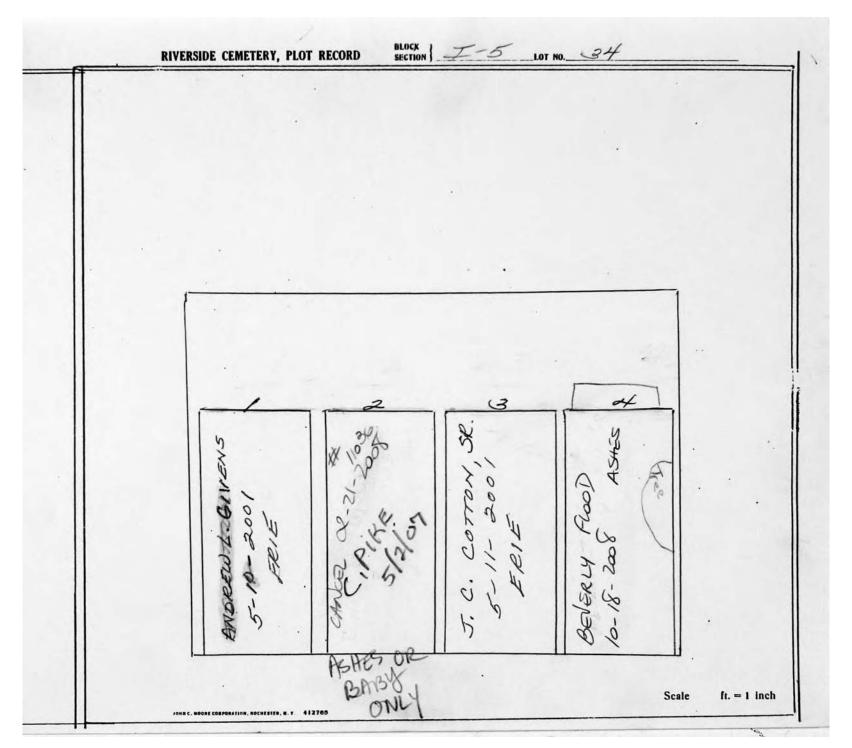
© 2013 Riverside Cemetery Published with permission.



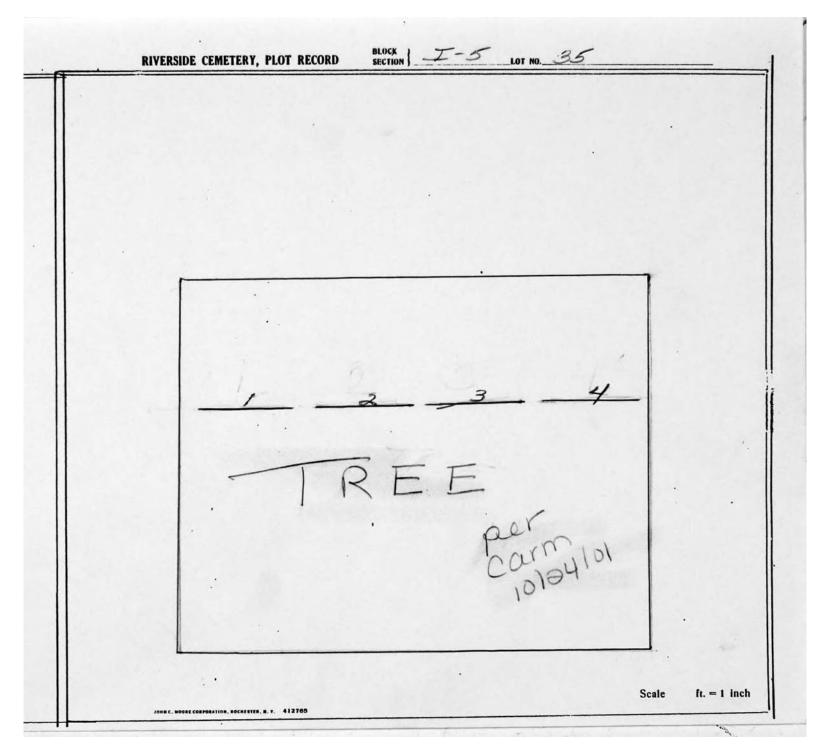
© 2013 Riverside Cemetery Published with permission.



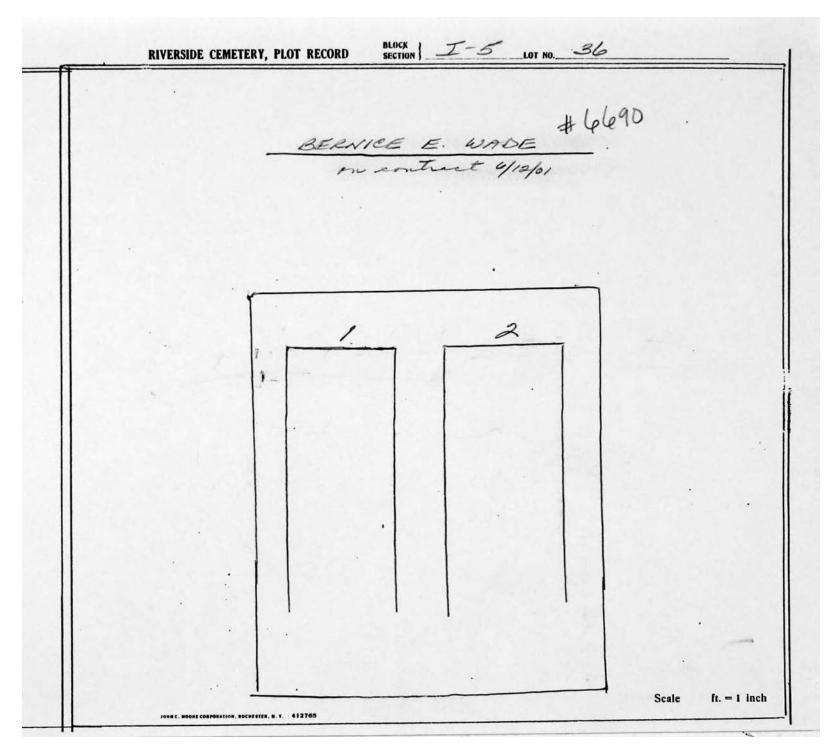
© 2013 Riverside Cemetery Published with permission.



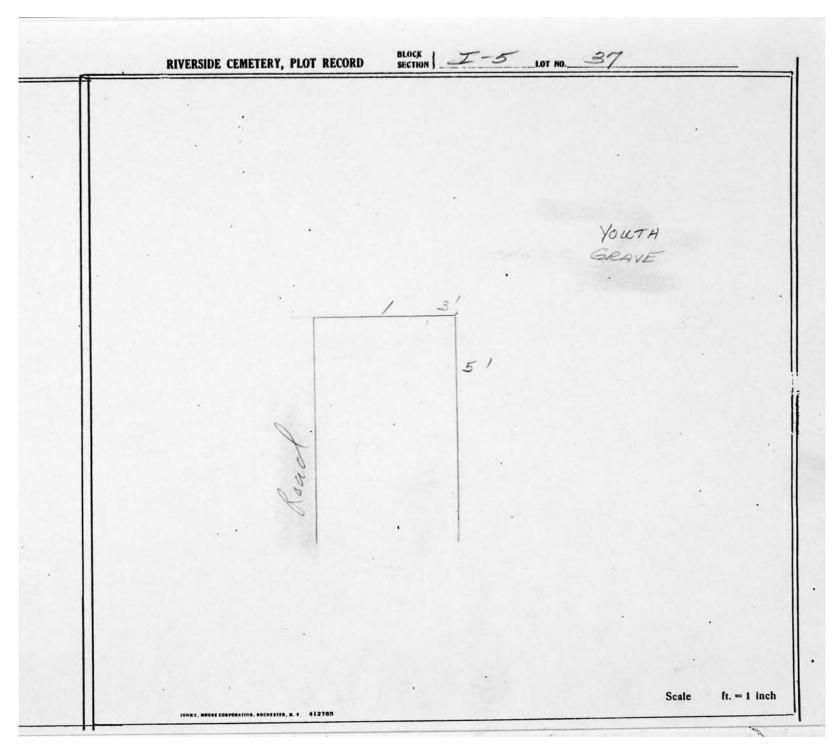
 $\hbox{@\,}2013$  Riverside Cemetery Published with permission.



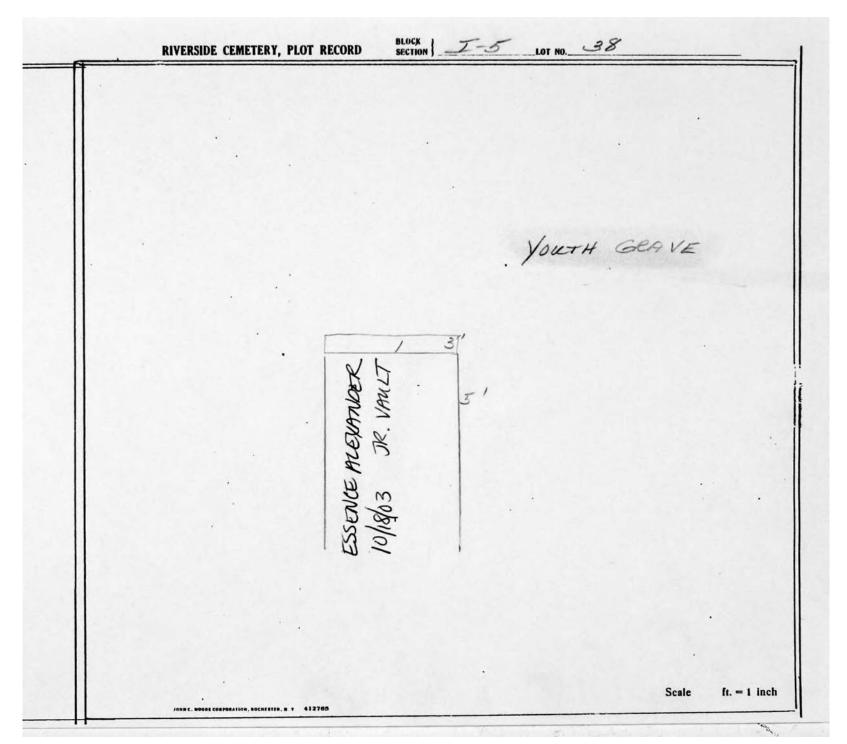
© 2013 Riverside Cemetery Published with permission.



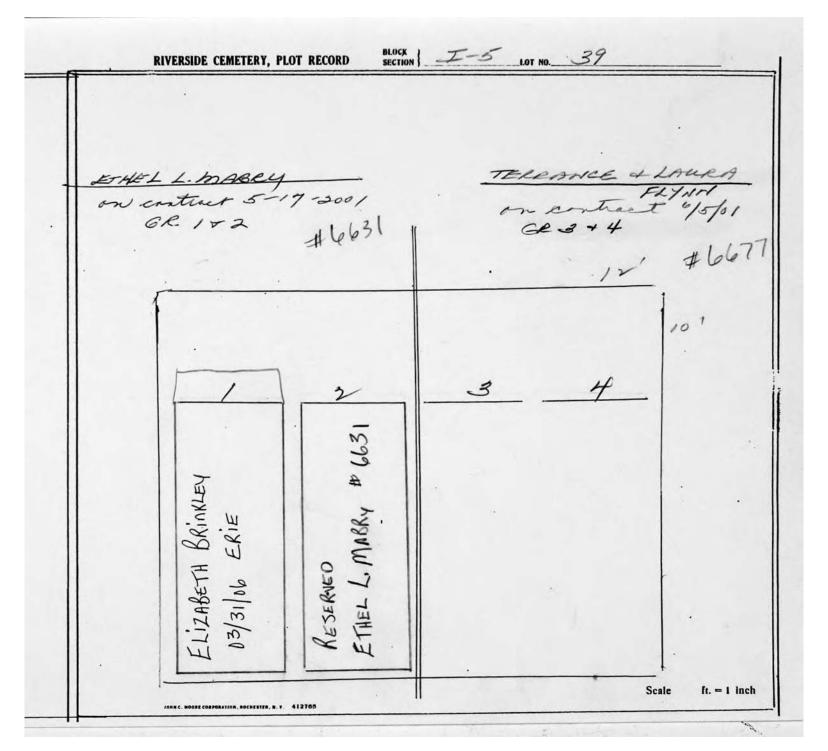
© 2013 Riverside Cemetery Published with permission.



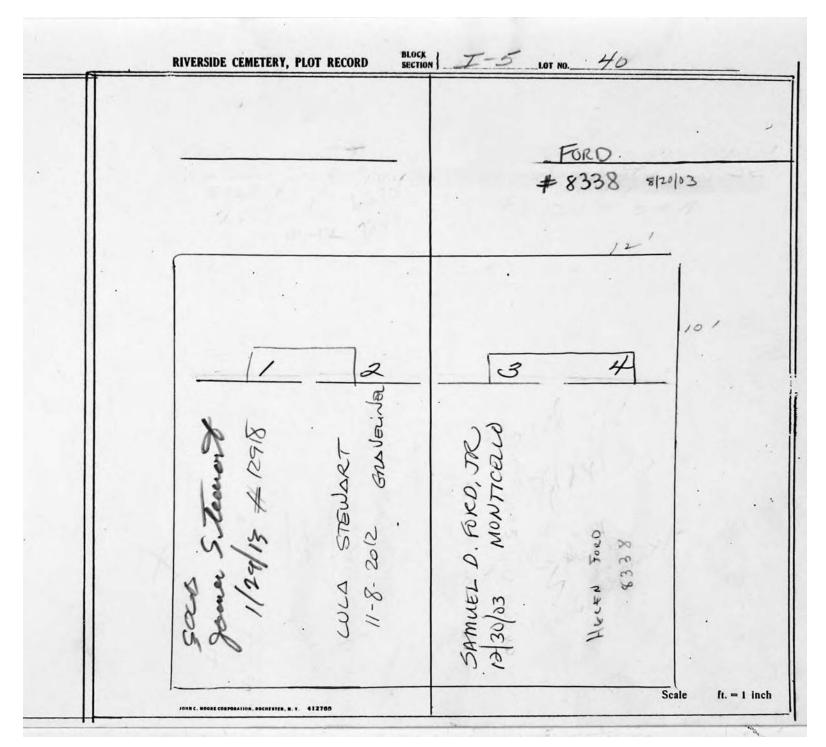
© 2013 Riverside Cemetery Published with permission.



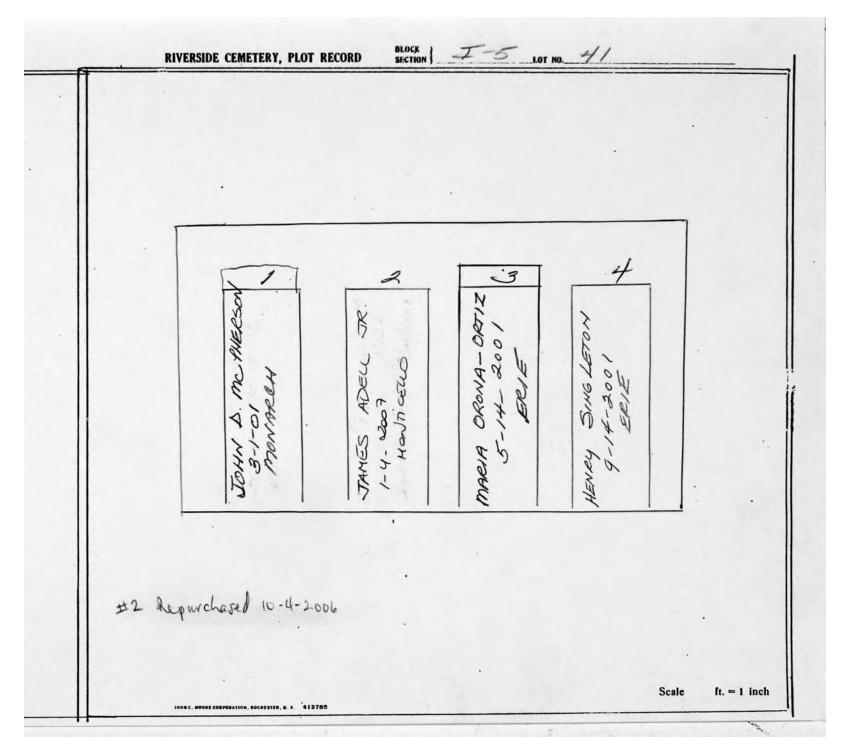
 $\hbox{@\,}2013$  Riverside Cemetery Published with permission.



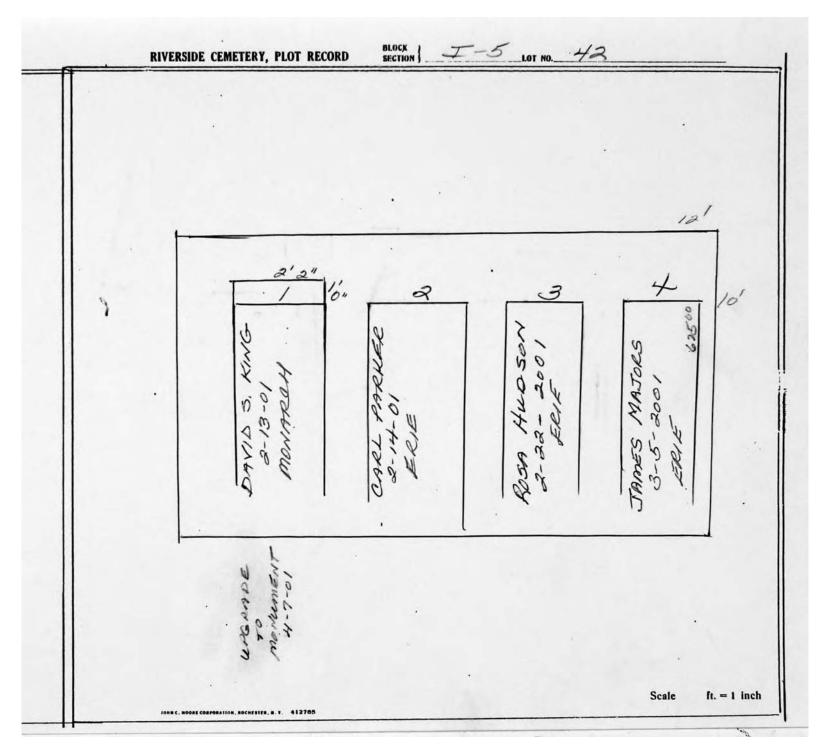
© 2013 Riverside Cemetery Published with permission.



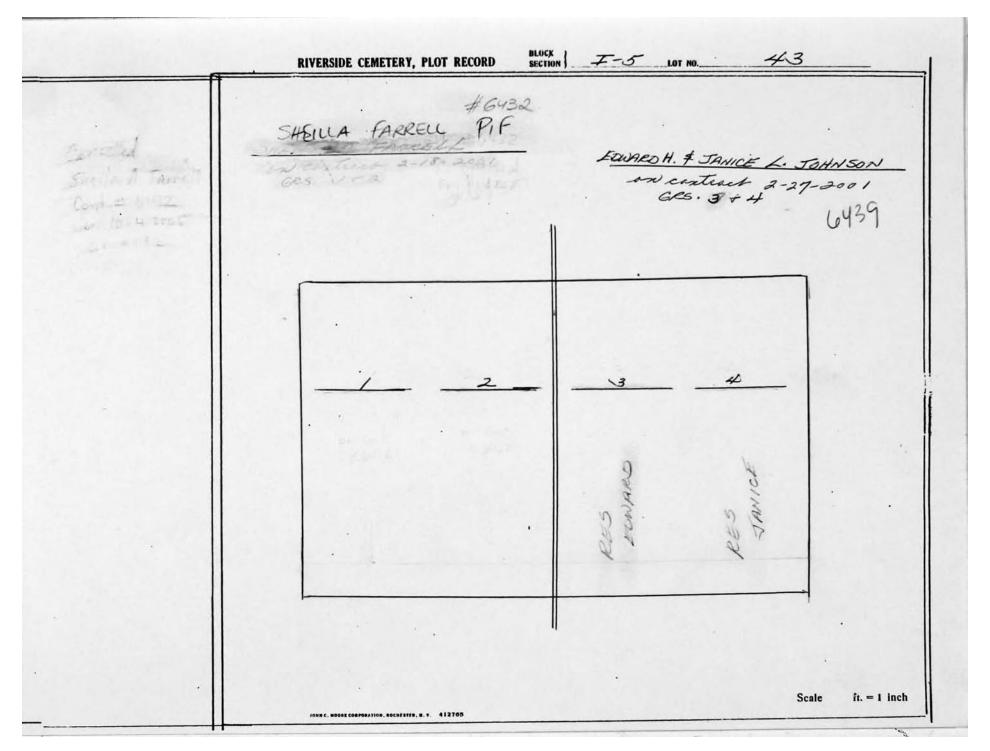
© 2013 Riverside Cemetery Published with permission.

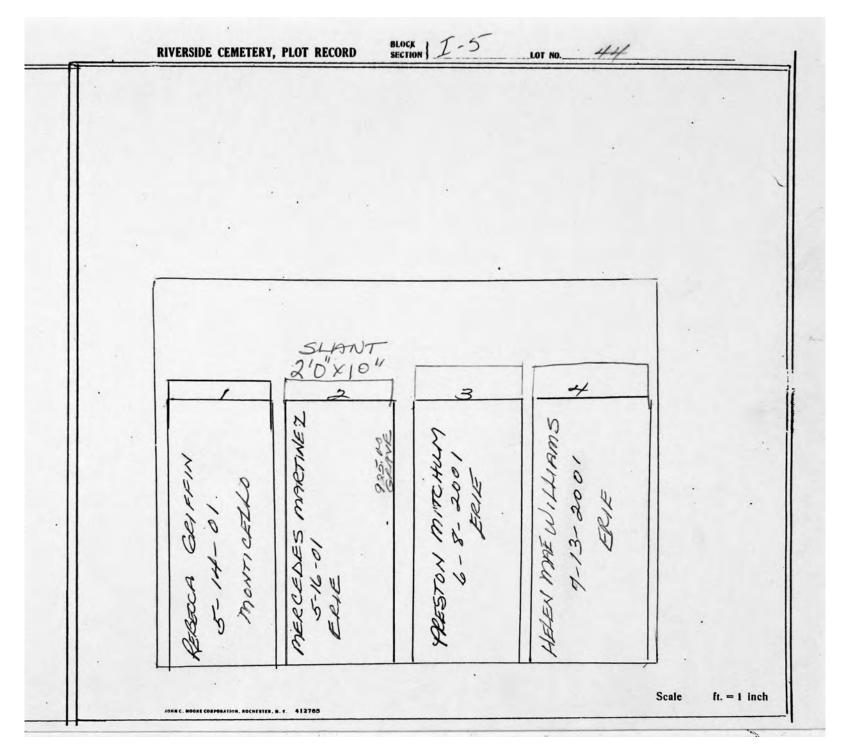


© 2013 Riverside Cemetery Published with permission.

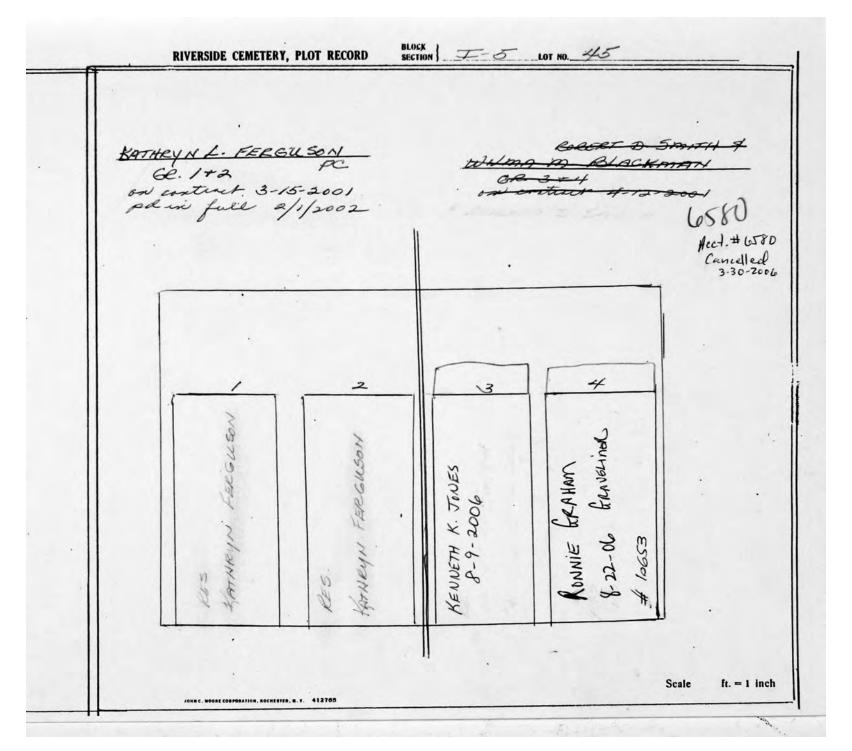


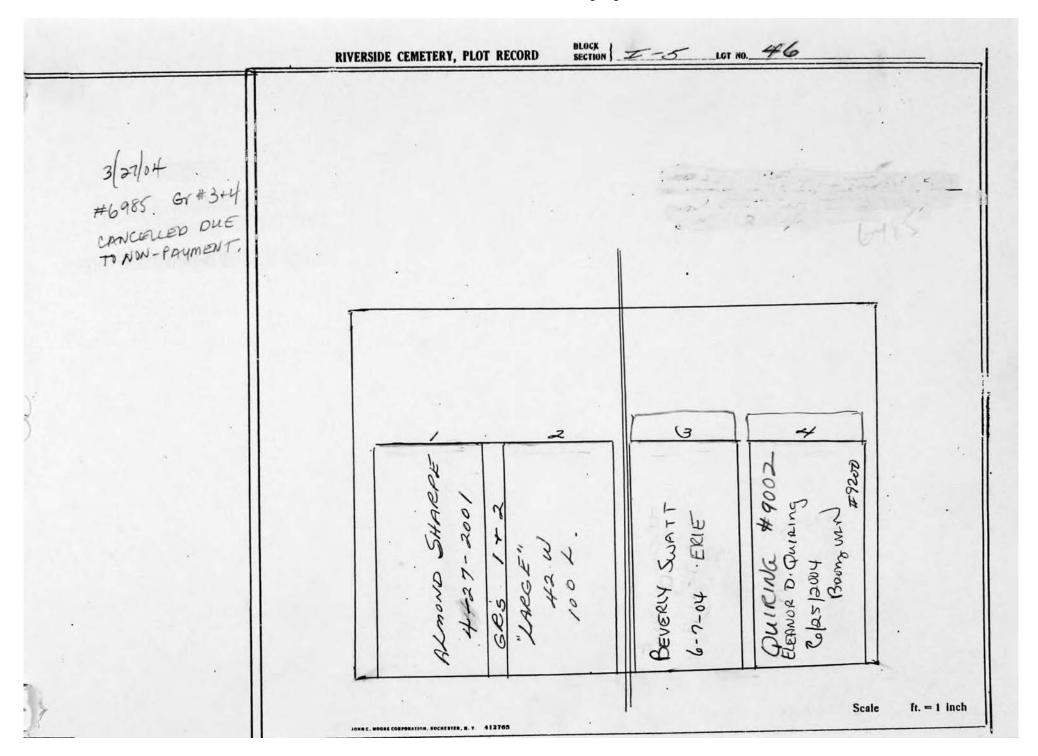
© 2013 Riverside Cemetery Published with permission.



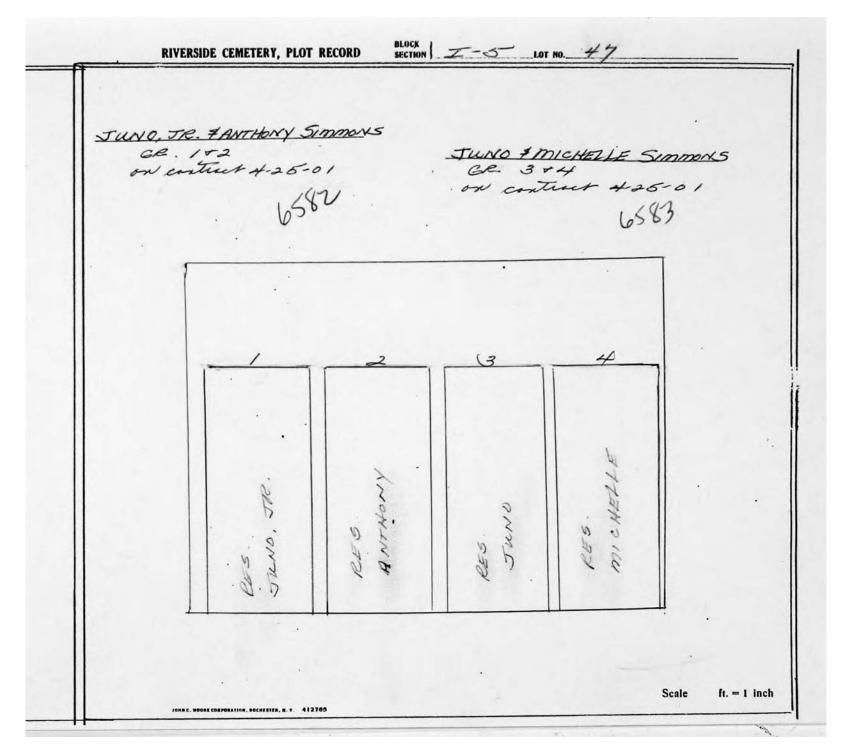


© 2013 Riverside Cemetery Published with permission.

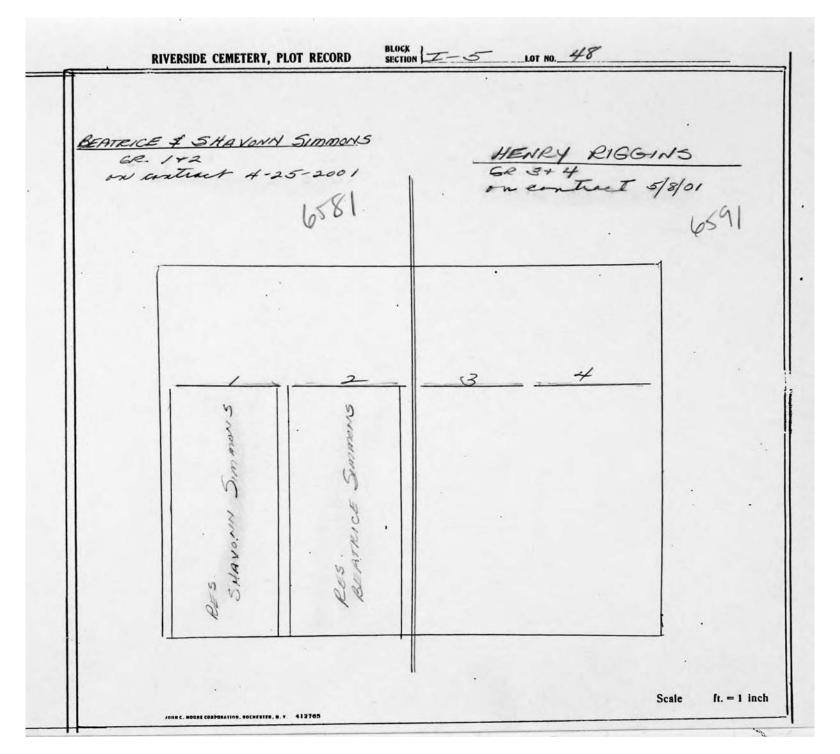


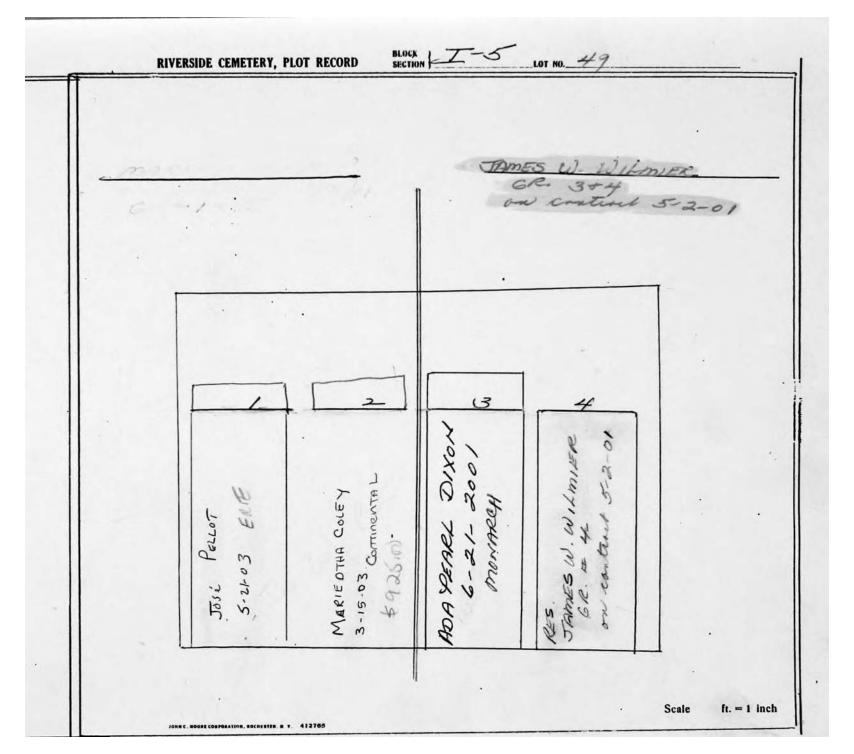


© 2013 Riverside Cemetery Published with permission.

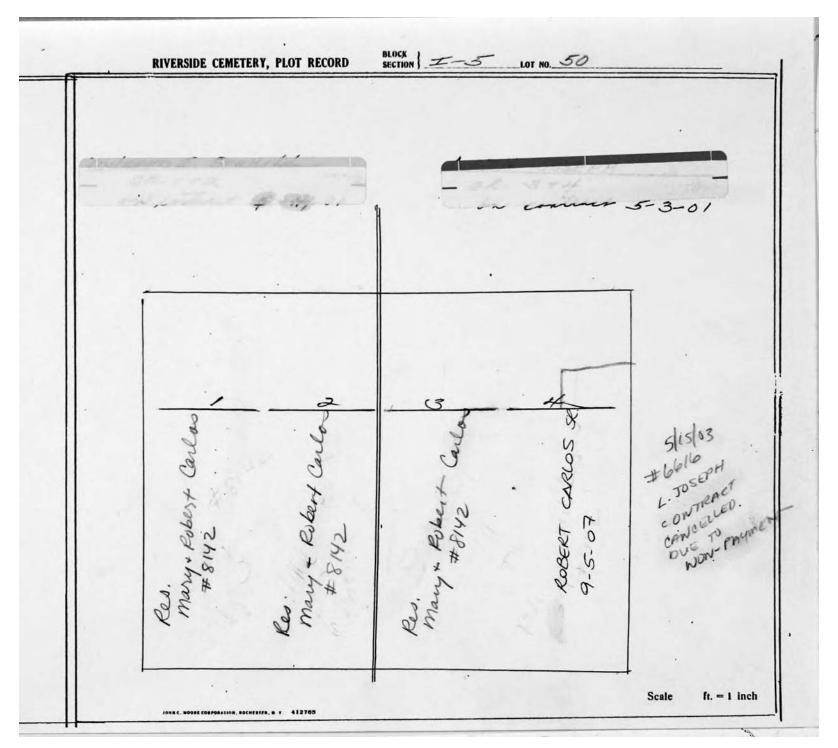


© 2013 Riverside Cemetery Published with permission.

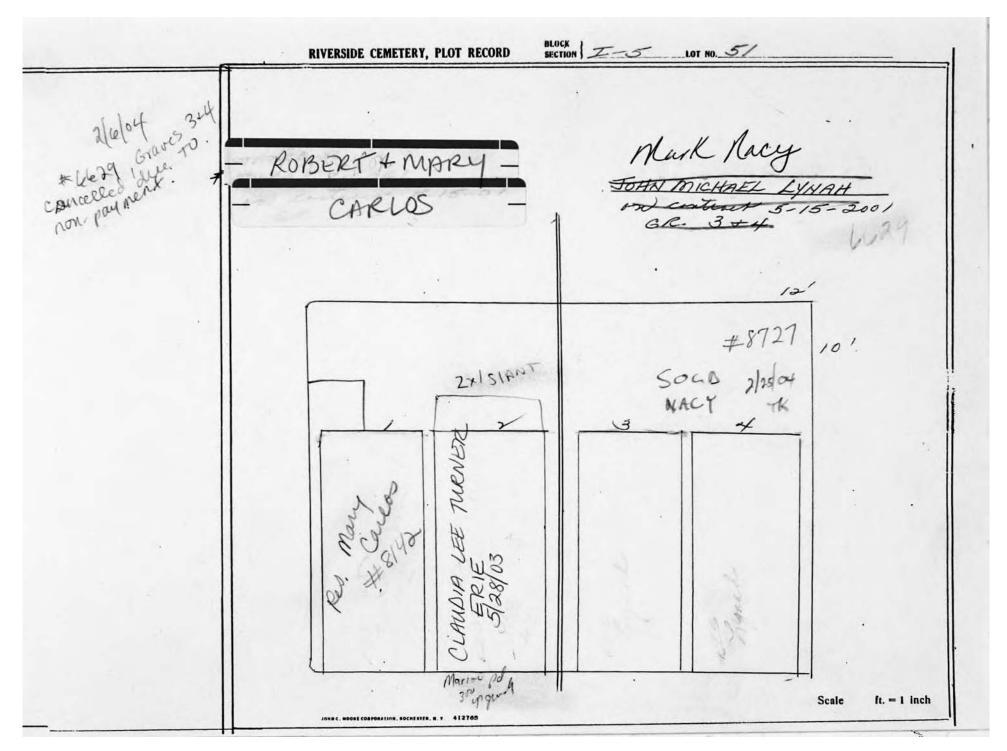




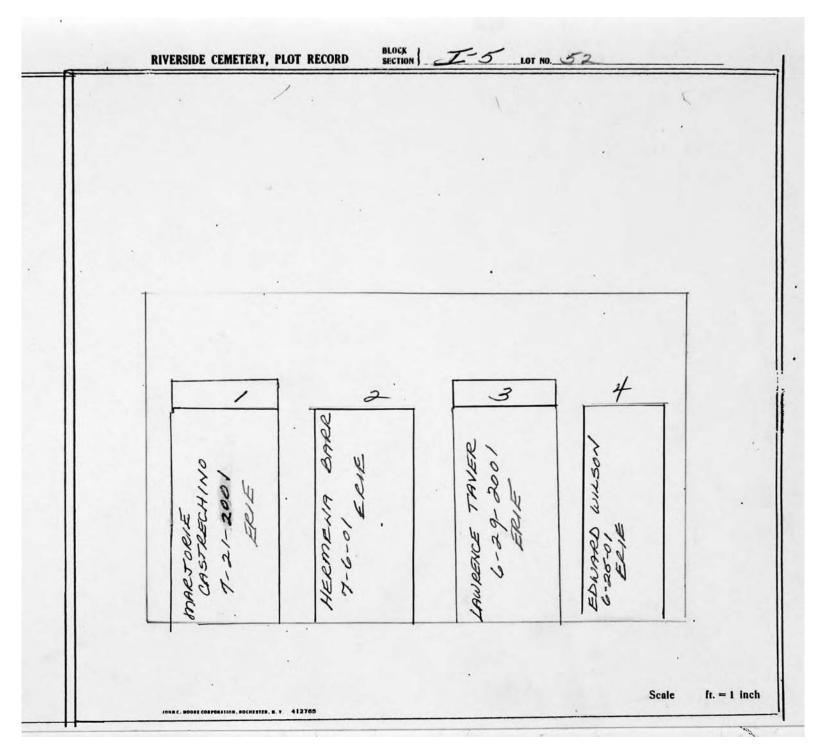
© 2013 Riverside Cemetery Published with permission.



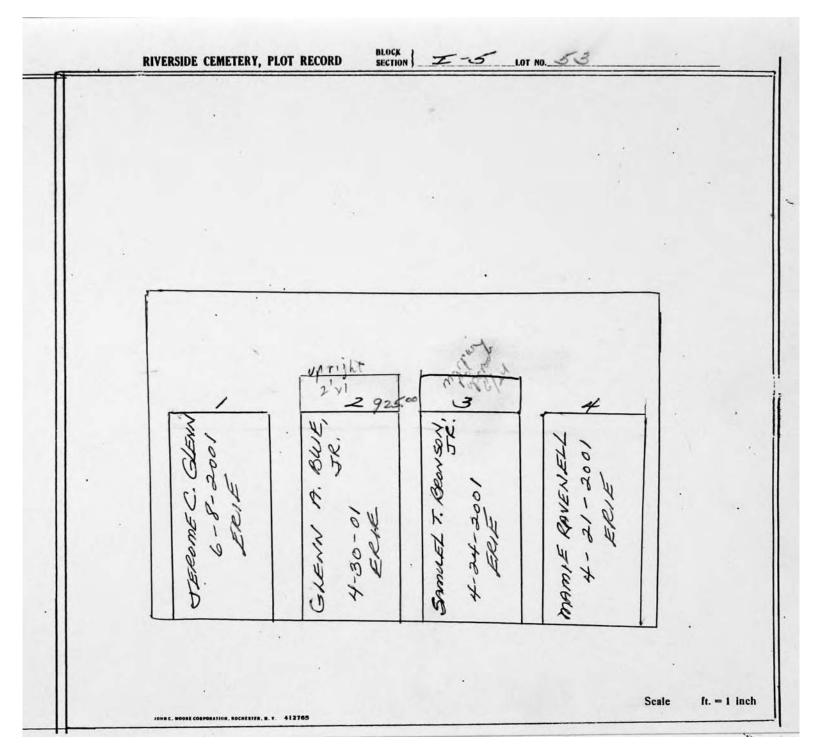
© 2013 Riverside Cemetery Published with permission.



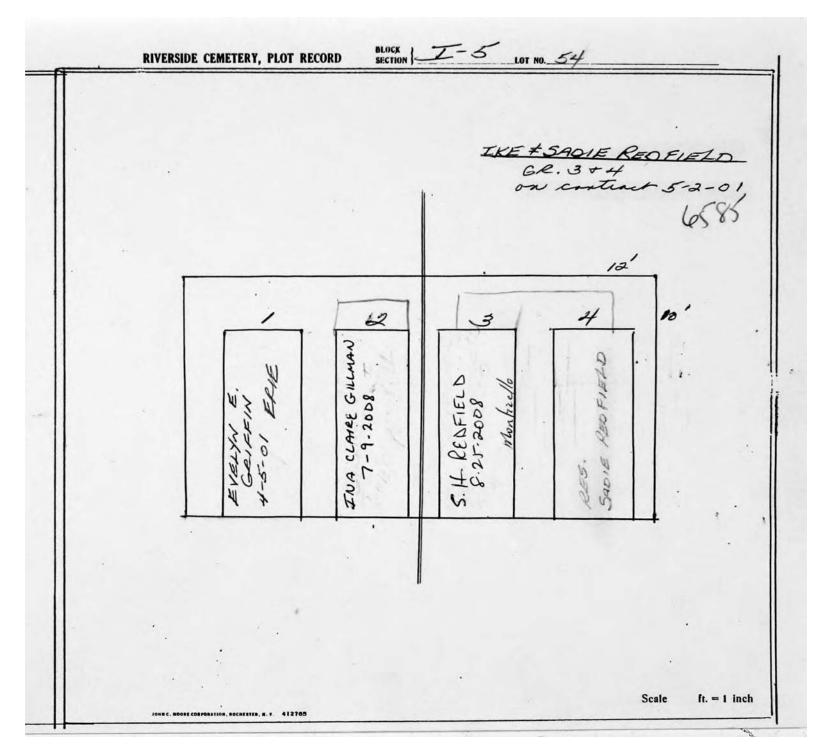
© 2013 Riverside Cemetery Published with permission.



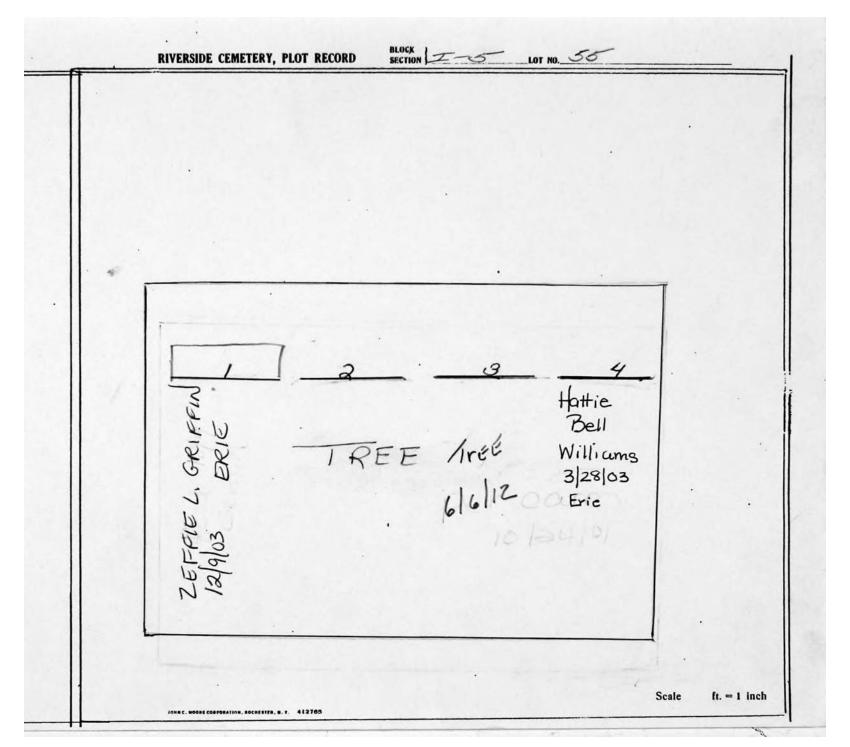
© 2013 Riverside Cemetery Published with permission.



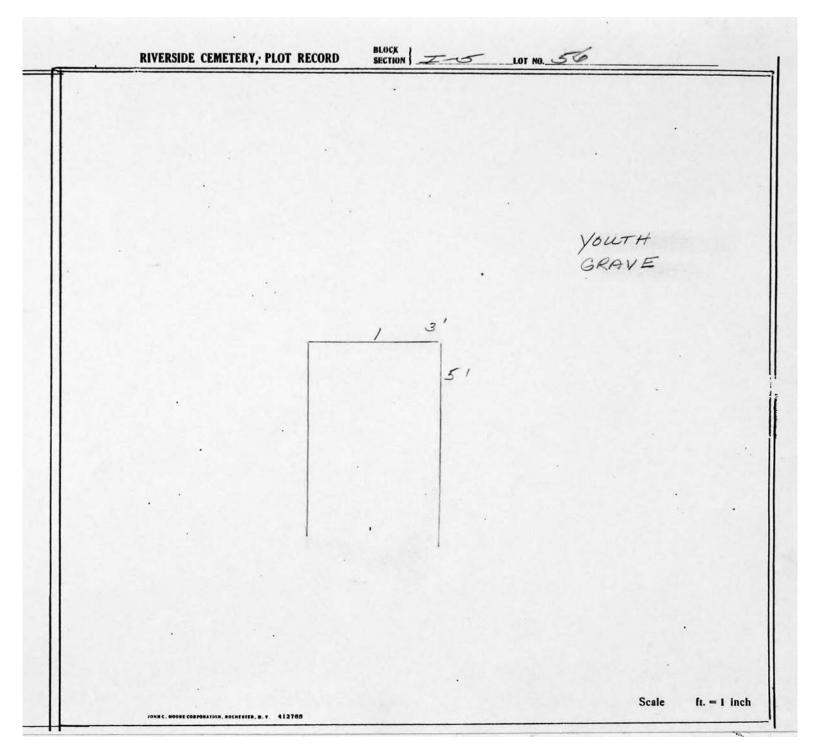
© 2013 Riverside Cemetery Published with permission.



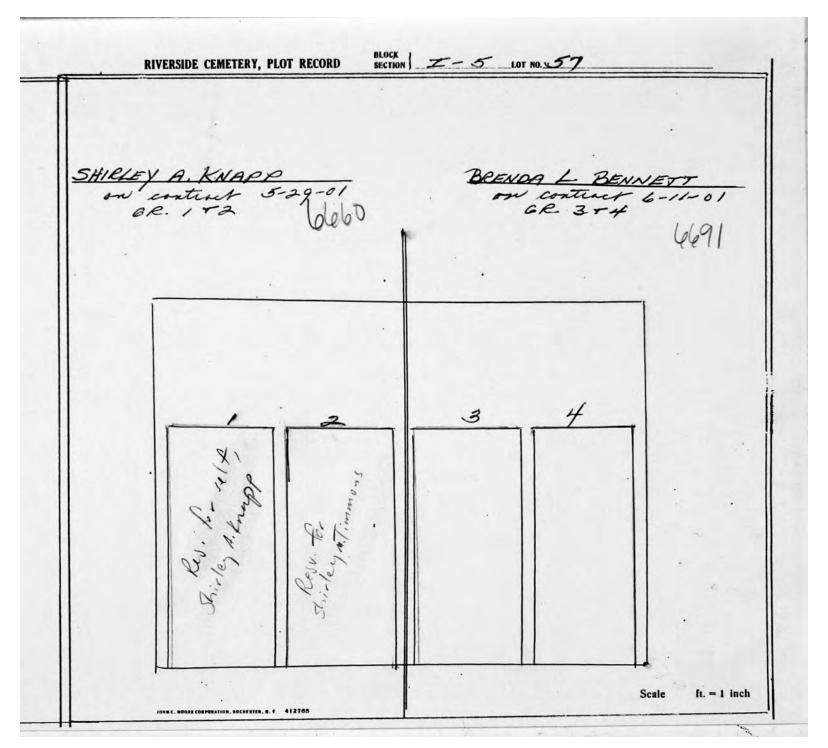
© 2013 Riverside Cemetery Published with permission.



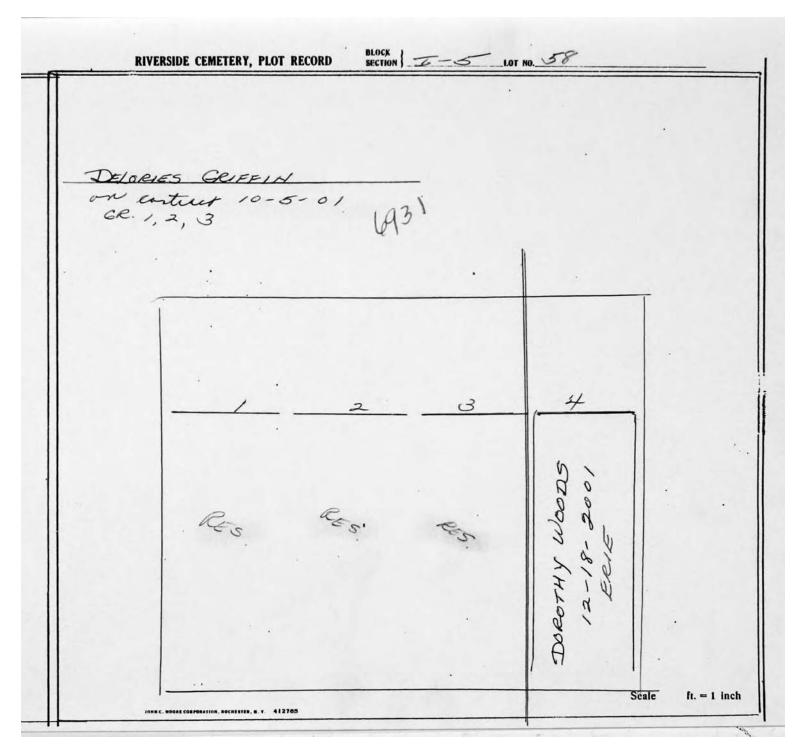
© 2013 Riverside Cemetery Published with permission.



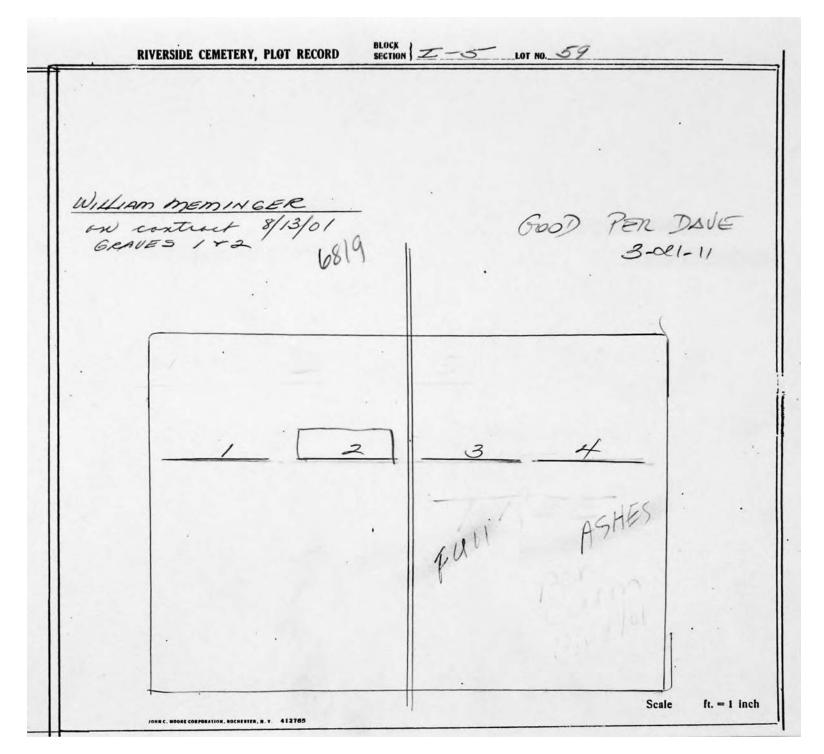
© 2013 Riverside Cemetery Published with permission.



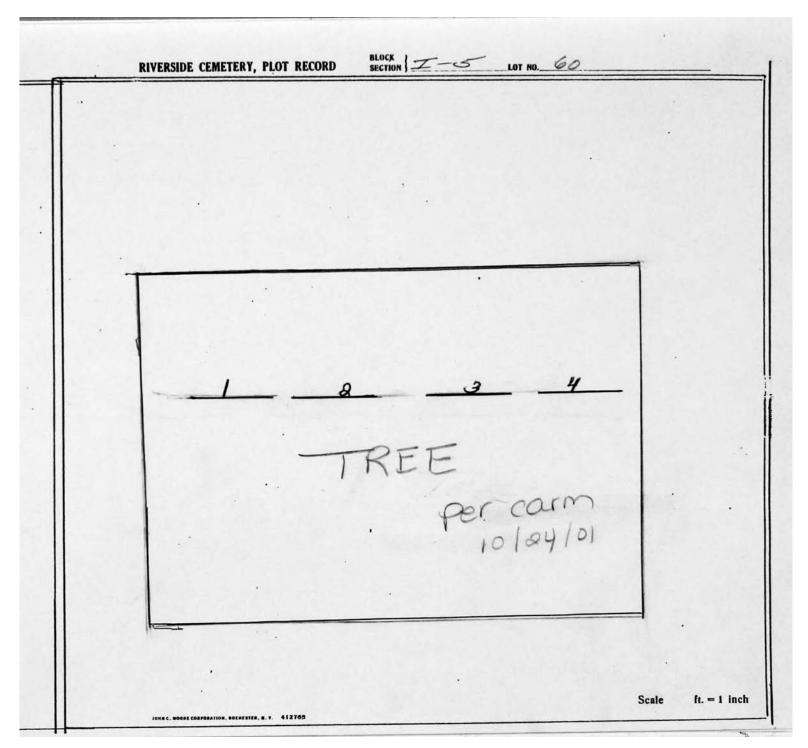
© 2013 Riverside Cemetery Published with permission.



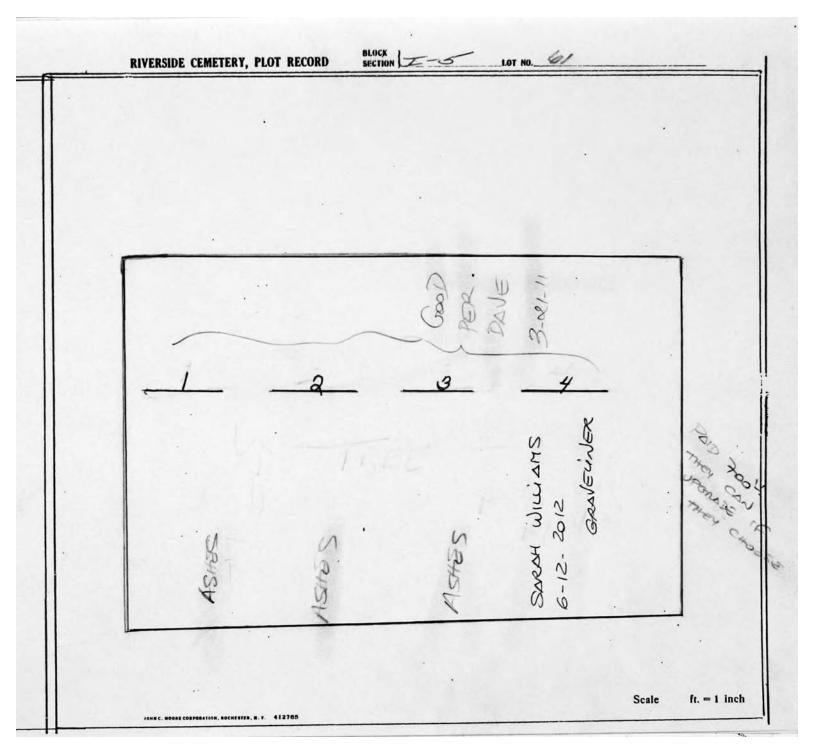
© 2013 Riverside Cemetery Published with permission.



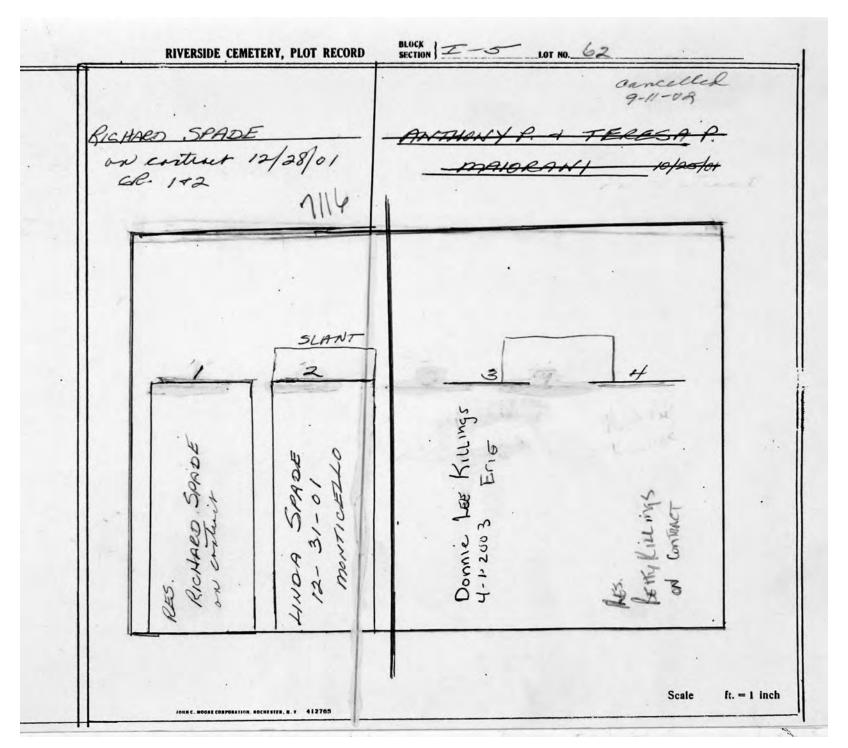
© 2013 Riverside Cemetery Published with permission.



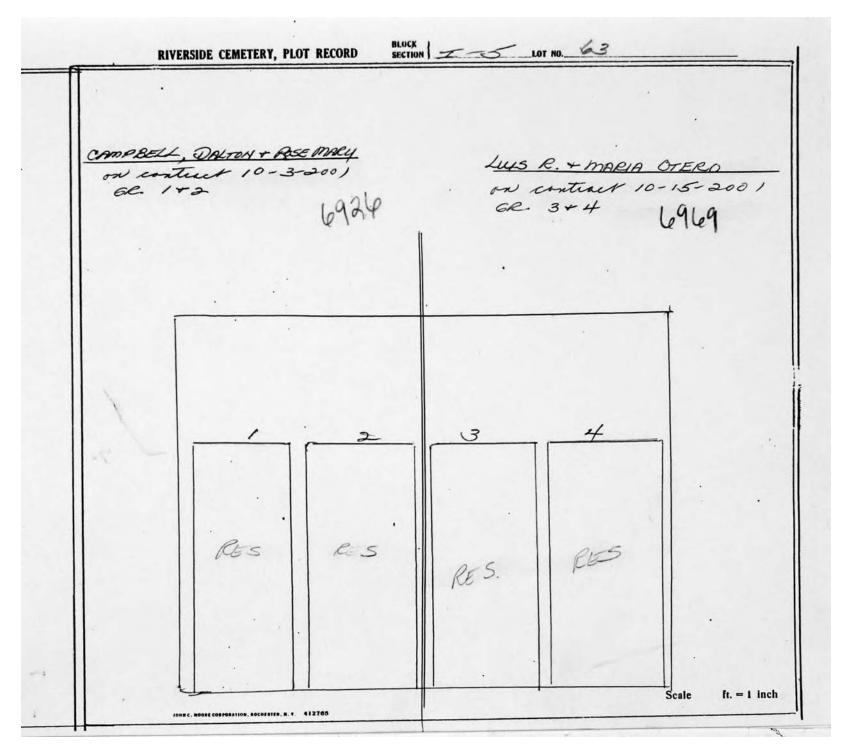
© 2013 Riverside Cemetery Published with permission.



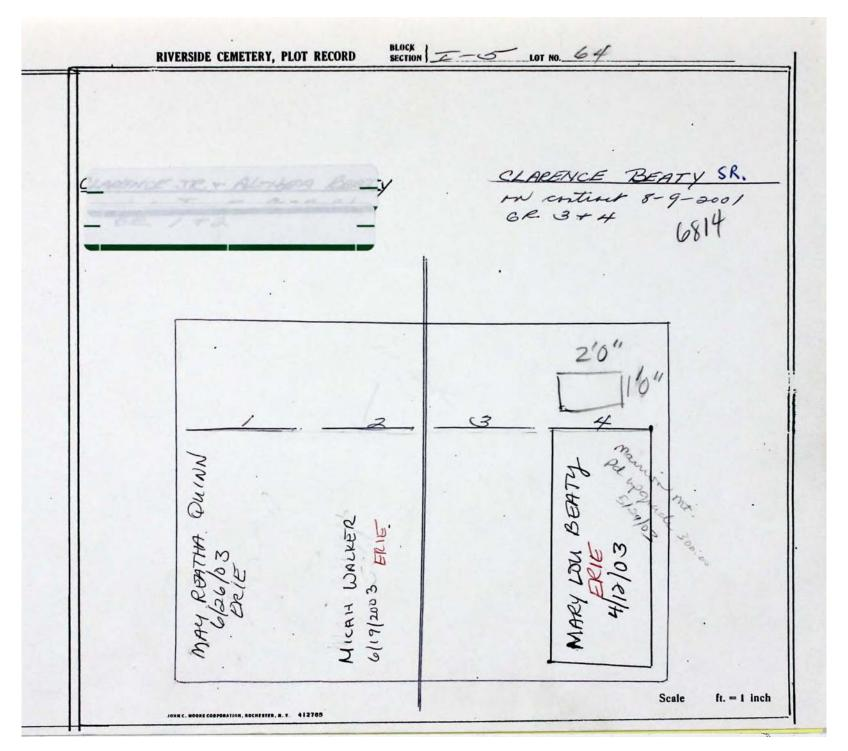
© 2013 Riverside Cemetery Published with permission.



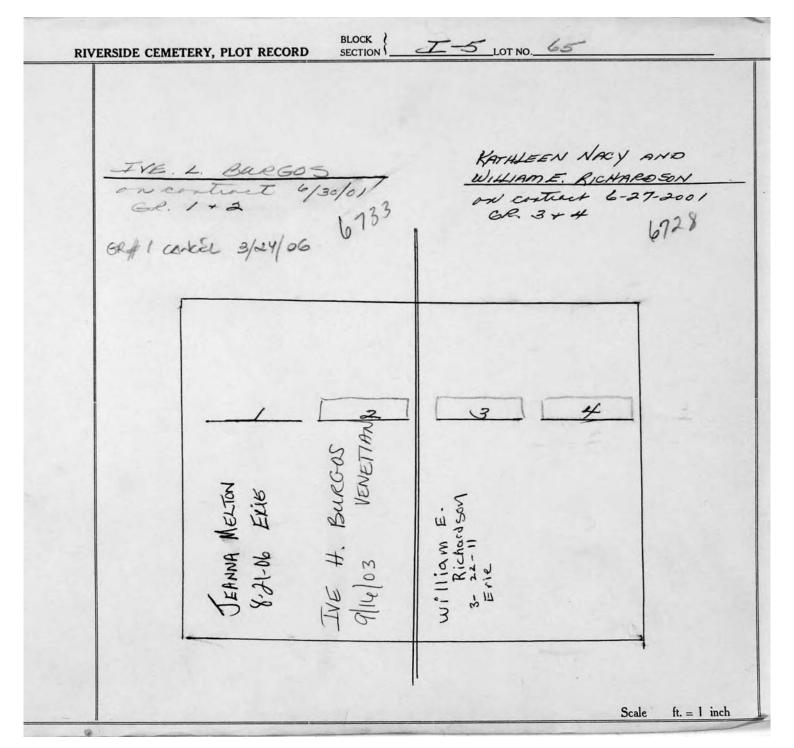
© 2013 Riverside Cemetery Published with permission.



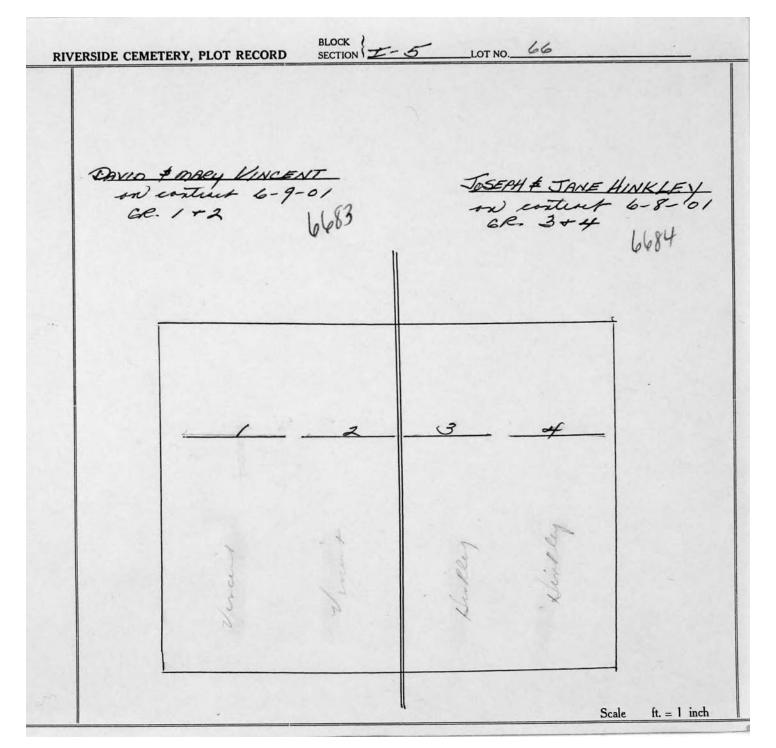
© 2013 Riverside Cemetery Published with permission.



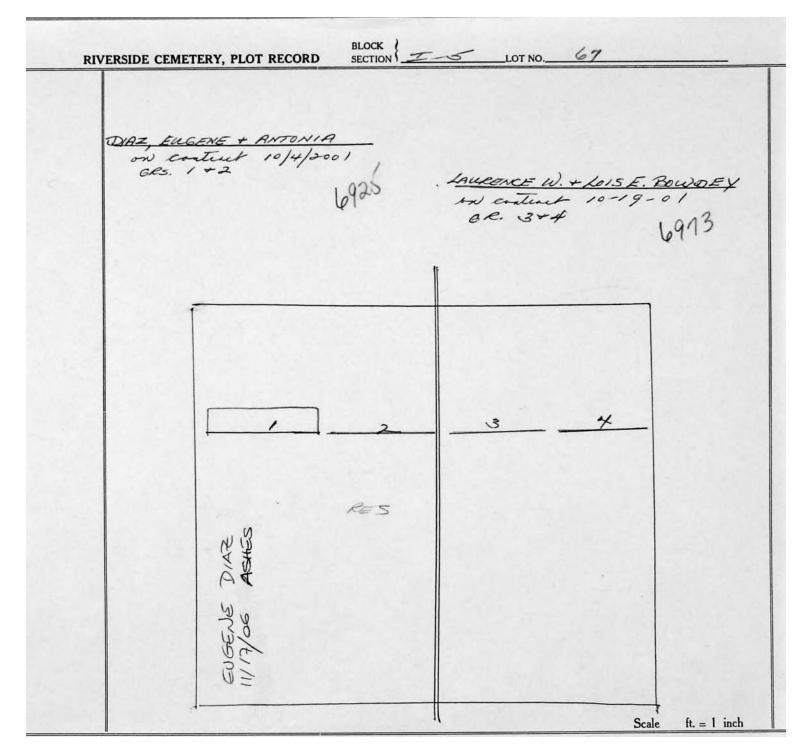
© 2013 Riverside Cemetery Published with permission.



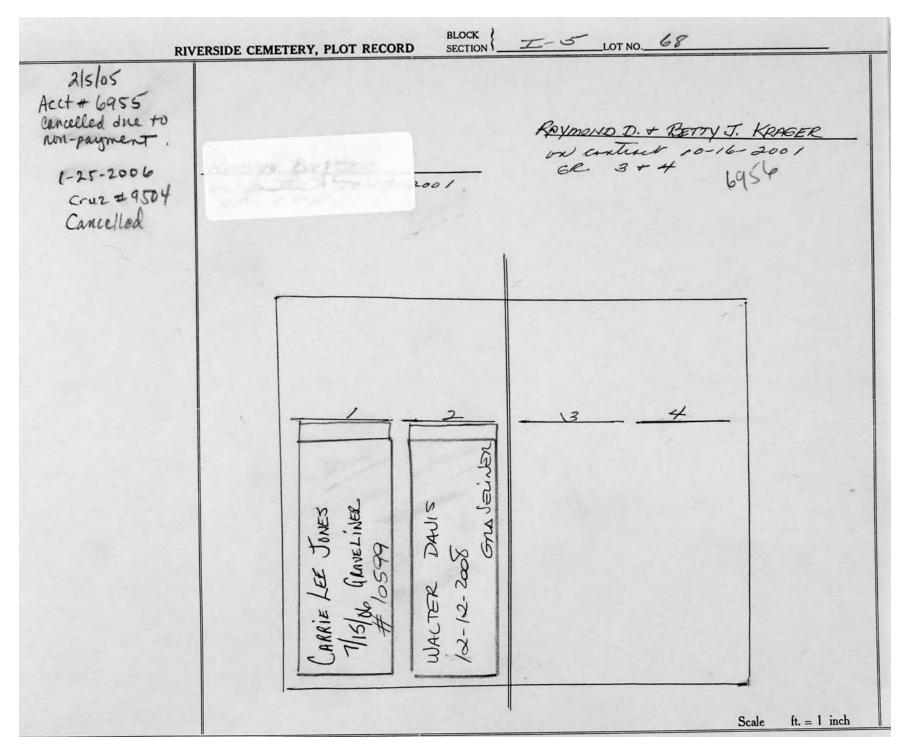
© 2013 Riverside Cemetery Published with permission.



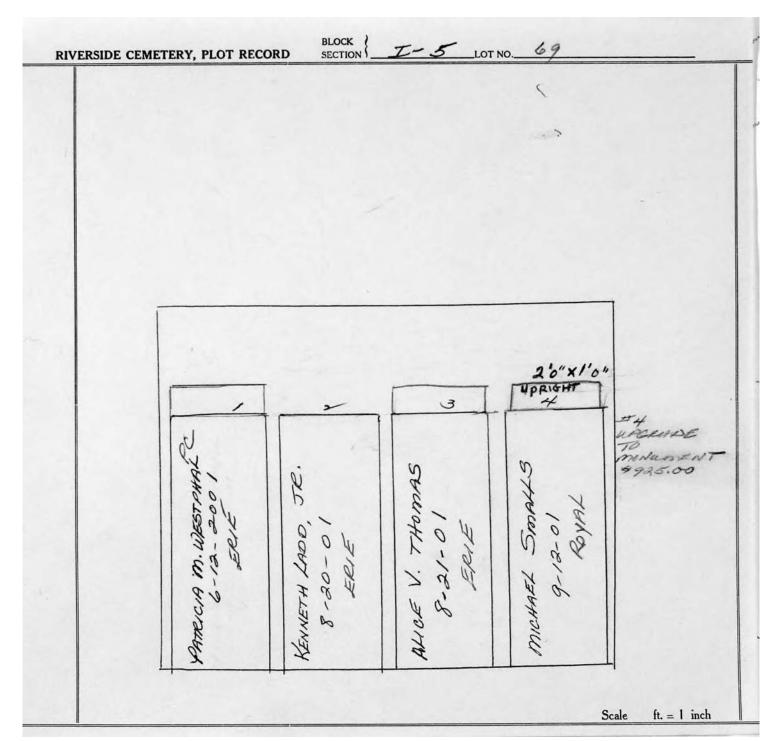
© 2013 Riverside Cemetery Published with permission.



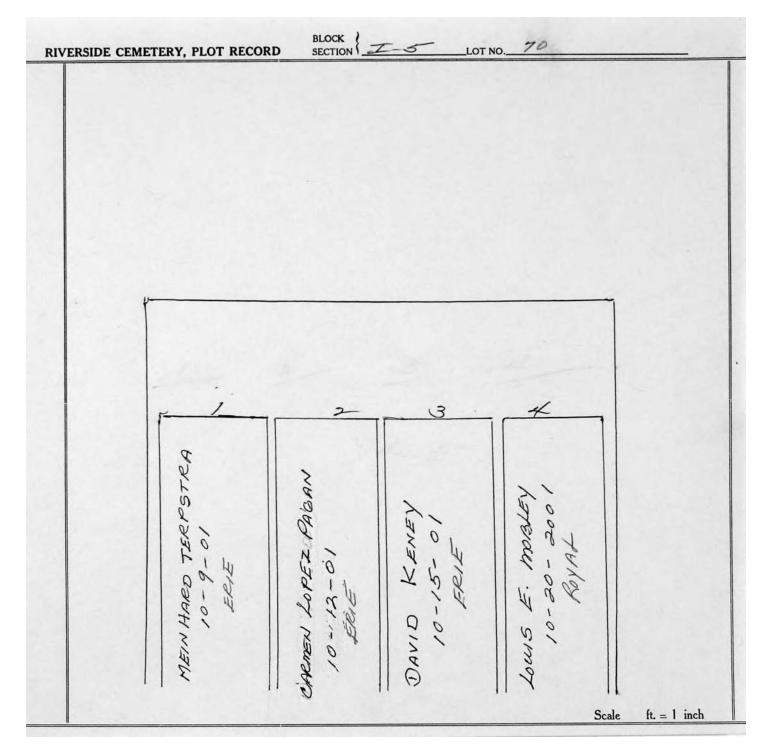
© 2013 Riverside Cemetery Published with permission.



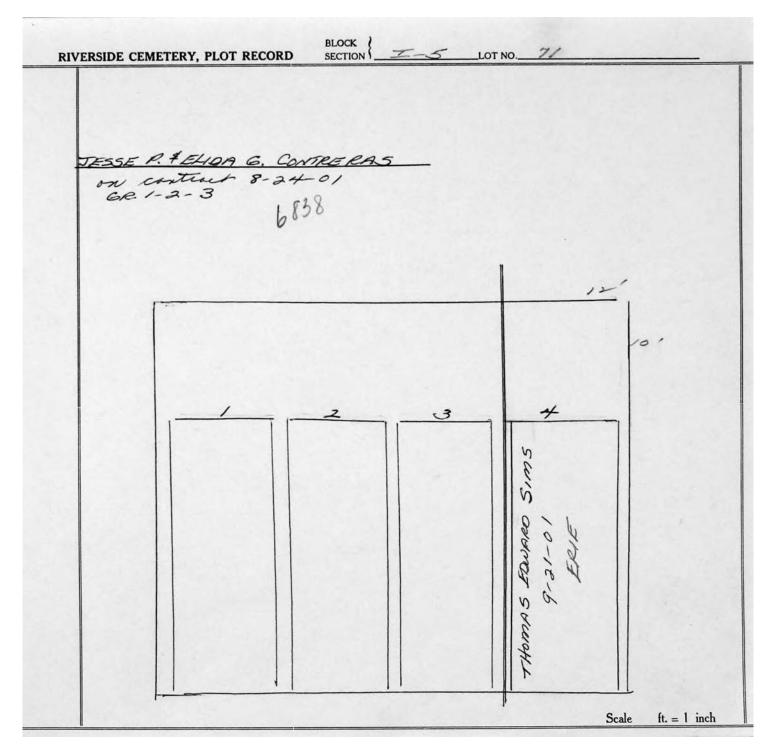
© 2013 Riverside Cemetery Published with permission.



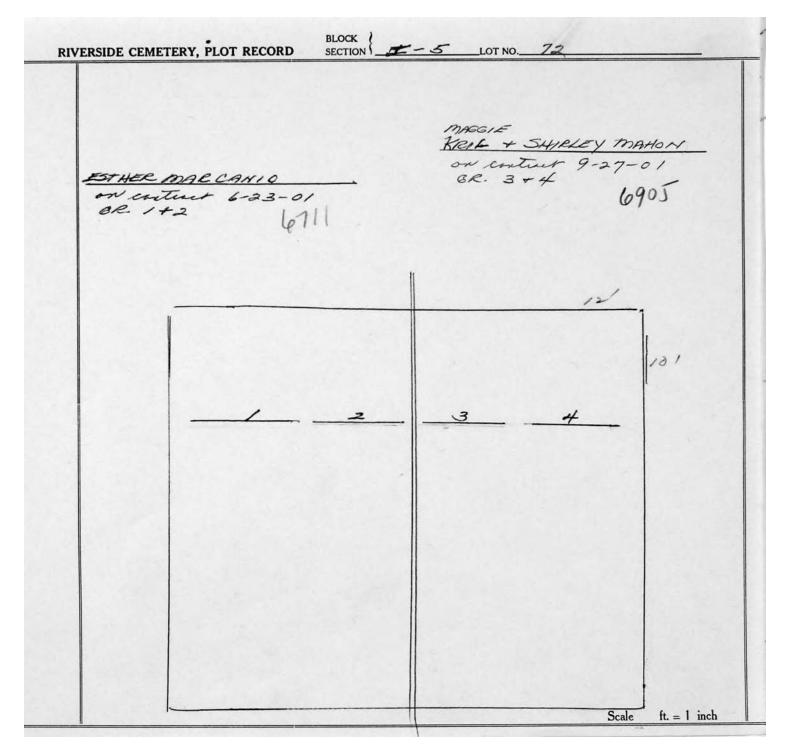
© 2013 Riverside Cemetery Published with permission.



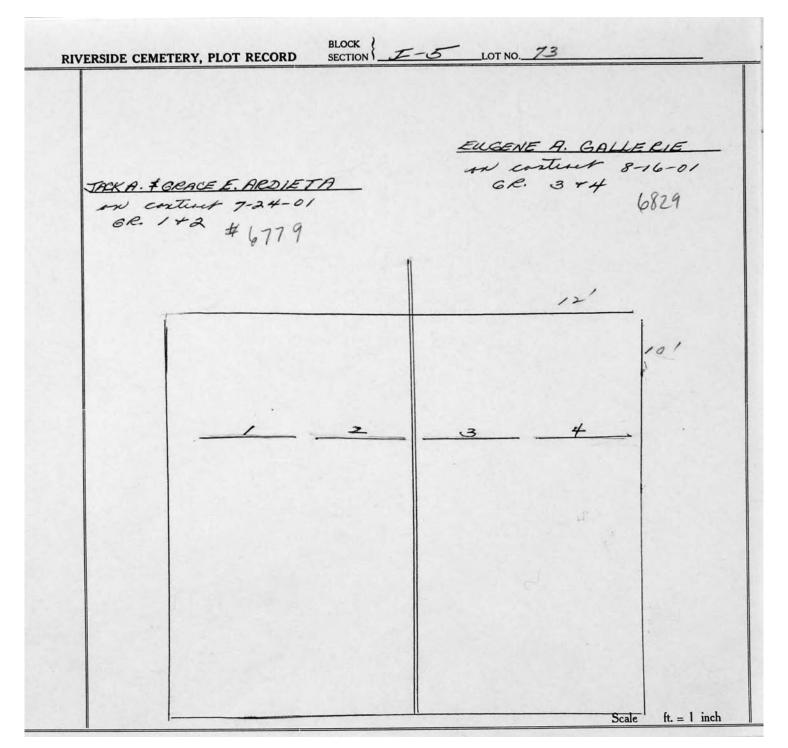
© 2013 Riverside Cemetery Published with permission.



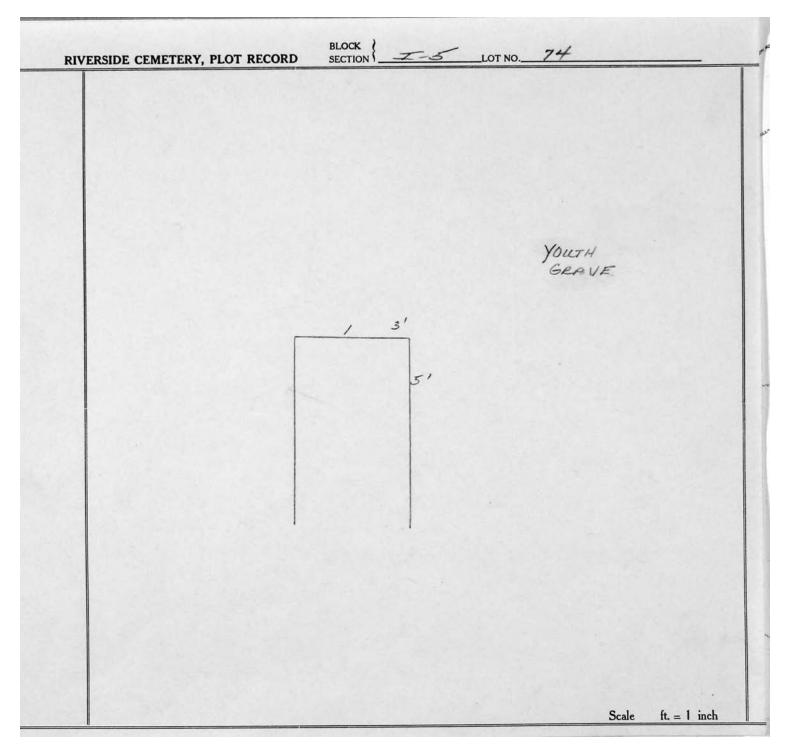
© 2013 Riverside Cemetery Published with permission.



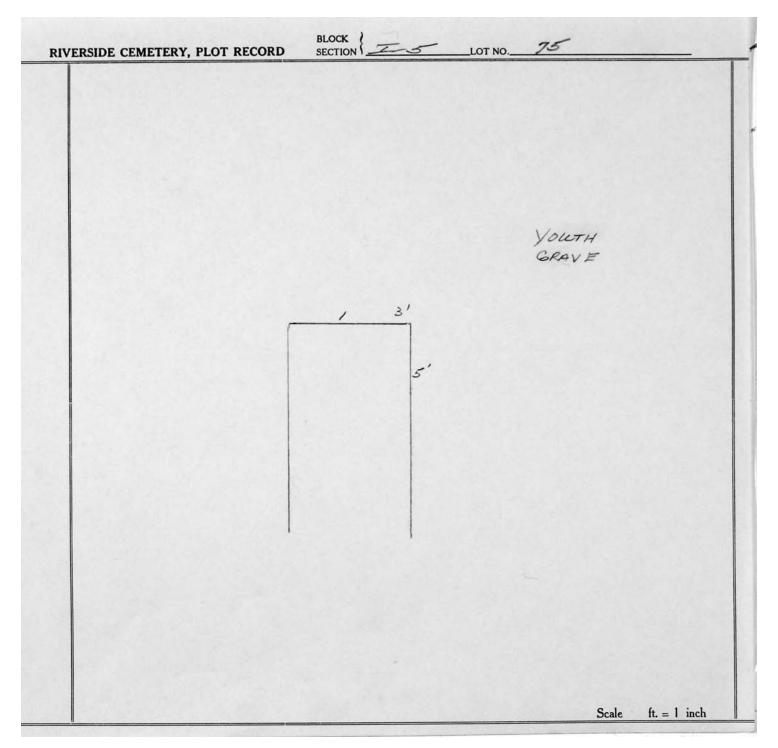
© 2013 Riverside Cemetery Published with permission.



© 2013 Riverside Cemetery Published with permission.

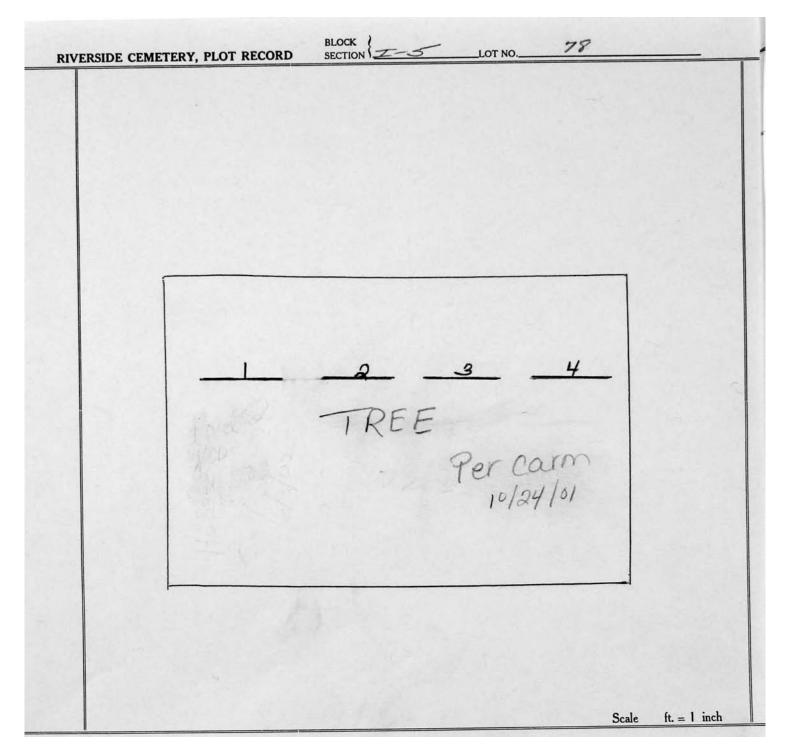


Section I-5, Lots 1-118 and single graves

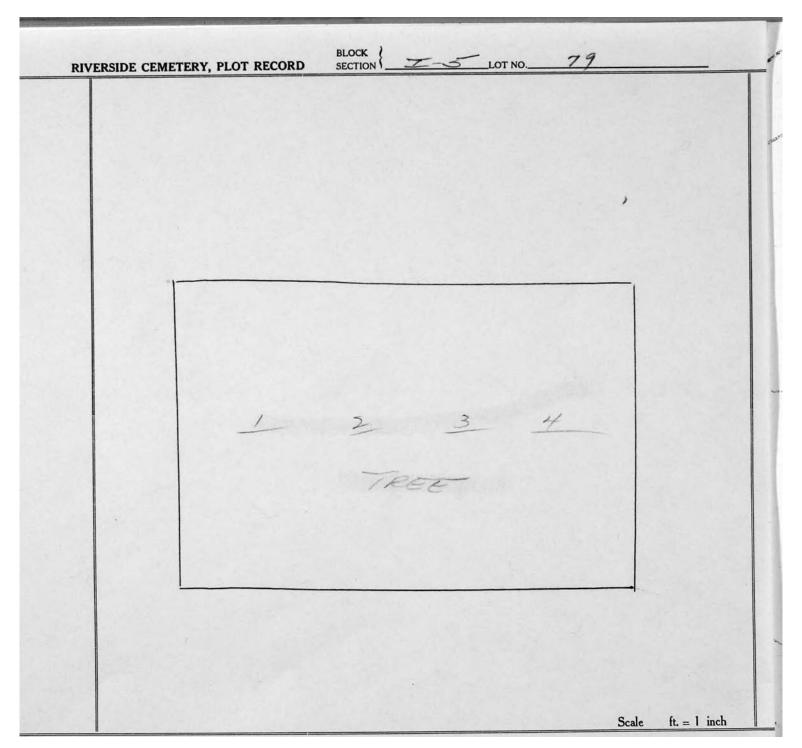


| s/14/04. # 6623 refunded property graves 1+2 | EMETERY, PLOT RECORD BLOCK & SECTION    | Z-5 LOT NO.                           | 76                 |
|--|---|---------------------------------------|--------------------|
| graves 1+2                                   | Here we will be the second              | 3                                     |                    |
|  | Topopal W                               | 5                                     |                    |
|  |   |                                       | 12'                |
|  |   |                                       | 10'                |
|  | 1 2                                     | 3 4                                   |                    |
|  | nties<br>mes<br>Brown Yard<br>Montreedo | MASON<br>28-01<br>CONTES              |                    |
|  | 1657                                    | 1 1 1 1 1 1 1 1 1 1 1 1 1 1 1 1 1 1 1 |                    |
|  | Resona<br>hery H<br>arivn               | 119m 3                                |                    |
|  | Z   Z =                                 |                                       |                    |
|  |   |                                       | Scale ft. = 1 inch |

| Wellie Briders  Wellie E. Burkeess  Wellie E. Burkeess  Wellie E. Burkeess  Wellie E. Burkeess  Show = 1 45 [10]  Show = | AVERBE CENT | TERY, PLOT RECORD BLOCK SECTION | on \Lot N      | io. <u>77</u> |  |
|--|-------------|---------------------------------|----------------|---------------|--|
|  | Nell        | 925.00<br>2'8"x 1'0" -          | 3/6/1<br>3/6/1 | 11mk          |  |
|  |             |                                 |                |               |  |

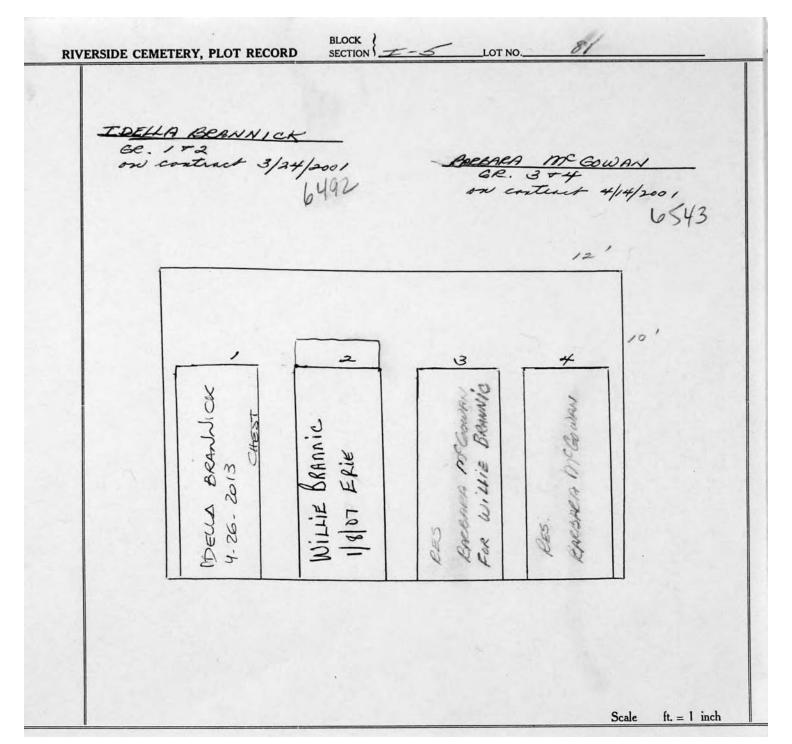


© 2013 Riverside Cemetery Published with permission.



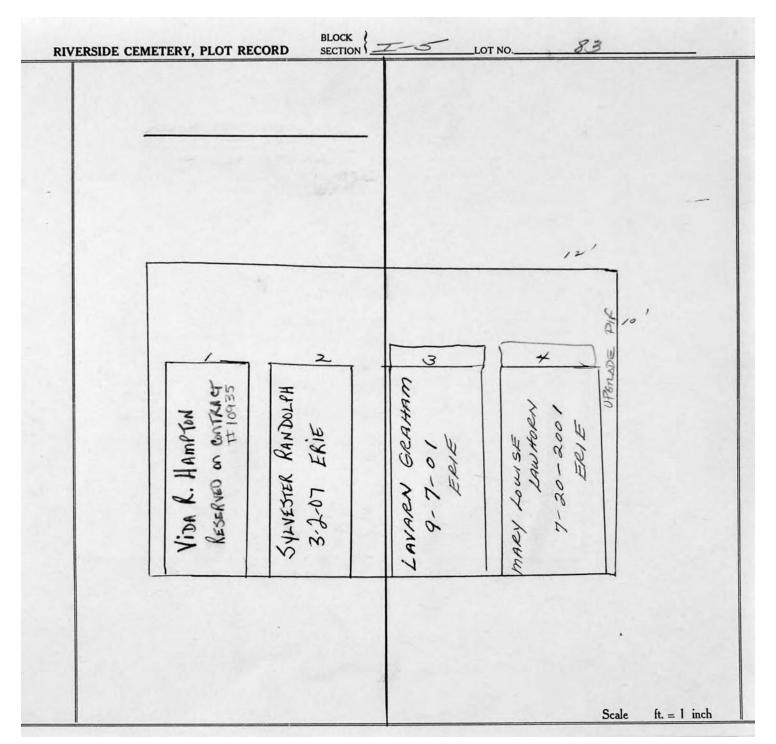
© 2013 Riverside Cemetery Published with permission.

| 3/27/04<br>*6700 GR# 3+4<br>cancelled due to<br>cancelled due |                    | E-5 LOTNO. 80  |
|---|--------------------|--|
|   | RES. MARY DOUGETTE | HENRY TWEED A<br>MARY TWEED A<br>M |
|   |                    | Scale ft. = 1 inch   |



| RIV | ERSIDE CEMETERY, PLOT RECORD BLOCK SECTION   |  |
|-----|--|--|
|     | - Mark Day -  - Mark Day -  - Mark Day -  - PRANSFERRED TO  ENGLYN CASTELLO  10-7-11 | ANTONIA RIVERA-BEATY on contine 7-16-01 GR. 3+4 6758 |
|     | #8727<br>PIF   | 3 4  |
|     |  | Scale ft. = 1 inch                                   |

Section I-5, Lots 1-118 and single graves



© 2013 Riverside Cemetery Published with permission.

**JANUARY 4, 2007** 

TO: WHOM IT MAY CONCERN

RE: SECTION I-5, LOT 84, GRAVES #3 & 4

PER A PHONE CONVERSATION ON THIS DATE WITH THE SOLE PROPERTY OWNER, EARLINE WILLIAMSON, THE FOLLOWING GRAVES IN THIS LOT ARE TO BE ASSIGNED AS SUCH;

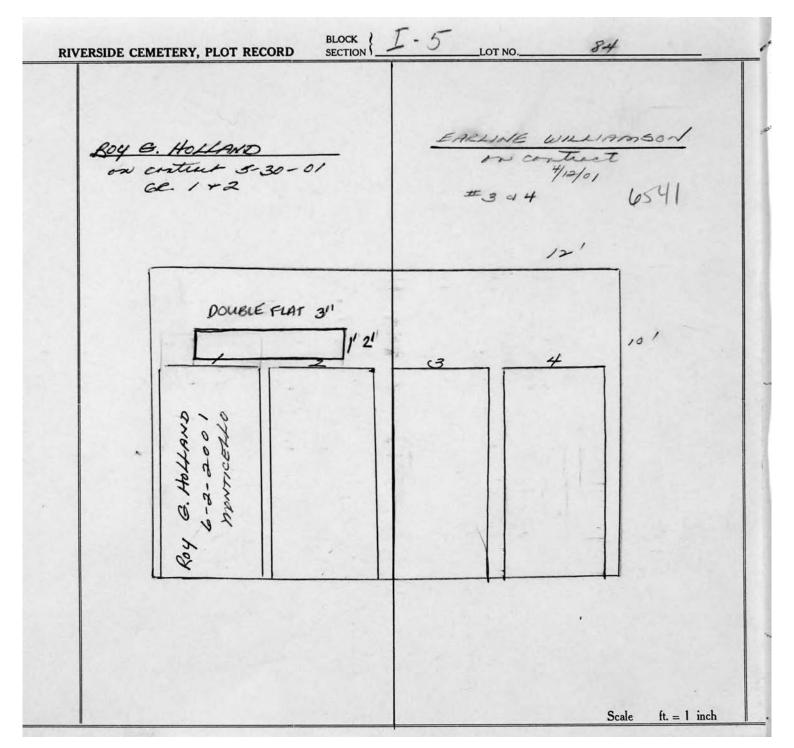
GRAVE #3 - ONLY FOR THE BURIAL OF EARLINE WILLIAMSON

GRAVE #4 - ONLY FOR THE BURIAL OF HER SON, DARRELL O. WILLIAMS

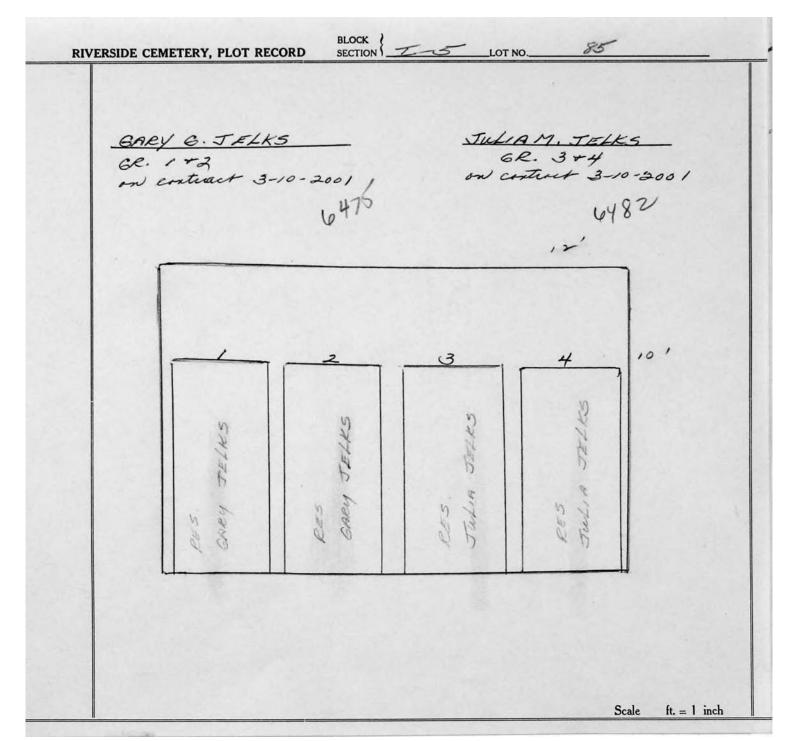
THIS REQUEST TO BE HONORED PER THE WISHES OF THE SOLE PROPERTY OWNER, EARLINE WILLIAMSON.

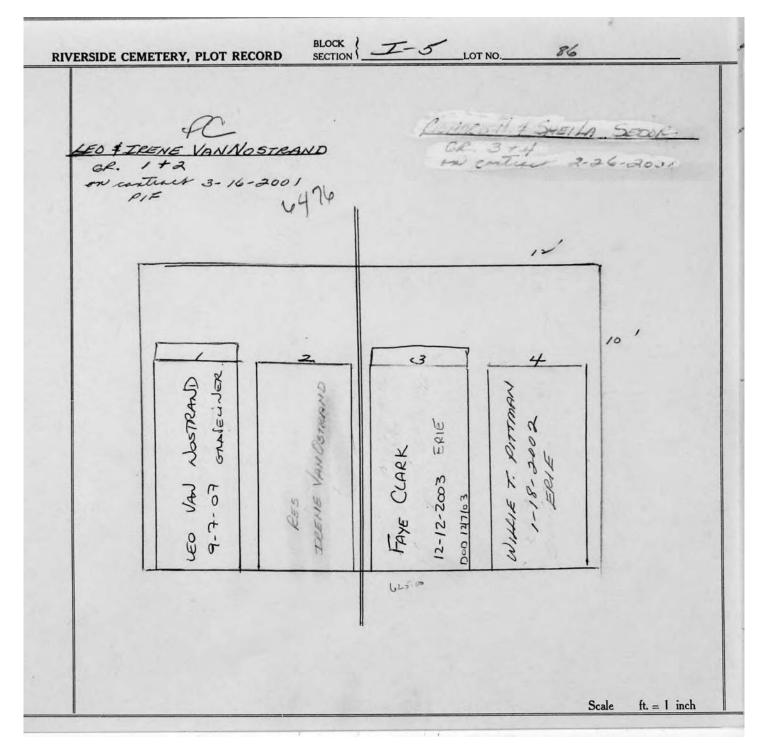
SINCERELY,

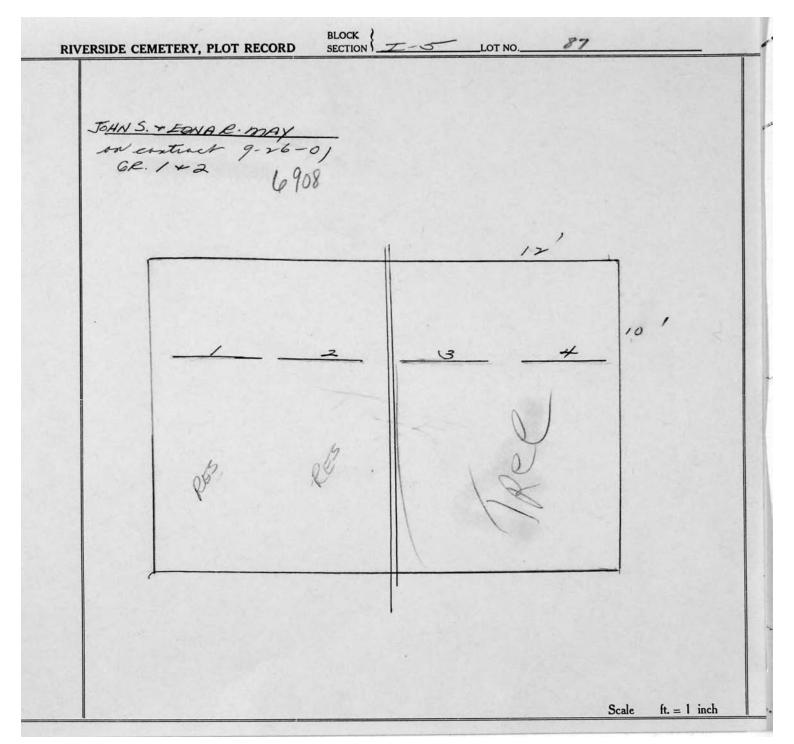
BRUCE J. GELDOF FAMILY COUNSELOR



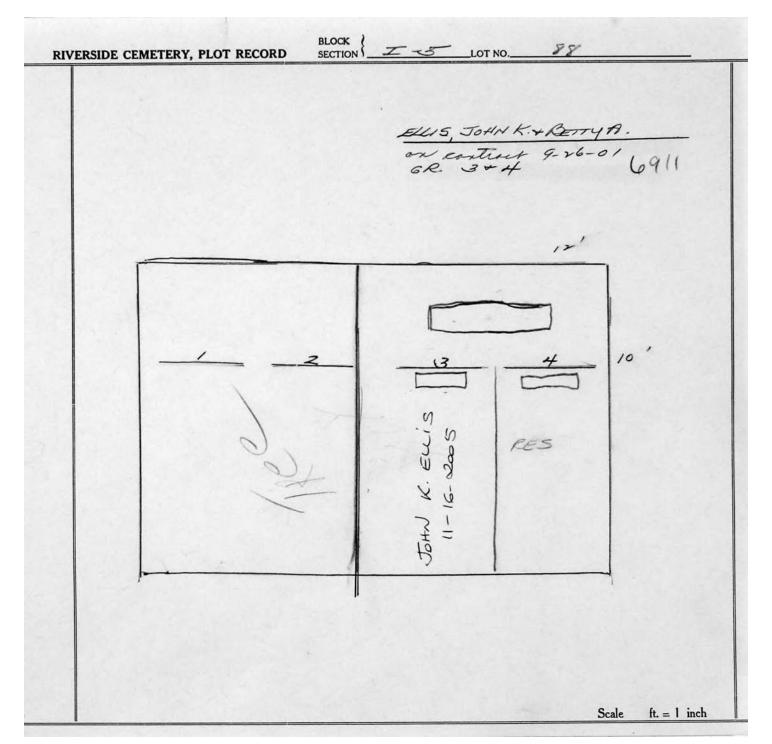
© 2013 Riverside Cemetery Published with permission.







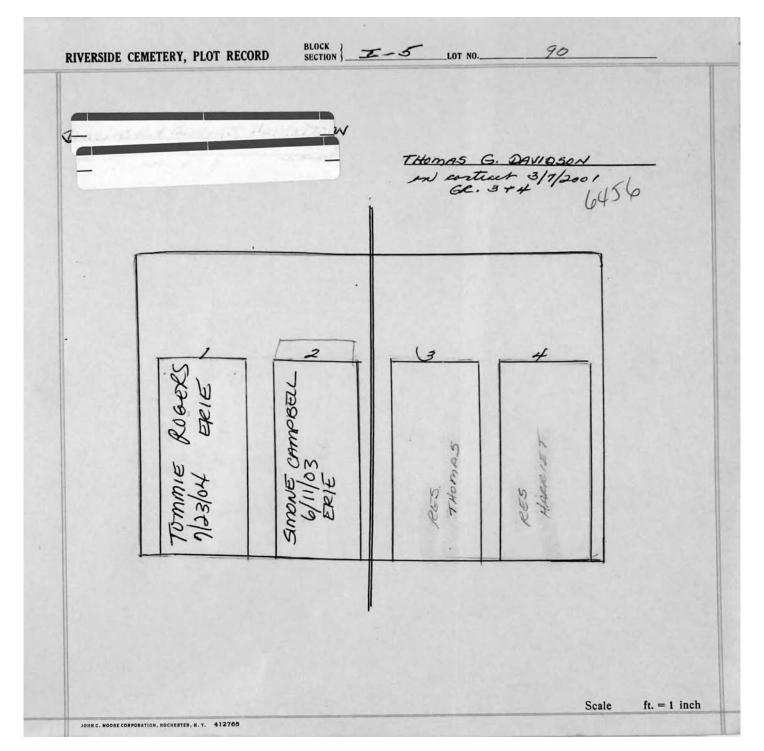
© 2013 Riverside Cemetery Published with permission.



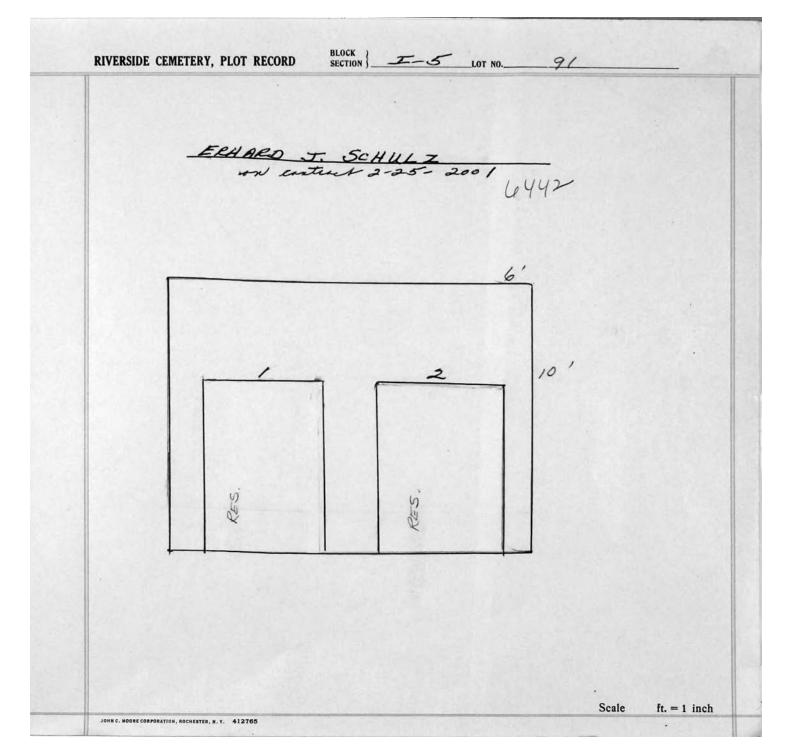
© 2013 Riverside Cemetery Published with permission.

| CR. 1+2<br>on continer 3/13        | 1/2001<br>1/48  | STEAN -                              | # JAMES 7<br>3+4<br>tient 4- | TAPPANT |
|------------------------------------|-----------------|--------------------------------------|------------------------------|---------|
| 6'                                 | 0 1 48          |                                      | 12'                          | 7       |
| ANTHONY MADDALESD 6.8-8-2012 ASKES | RESHONY ALENO N | JAMES W. TARRANT 5-6-2011 S-5-Triune | JEAN H. THRRANT 9-26-2005 A  | 101     |
|                                    |                 |                                      |                              |         |

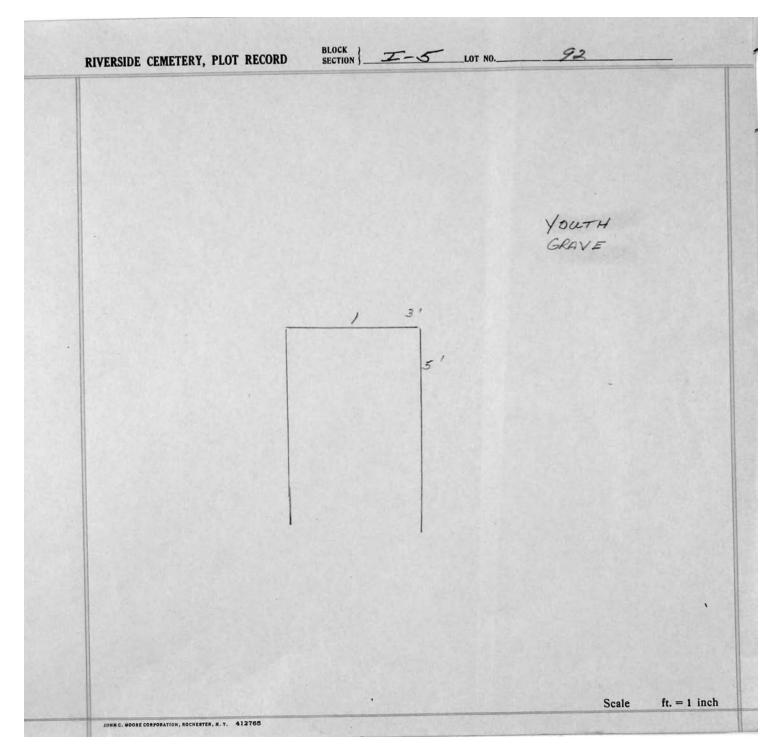
© 2013 Riverside Cemetery Published with permission.



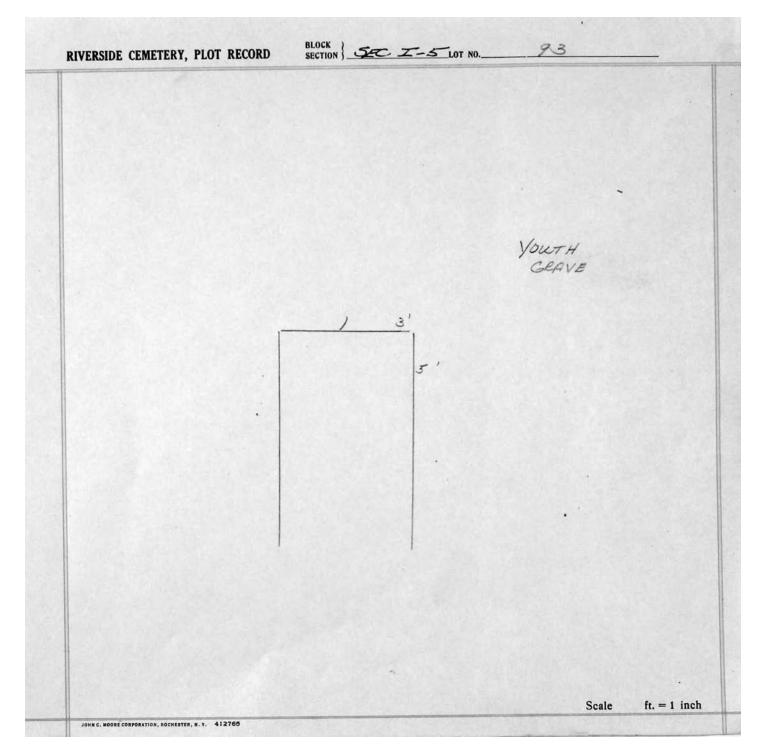
© 2013 Riverside Cemetery Published with permission.



© 2013 Riverside Cemetery Published with permission.



© 2013 Riverside Cemetery Published with permission.

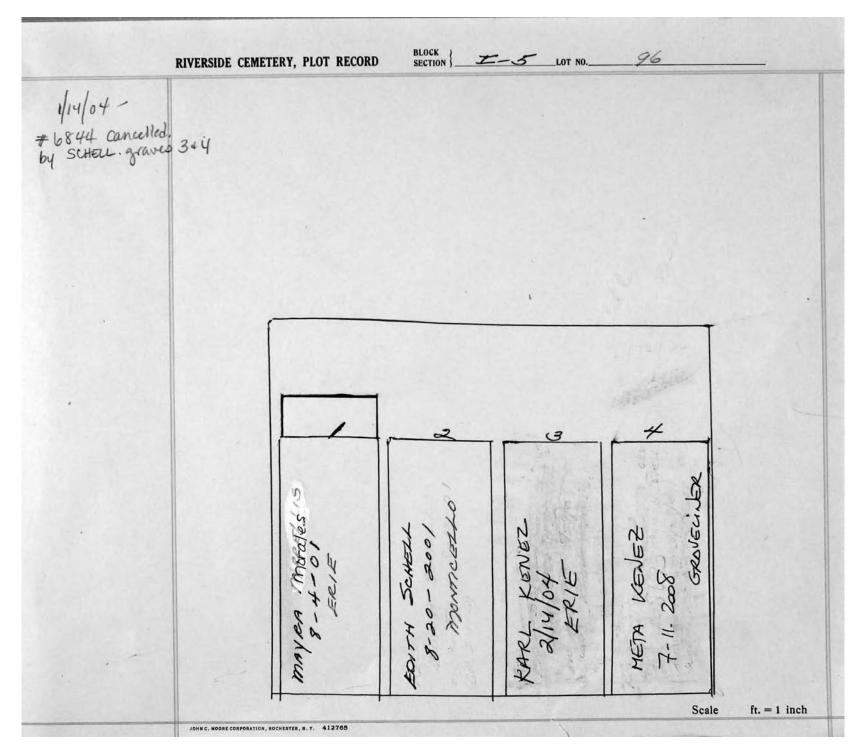


| Acre | DI WIADA | EY       |     |    |
|------|----------|----------|-----|----|
| mo   | RLY WADA | 13/01 15 | 734 |    |
|      |          | 473      | 8   |    |
|      |          |          | 12' |    |
| ī    |          |          | 12  |    |
|      |          |          |     |    |
|      |          | <u> </u> | +   | 10 |
|      |          |          |     |    |
|      |          |          |     |    |
|      |          |          |     |    |
|      |          |          |     |    |
|      |          |          |     |    |
|      |          |          |     |    |
|      |          |          |     |    |
|      |          |          |     |    |
|      |          |          |     |    |

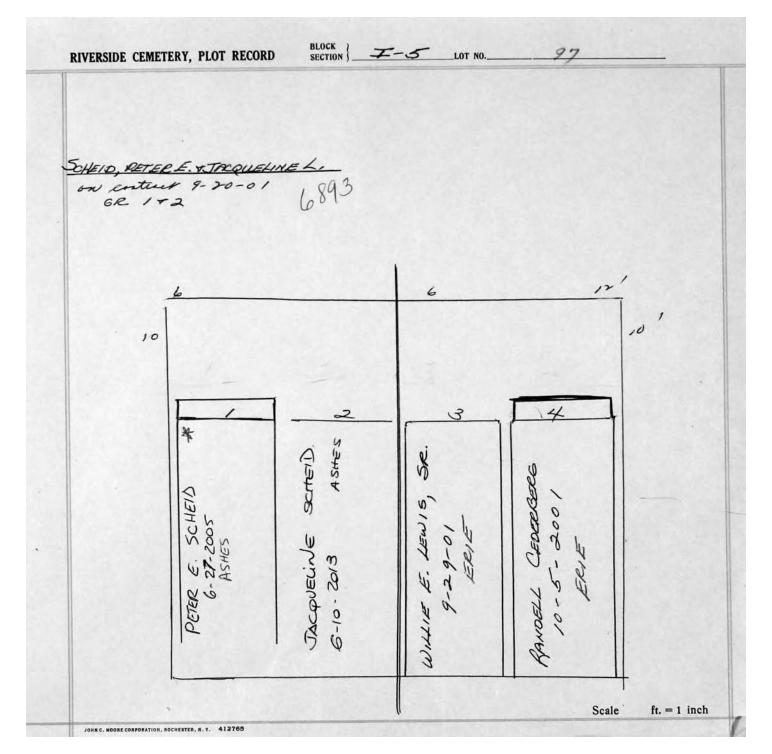
© 2013 Riverside Cemetery Published with permission.

| BEVELLS | 1 STANCIE  | _          |                   |  |
|---------|------------|------------|-------------------|--|
| gr. # 1 | 1 STANCIE. | ,9         |                   |  |
| 1       |            |            |                   |  |
|         |            |            |                   |  |
|         | 1 2        | _ <u>3</u> | 4                 |  |
|         |            | A VAULA    | Kwa<br>00/<br>00/ |  |
|         |            | X. R.C.    | 5 C. K            |  |
|         |            | 4 6 6      | 11100             |  |
|         |            |            | 1111              |  |

© 2013 Riverside Cemetery Published with permission.

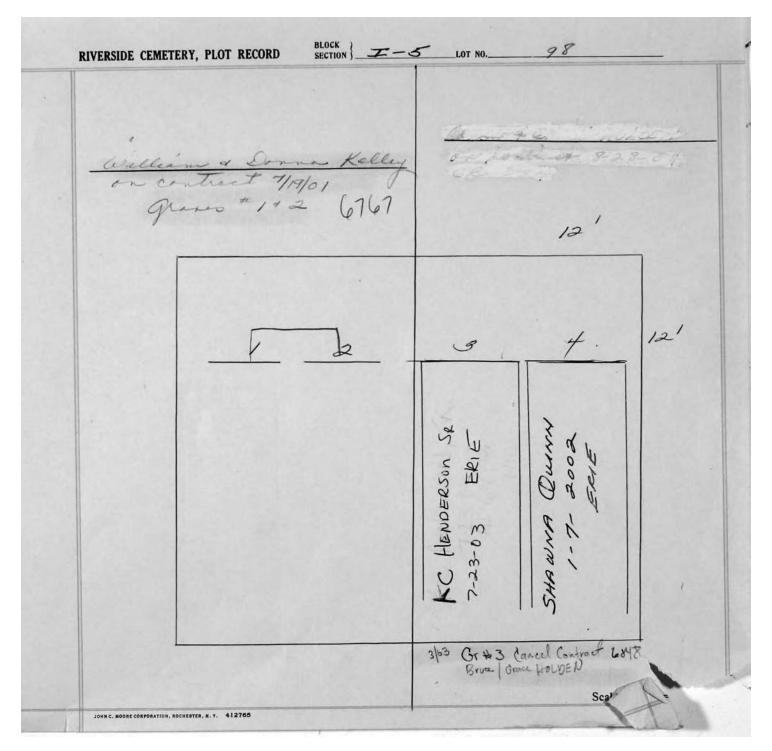


© 2013 Riverside Cemetery Published with permission.

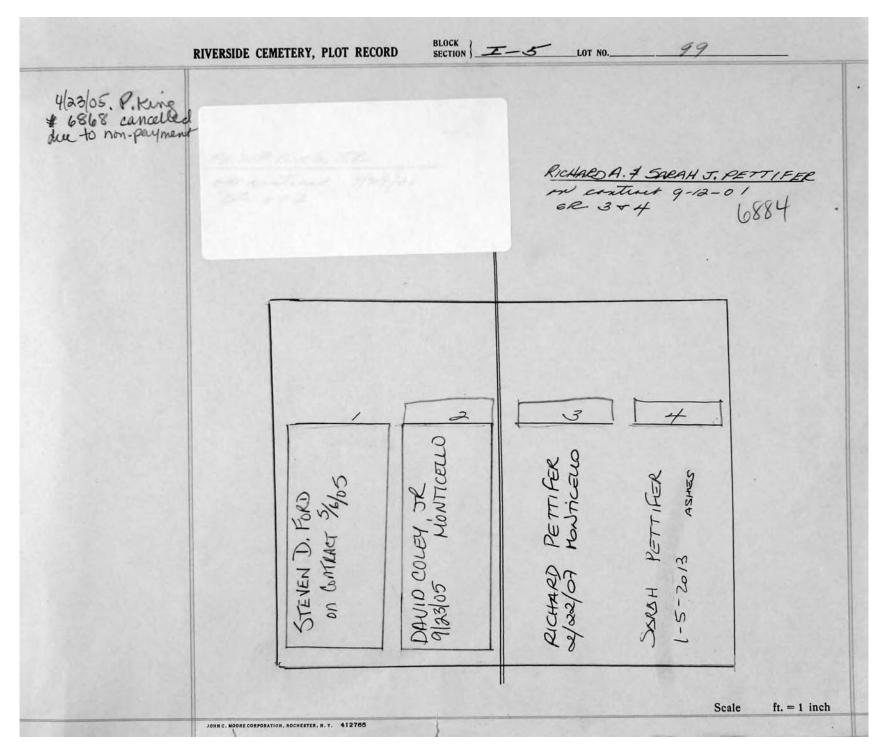


© 2013 Riverside Cemetery Published with permission.

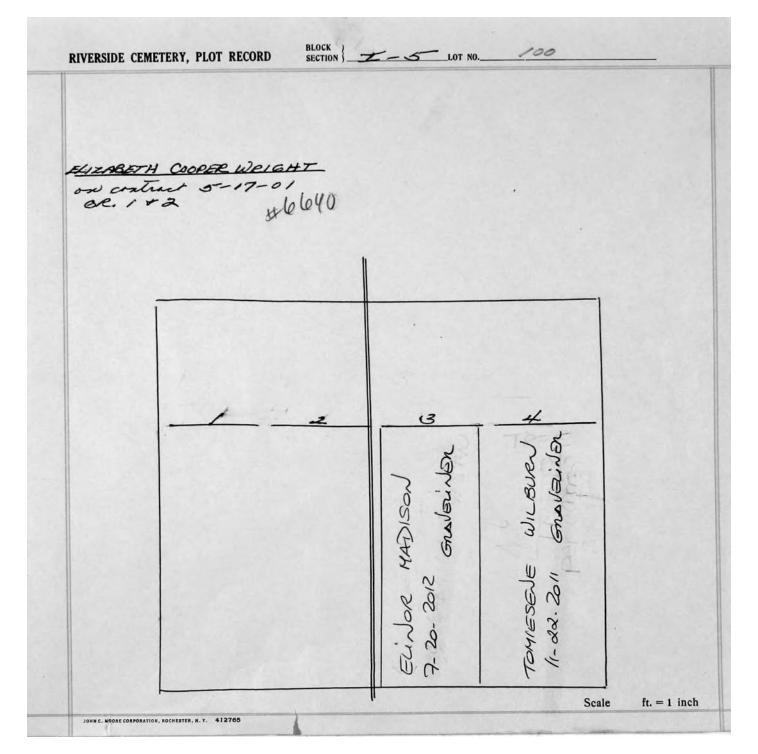
Section I-5, Lots 1-118 and single graves



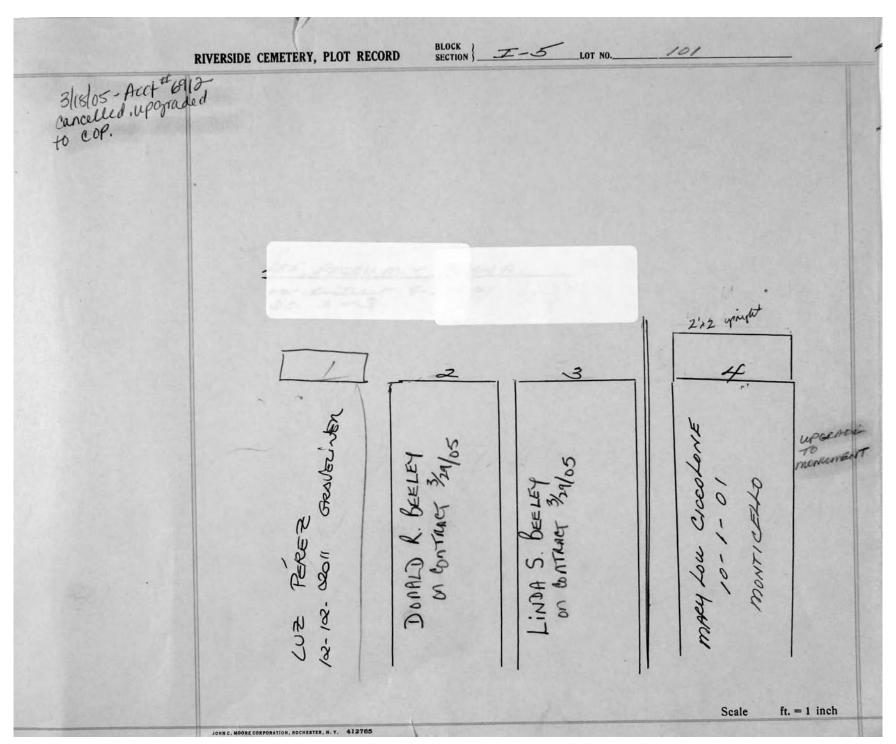
© 2013 Riverside Cemetery Published with permission.



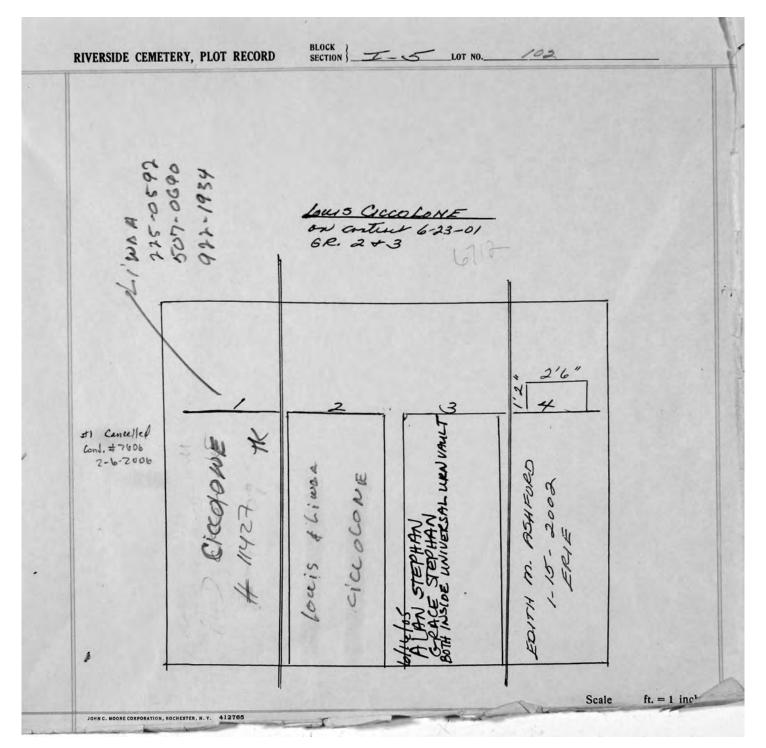
© 2013 Riverside Cemetery Published with permission.



© 2013 Riverside Cemetery Published with permission.



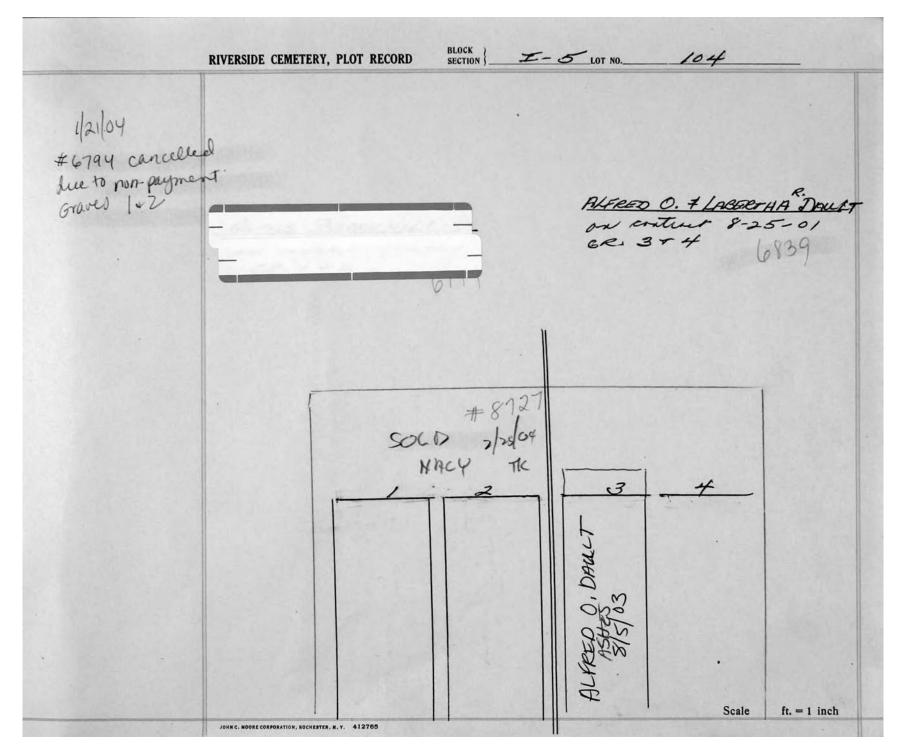
© 2013 Riverside Cemetery Published with permission.



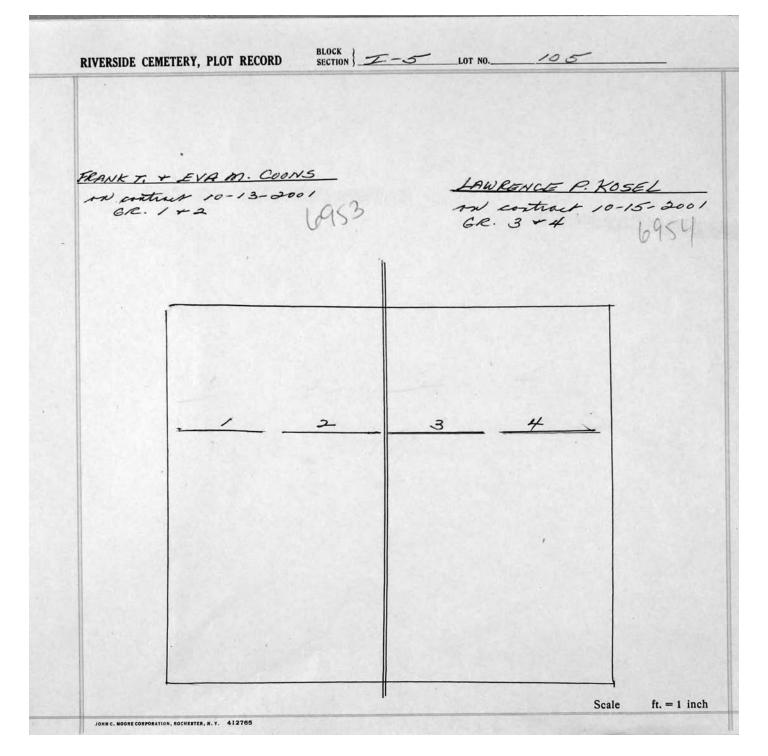
© 2013 Riverside Cemetery Published with permission.

| SON,  |                |              | Judy  | \$ ANDRES contract 1 1 1 3+4 | HERNANDE | Z |
|-------|----------------|--------------|-------|------------------------------|----------|---|
| EOWAL | OMELYAND       | V5KY<br>2001 | or ,  | contract 7                   | 31-01    |   |
|       | 6R. 1+2        | 10193        | 6R    | 3+4                          | at 679   | 5 |
|       |                |              |       |                              |          |   |
|       | 6              |              |       | 12                           |          |   |
| /     | o pc           |              |       |                              | 610      |   |
|       |                |              |       |                              |          |   |
|       |                |              |       | 1                            | 10       |   |
|       |                |              | 3     | W. T.                        |          |   |
|       | \ \ \ \ \      |              | K K   | John                         |          |   |
|       | 12             |              | 3 1 7 | 1/8/1                        |          |   |
|       | 300/17<br>300/ |              | 8 - 8 | 1 3                          |          |   |
|       | 618            |              | £ 4 % | 2 thr                        |          |   |
|       | 1 1 1          |              | 318   | 20,                          |          |   |
|       | ICH A          |              | NON   | and                          |          |   |
|       | 8              |              | 16    | D                            |          |   |

© 2013 Riverside Cemetery Published with permission.



© 2013 Riverside Cemetery Published with permission.

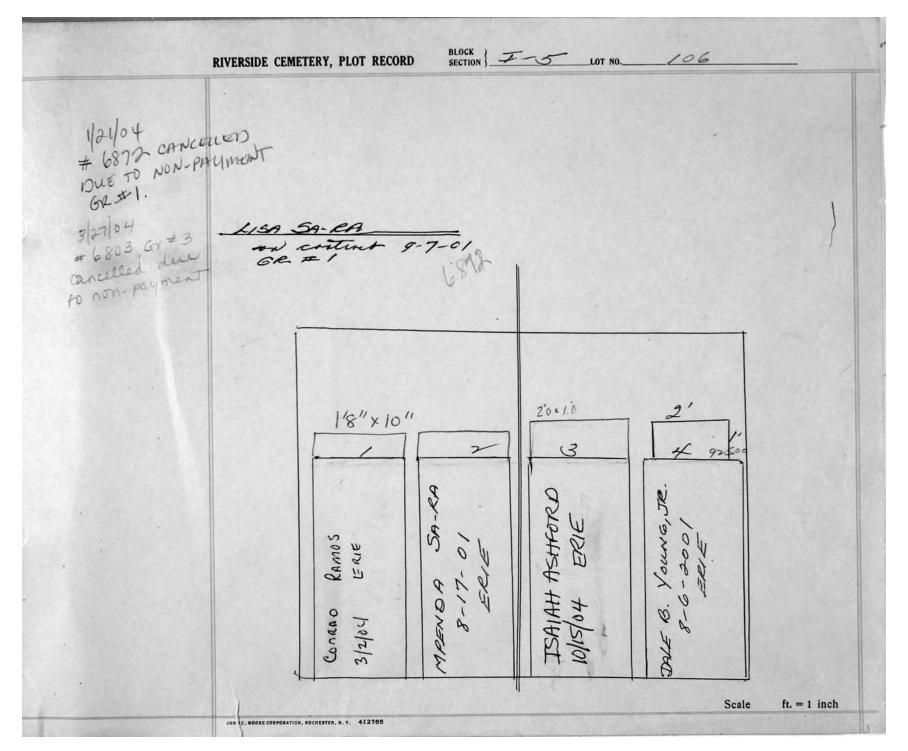


© 2013 Riverside Cemetery Published with permission.

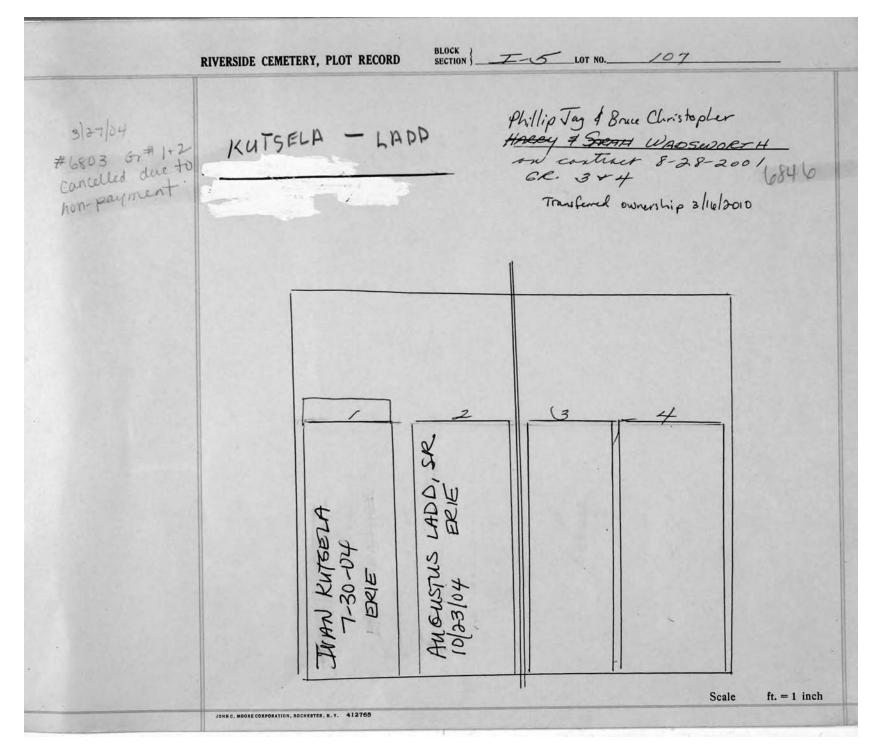
Section I Row Indicators

| Lot           | Name                  | Memorial           |                      |                               |                 |
|---------------|-----------------------|--------------------|----------------------|-------------------------------|-----------------|
| I-4 #1031     | Lawler, Jordan        | Slant              |                      |                               |                 |
| 1-4 #937      | Hanna, Doris          | Grass marker       |                      |                               |                 |
| 1-4 #847      | Sharp, Charles        | Monument           |                      |                               |                 |
| 1-4 #748      | Hargrove, Jimmie      | Monument           |                      |                               |                 |
| 1-4 #649      | Barkley               | Monument           | Temple Beth David    |                               | Temple Emmanuel |
| 1-4 #547      | Williams, Craig       | Grass marker       |                      |                               |                 |
| 1-4 #446      | Collier, Jessie       | Slant              |                      |                               |                 |
| I-4 #350      | Aguilar, Esperanza    | Grass marker       |                      |                               |                 |
| 1-4 #248      | Wilson, Jerome        | Grass marker       |                      |                               |                 |
| I-4 #147      | Beregovsky, Elena     | Monument           |                      |                               |                 |
| I-2 Sgl. #588 | Elkins, Edward J.     | Grass marker       | Memorial             | Name                          | Lot             |
| I-2 Sgl. #485 | Burse, Ida May        | Grass marker       | Slant                | Brown, Kenyatta               | I-5 Single #340 |
| I-2 Sgl. #383 | Best, Ethel           | Grass marker       | Bronze marker        | Koehler, Raymond              | I-5 Lot 110     |
| I-2 Sgl. #283 | Jackson, Willie       | Grass marker       | Monument             | Rice, Sylvia                  | I-5 Lot 95      |
| I-2 Sgl. #178 | Knapp, Sally M.       | Grass marker       | Grass marker         | Brownyard, Marilyn            | I-5 Lot 76      |
| I-2 Lot 102   | Kucharski, Thaddeus   | Monument           | Bronze marker        | Meminger                      | I-5 Lot 59      |
| I-2 Lot 76    | Campbell, Charles     | Grass marker       | Monument             | Alexander, Essence (Douglass) | I-5 Lot 38      |
| I-2 Lot 50    | Kleisley/Bloom        | Monument           | Grass marker         | Evans, Louise                 | I-5 Lot 19 #1   |
| I-2 Lot 25    | Caraballo, Gail       | Grass marker       | Monument             | Hewitt, Stephen               | I-5 Lot 1       |
| 481           | Durkin                | Grass marker       | Monument             | Noble-Collins                 | 457             |
| 420           | Kubillun              | Monument           | Bronze marker        | Heard, Oscar                  | 451             |
| 419-417       | (Trees) Gay           | Monument           | Monument             | Jones, Geneva                 | 388             |
| 355-356       | (Trees) Moore         |                    | Monument             | (Tree) Staples                | 387-386         |
| 354           | Dusi Saldi            | Monument           | Slant                | Goulet                        | 323             |
| 291           | Joslyn                | Monument           | Grass markers        | Young                         | 322             |
| 290           | Jenkins               | Monument           | Monument             | Curtis                        | 261             |
| 231           | Reed                  | Grass marker       | Monument             | Dixon                         | 260             |
| 230           | Carey                 | Monument           | Monument             | Breslawski                    | 203             |
| 174           | Vandenbush, Sharon Z. | Monument           | Monument             | Bushnell                      | 202             |
| 173           | Ciscoe, Milton        | Monument           | Bronze marker        | O'Brien, Alice S.             | 145             |
| 115           | Constantin, Rene      | Bronze marker      | Grass marker         | Thornton, Ethel Jane          | 144             |
| 114-113       | (Tree) Lopez          | Monument           | Monument             | Wynn                          | 86              |
| 55            | Bruce, Donald         | Monument           | Monument             | Davis                         | 85              |
| 54            | Joiner, Patricia      | Grass marker       | Monument             | Reynolds, Michael             | 28              |
| I-3 #100      | Harold Wharity        | (Section I-3 conta | ins 2 rows of graves | Robert Jones                  | I-3 #199        |
| 1-3 #200      | Najee Sami            | with flat g        | rass markers)        | Ralph Levi                    | 1-3 #299        |

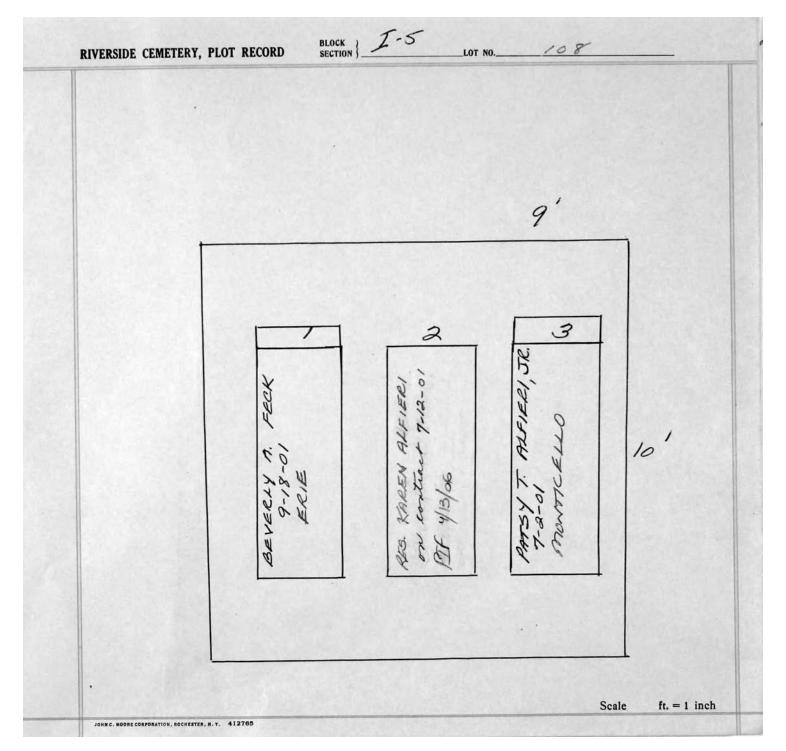
North ←



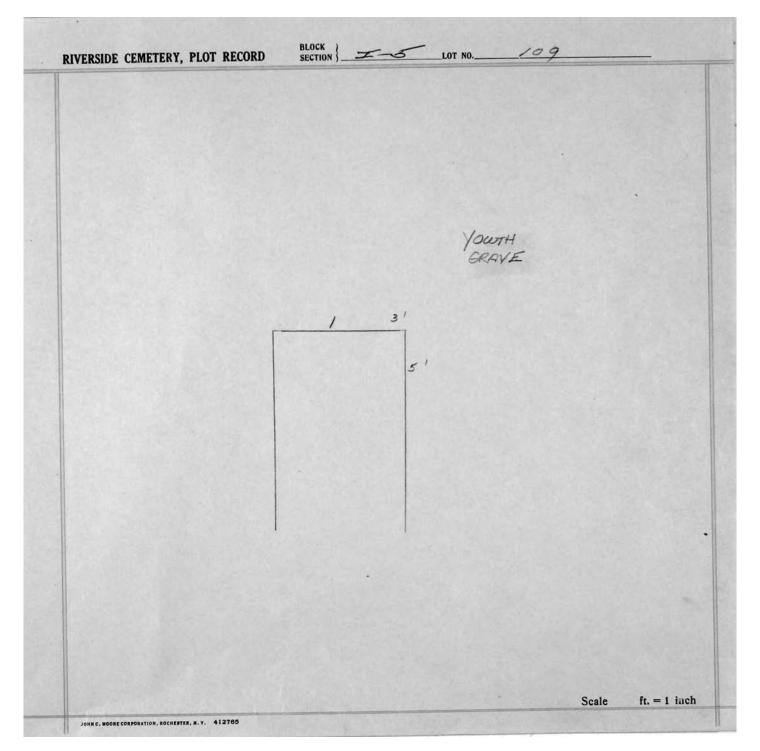
© 2013 Riverside Cemetery Published with permission.

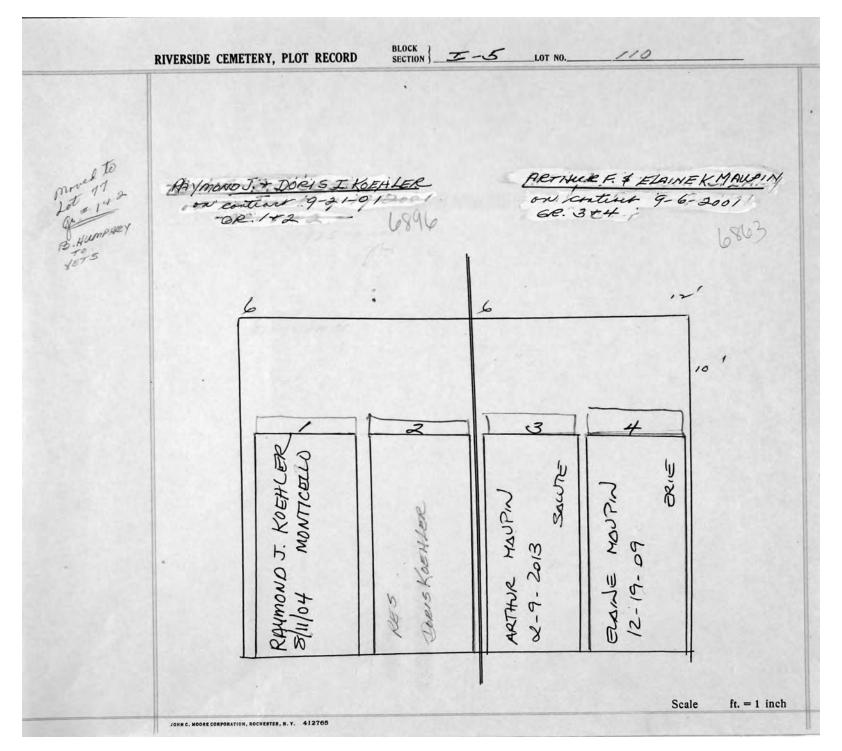


© 2013 Riverside Cemetery Published with permission.



© 2013 Riverside Cemetery Published with permission.





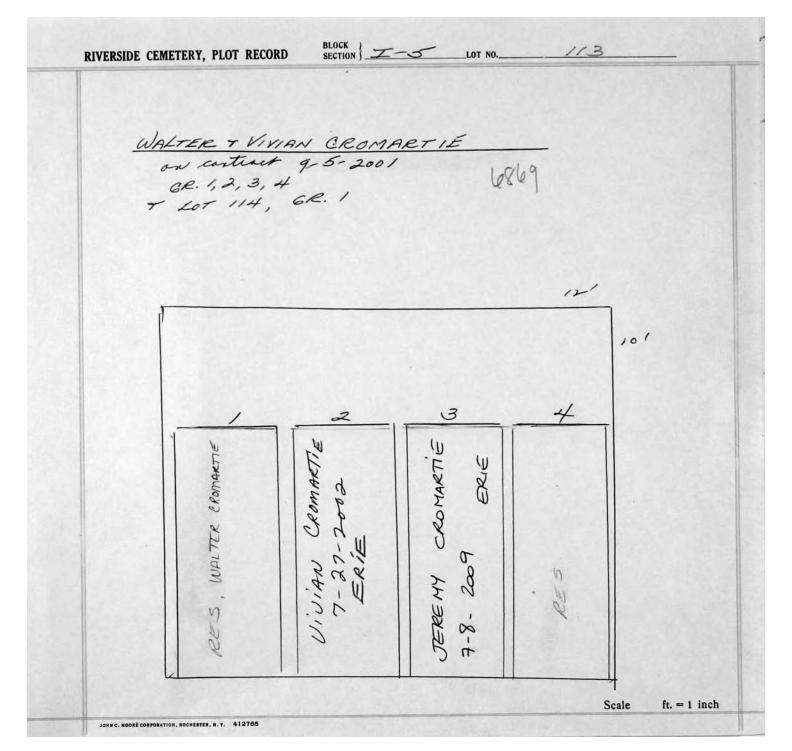
© 2013 Riverside Cemetery Published with permission.

| TERY, PLOT RECORD |             |       |         |  |
|-------------------|-------------|-------|---------|--|
|                   |             |       |         |  |
|                   |             |       |         |  |
|                   |             |       |         |  |
|                   |             |       |         |  |
|                   |             |       |         |  |
|                   |             |       |         |  |
|                   |             |       |         |  |
|                   |             |       |         |  |
| 1                 |             |       |         |  |
|                   |             |       |         |  |
|                   |             |       |         |  |
|                   | 1           |       |         |  |
| 675.00 /          | 2           |       | 4 92500 |  |
| EN 0%             |             | 100   |         |  |
| ine ine           | 3           | 16/15 | K3 10   |  |
| \$ 100 m          | 0 000       | 301   | 13203   |  |
| 2003              | 100         | 2 4 3 | 1000    |  |
| 8 8 98 3          | 1 1 41 1    | 973   | 6.5.0   |  |
| 187, 23           | 8-25<br>128 | 8 30  | 8 , 3   |  |
| 19.00 3 4         | 17.00       | 6338  | 10 14   |  |
| 168 4             | 10          | 521   | 8       |  |
|                   | 11.17       | 1     | 1 (3    |  |
|                   |             |       |         |  |

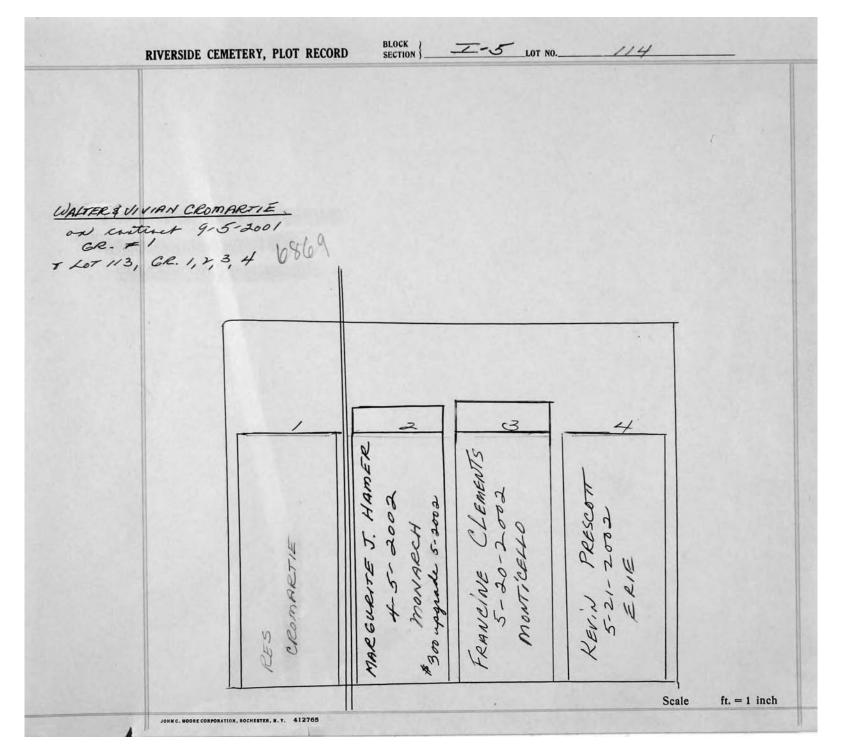
© 2013 Riverside Cemetery Published with permission.

| on co | RENA CIGNARY<br>stract 8-28-3<br>1+2           | (E<br>00)<br>841 | VLADIM. on cont GR. 3 | 1R KOROL<br>Truck 8-31. | 685) |
|-------|--|------------------|-----------------------|-------------------------|------|
|       | \  | 2                | _ 3                   | 4                       |      |
|       | Prenders Clondaraes<br>4-24. 2013<br>Gradeiner |                  | ADIMIR KOROL          |                         |      |
|       | 2.5  | ~                | UAD!                  | 3                       | -    |

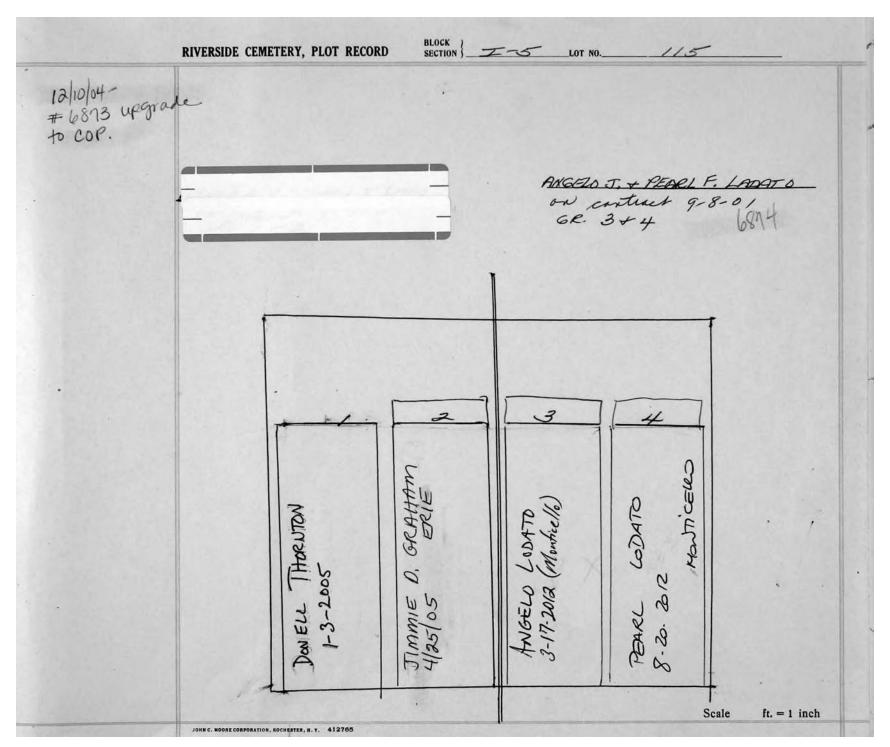
© 2013 Riverside Cemetery Published with permission.



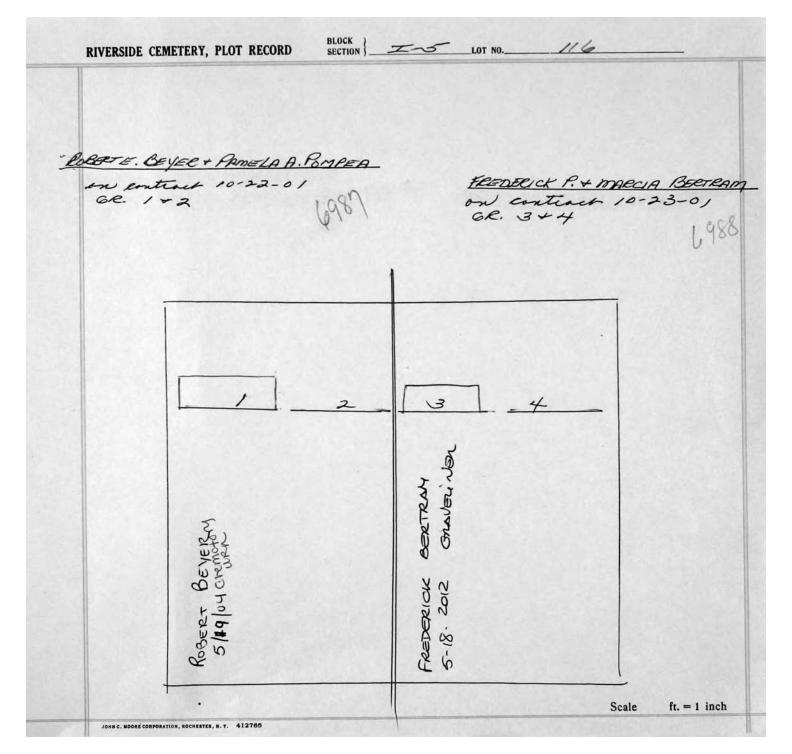
© 2013 Riverside Cemetery Published with permission.



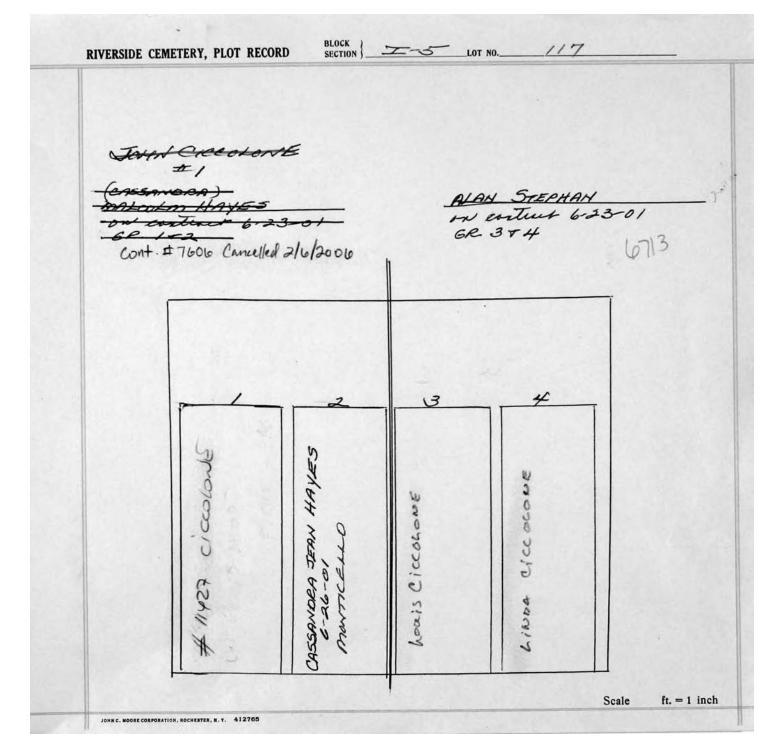
© 2013 Riverside Cemetery Published with permission.



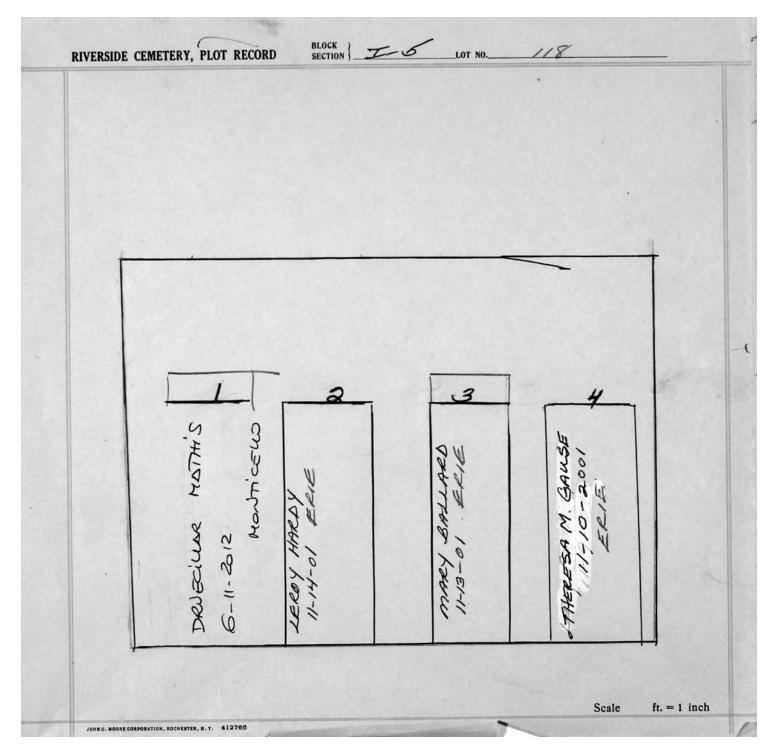
© 2013 Riverside Cemetery Published with permission.



© 2013 Riverside Cemetery Published with permission.



© 2013 Riverside Cemetery Published with permission.



© 2013 Riverside Cemetery Published with permission.

| 29 IXM     | ie Bradley 11-5-200                     | PAULA M. BRONSON.   |
|------------|---|---|
|            | Ree                                     | 336 X LELA WOODEN G-27-2008   |
| - 323 1    | Ree                                     | 337 X ETHEL B. CLARK  |
| # 11 R     | 831 soca 16975                          | 12-21-2007  |
| ASHES ROBE | DRT SENDETT 1-2                         | 4-08 X LEE HUNTER GRAVELINEX  |
| 325X MARC  | ia Khabursky                            | MG 339 KENNETH JOHNSON JEWATTA BROWN                                  |
| 326 X 7/9  | 107 GANELINER                           | 40/ 2-10-09 GRAJEUNER   |
| 327 KHA    | BURSKY FAMILY - PIF<br>ONTERECT # 11143 | - 3411 ON CONTRACT 10-5-06  |
| 328 DE     | BRA HORN PIF                            | Gwenoolyn Campbell 242/8/3/2007 Gravelinea                            |
| 229 De     | EBRA HORN PIF                           | 243 TREE  |
| BAR        | BARA E. HARDER 12/1                     | 108   |
| 40         | RETTA ROSS                              | 1000  |
| 331 /-     | 77-2008 GANELI                          | DAISY CAMPBELL  |
| ·332× I    | ENLIS SHORT 4-                          | 21.07.346X11/2/06 MONARCH<br>AGNES KLOSS                              |
| 333 7      | 15HES, of YOUTH                         | 3HTX1-12-07 GRAVEUNER.  |
| 334 XH     | ARRY SUTTON 5/                          | 2/07 348 ON CONTRACT # 3-28-06  |
| , €        | RIE '                                   | 2/5/05  |
|            |   | 2/5/05 Acct # 7103 Cancelled due to . Non-payment. Scale ft. = 1 inch |
|            |   | Non-payment.  Scale ft. = 1 inch                                      |

|  | RIVERSIDE CEMETERY, PLOT RECORD  BLOCK SECTION \  |
|--|---|
| 215/05<br>= 1103 Gra 349<br>cancelled dine<br>to non-payment | REVERSIDE CEMETER, FLOT RECORD  25 (X DONNELL BRUMFIELD 3-7-09 CHEST  350 POVENT Jr. Berman on contact 357 X ARIENE M. PAGE 10/24/07 GRANEWER  351 SUSAN BRUMAN CONTACT 358 CHARENCE JOHN J. LEMATINE DIRECTOR  351 SUSAN BRUMAN CONTACT 358 CHARENCE JOHN J. LEMATINE DIRECTOR  351 SUSAN BRUMAN CONTACT 358 ON CONTACT 19/07 By CLEMATINE DIRECTOR  X352 KENNETH WYATT 7/22/06 359 ON CONTACT 19/07 By CLEMATINE DIRECTOR  X-353 1-19-2008 GRANEWINDR 360 ON CONTRACT 25/06  X-354 EMMA K. COOKSEY 9/1/26361 2/9/06 EKIE  355 PANCINE SCOTT G-22-07 |
|  |   |
|  | Scale ft. = 1 inch  |